Attachment B



ATTACHMENT B DRAFT RESOLUTION

Before the Board of Supervisors in and for the County of Monterey, State of California

In the matter of the application of:

HUFF (PLN210231)

RESOLUTION NO. -

Resolution by the Monterey County Board of Supervisors to:

- 1) Deny an appeal filed by Fred and Gail Krupica challenging the Zoning Administrator's approval of a Coastal Administrative Permit and Design Approval for a single-family dwelling and attached garage (Resolution No. 22-013 dated April 14, 2022);
- 2) Find that the project is consistent with the certified Final Environmental Impact Report for the Del Monte Forest Local Coastal Program Amendment and the Pebble Beach Company (PBC) Concept Plan, and that California Environmental Quality Act Guidelines section 15162 does not require additional, project-level environmental review; and
- 3) Approve a Coastal Administrative Permit and Design Approval for a construction of a 3,951 square foot single family dwelling and 677 square foot attached garage. The project includes associated grading of 300 cubic yards of cut & fill; and removal of 49 protected trees.

[PLN210231, Huff, 1125 Spyglass Woods Drive, Pebble Beach, Del Monte Forest Land Use Plan (APN: 008-023-004-000)]

The Huff application (PLN210231) came on for a public hearing before the Monterey County Board of Supervisors on July 12, 2022. Having considered all the written and documentary evidence, the administrative record, the staff report, oral testimony, and other evidence presented, the Board of Supervisors finds and decides as follows:

FINDINGS

1. FINDING: PROCESS – The County has processed the Coastal Administrative

Permit and Design Approval application (HCD-Planning File No. PLN210231/Huff) ("project") in compliance with all applicable

procedural requirements.

EVIDENCE: a) On April 25, 2022, pursuant to Monterey County Code (MCC) Section 20.76, Daryl and Rhonda Huff, TRS (Applicant) applied for a Coastal Administrative Permit and Design Approval to allow the construction of a 3,951 square foot single family dwelling and 677 square foot attached garage located at 1125 Spyglass Woods Drive, Pebble Beach (APN: 008-023-004-000), Del Monte Forest Land Use

Plan, Coastal Zone.

- b) The project was deemed complete on December 12, 2021.
- c) The project was referred to the Del Monte Forest Land Use Advisory Committee (LUAC) for review on January 11, 2022. The LUAC, at a duly-noticed public meeting at which all persons had the opportunity to be heard, reviewed the project on January 11, 2022 and recommended approval with direction to the applicant to revise the design to address the neighbors' concerns regarding the driveway location. Minor changes to the driveway have been made following the LUAC meeting however, those changes did not address the neighbors' concerns.
- d) The Monterey County Zoning Administrator held a duly-noticed public hearing on the Huff application on April 14, 2022. Notices for public hearing were published in the Monterey County Weekly on March 31, 2022. Three notices were posted at and near the project site on April 4, 2022. Notices were mailed to property owners and tenants with 300 feet of the property and to interested parties on March 29, 2022.
- e) On April 14, 2021, at a duly-noticed public hearing at which all persons had the opportunity to be heard, the Zoning Administrator approved a Coastal Administrative Permit and Design Approval to allow the proposed development (Monterey County Zoning Administrator Resolution No. 22-013).
- f) Pursuant to MCC sections 20.86.030.C and E, an appeal may be filed with the Clerk of the Board of Supervisors within 10 days after written notice of the decision of the Appropriate Authority (i.e., Monterey County Zoning Administrator Resolution No. 22-013) has been mailed to the Applicant, and no appeal shall be accepted until the notice of decision has been given (i.e., mailed). The County mailed the written notice of the decision on April 14, 2022, and said appeals were filed with the Clerk of the Board of Supervisors on April 25, 2022, within the 10-day timeframe prescribed by MCC section 20.86.030.C. The appeal hearing is de novo. A complete copy of the appeal, including the additional contentions, is on file with the Clerk of the Board, and is attached to the July 12, 2022, staff report to the Board of Supervisors as Attachment E.
- g) This appeal was timely brought to a duly-noticed public hearing before the Monterey County Board of Supervisors on July 12, 2022. Notice of the Board of Supervisors hearing was published on June 30, 2022 in the Monterey County Weekly; notices were mailed on June 24, 2022, to all property owners and occupants within 300 feet of the project site, and to persons who requested notice; and at least 3 notices were posted at and near the project site on or before July 2, 2022.

h) The application, plans, and supporting materials submitted by the Applicant to Monterey County HCD-Planning for the proposed development found in HCD-Planning File No. PLN210231.

2. FINDING:

CONSISTENCY/ SITE SUITABILITY – The Project, as conditioned, is consistent with the applicable plans and policies which designate this area as appropriate for development and the site is suitable for the proposed use.

EVIDENCE: a)

- <u>Project Description</u>. On October 22, 2021, an application was submitted for the construction of a 3,951 square foot, one story single-family dwelling with a 677 square foot attached garage on a vacant parcel located at 1125 Spyglass Woods Drive, Pebble Beach. The project site is identified as Lot 4 of the Spyglass 3 Subdivision, which is in a densely forested rural area of the coastal portion of Del Monte Forest. Forty-eight trees are proposed for removal, all of which have been assessed as part of the Pebble Beach build-out project.
- b) <u>Consistency Review</u>. During review of this application, staff evaluated the project for consistency with the text, policies, and regulations in:
 - 1982 Monterey County General Plan;
 - Del Monte Forest Land Use Plan (DMF LUP);
 - Monterey County Coastal Implementation Plan, Part 5, for Del Monte Forest (CIP); and
 - Monterey County Zoning Ordinance (Title 20).

Communications were received during review of the project indicating inconsistencies with the text, policies, and regulations in these documents. Comments were fully analyzed and addressed where appropriate.

- Allowed Use. The property is located at 1125 Spyglass Woods Drive, Pebble Beach (Assessor's Parcel Number 008-023-004-000), DMF LUP, Coastal Zone. The property is zoned Medium Density Residential with Building Site 6 and Design Control overlays in the Coastal Zone (MDR/B-6-D (CZ)), part of the Area J of Del Monte Forest build out project. Residential uses and accessory structures are all allowed uses within the MDR zoning district (Title 20, Sections 20.12.040 A & H) subject to a Coastal Administrative Permit. The proposed project involves construction of a one-story single-family dwelling with an attached garage and is therefore an allowed use with a Coastal Administrative Permit.
- d) <u>Lot Legality</u>. The subject parcel, Assessor's Parcel Number (APN) 008-023-004-000, is identified as Lot 4 on the Final Map, Del Monte Forest Spyglass 3 Subdivision, Tract 1534 (Volume 24, Cities & Towns, Page 56. Therefore, County recognizes the subject property as a legal lot of record.
- be <u>Design</u>. Pursuant to MCC Chapter 20.44, the project site and surrounding area are designated with a Design Control Zoning District ("D" zoning overlay), which regulates the location, size, configuration, materials, and colors of structures and fences to assure the protection of the public viewshed and neighborhood character.

Proposed colors and materials are consistent with the surrounding area and neighborhood character. The project has been designed to retain the forested character surrounding the home consistent with other homes in the Del Monte Forest. The proposed structures are not visible from any public viewing area. Colors and materials of the primary dwelling will be tan & beige siding with asphalt shingle roofing, stone veneer, stucco walls with aluminum clad wood dark bronze windows. The proposed dwelling design is consistent with other homes built in the area including being of a similar size, mass, and aesthetic treatment. Additionally, the design was reviewed and approved by the Pebble Beach Architectural Review Board on October 14, 2021.

- f) <u>Visual Resources</u>. The project, as proposed, is consistent with the DMF LUP policies regarding Scenic and Visual Resources. As depicted on DMF LUP Figure 3, Visual Resources, the project site is not visible within the public viewshed or from 17-Mile Drive due to location, existing topography, and tree screening.
- Review of Development Standards. As proposed, the project meets all required development standards for the MDR zoning district identified in MCC Section 20.12.060 and the required setbacks for main structures as identified on the recorded Final Map (front setback of 20 feet, and 10 feet for the side and rear setbacks). The proposed single-family dwelling would have a front setback of 21 feet 4 inches, a rear setback of 90 feet 8 inches, and side setbacks of 10 feet 1 inch and 15 feet 11 inches. The maximum allowed height in the Del Monte Forest (Coastal Zone) MDR district is 27 feet, and the height of the proposed residence will be approximately 21 feet 6 inches from average natural grade. The allowed site coverage maximum and floor area ratio (FAR) maximum are 25 percent. The property is 26,210 square feet, which would allow site coverage of 9,174 square feet and floor area of 6,553 square feet. As proposed, the project would result in coverage of 5,351 square feet (20.4 percent) and floor area of 4,628 square feet (17.7 percent).
- h) Advisory Committee. The project was referred to the Del Monte Forest Land Use Advisory Committee (LUAC) for review on November 12, 2021. The LUAC unanimously recommended approval (6-0) with a recommendation to have the Applicant shift the building to address the neighbors' concerns. A small shift in the building and driveway design were made as reflected in the attached plans dated January 11, 2022. This revision has not resolved the neighbors' concerns.
- i) <u>Impervious Surface</u>.
 - The project is located within Seal Rock Watershed, a designated watershed shown on the DMF LUP Figure 2b. Within this watershed, impervious surface coverage is limited to 9,000 square feet (Policy 77 of the DMF LUP). As proposed, the project would result in of 6,638 square feet of impervious area, which is below the maximum allowed under Policy 77.
- j) <u>Driveway.</u> DMF LUP Policy 1 and CIP Section 20.147.090.A.2 (Land Use and Development) require new residential driveways to minimize surface length and width and provide simple and direct

- access. Based on topography, fire access requirements, and minimization of tree removal on the parcel, the proposed driveway and parking area meet these requirements. As configured, the development provides simple and direct access to the property and minimizes impacts to trees and other vegetation on the project site. Locating the proposed garage at the house's entrance would require redesigning the project. The Applicant is not willing to redesign as this would result in additional time, cost, and potentially impact a greater number of trees on the property. In addition, a redesign would produce a less desirable arrival to the home/property.
- Tree Removal. The approved Pebble Beach Company Concept Plan k) (HCD-Planning File No. PLN100138; Board Resolution Nos. 12-148 and 12-149) created the half acre property on which the Huffs propose to build a home (Lot 4 in Area J). The approval of the Concept Plan included a Coastal Development Permit to allow tree removal (244 Pine Trees and 136 Oak trees). The tree removal proposed as part of the Concept Plan was also analyzed in the Final EIR (SCH#2011041028) and mitigated by off-site tree preservation areas. The Final EIR analysis presumed a development impact area on each residential lot of up to 15,000 square feet. Additionally, the DMF Coastal Implementation Plan (CIP), section 20.147.050.C.4 (Forest Resources), requires proposed development projects to be sited and designed to minimize the removal of trees. As proposed, the Applicant has designed the proposed development within the most open areas of the site and the removal of 49 trees conforms with both the certified Final EIR and the previously approved PBC Concept Plan. Therefore a subsequent Coastal Development Permit to allow tree removal is not required.
- l) Cultural Resources. The project site is in an area identified in County records as having a high archaeological sensitivity. An archaeological report was prepared for Area J (LIB100404), for the PBC Concept Plan. That report concluded that there is no surface evidence of potentially significant archaeological resources. There is no evidence that any cultural resources would be disturbed, and the potential for inadvertent impacts to cultural resources is limited and will be controlled by application of the County's standard project condition (Condition No. 4), which requires the contractor to stop work if previously unidentified resources are discovered during construction.
- m) Site Suitability. The project has been reviewed for site suitability by the following departments and agencies: HCD-Planning, Pebble Beach Community Services District (Fire Protection District), HCD-Engineering Services, HCD-Environmental Services, and Environmental Health Bureau. County staff reviewed the application materials and plans, as well as the County's GIS database, to verify that the project conforms to the applicable plans, and that the subject property is suitable for the proposed development. There has been no indication from these departments/agencies that the site is unsuitable for the proposed development. Conditions recommended by HCD-Planning, HCD-Engineering Services and HCD-Environmental Services have been incorporated.

- n) <u>Public Access</u>. As demonstrated in Finding 5, the development is consistent with public access policies of the DMF LUP.
- o) <u>Site Visit</u>. The project planner conducted a site inspection on November 12, 2021 to verify that the proposed project on the subject parcel conforms to the applicable plans and MCC.
- p) <u>Application, plans, and materials</u>. The application, plans, and supporting materials submitted by the Applicant to Monterey County HCD-Planning for the proposed development found in HCD-Planning File No. PLN210231.

3. FINDING:

HEALTH AND SAFETY - The establishment, maintenance, or operation of the project applied for will not under the circumstances of this particular case be detrimental to the health, safety, peace, morals, comfort, and general welfare of persons residing or working in the neighborhood of such proposed use, or be detrimental or injurious to property and improvements in the neighborhood or to the general welfare of the County.

EVIDENCE: a)

- The project was reviewed by HCD-Planning, Pebble Beach Community Services District (Fire Protection District), HCD-Engineering Services, HCD-Environmental Services and Environmental Health Bureau and conditions have been recommended, where appropriate, to ensure that the project will not have an adverse effect on the health, safety, and welfare of persons either residing or working in the neighborhood.
- b) All necessary public facilities are available to serve the project. Sewer service will be provided by the Pebble Beach Community Services District (PBCSD) under agreement with the Carmel Area Wastewater District (CAWD) and water will be provided by the California American Water Company (CalAm). The wastewater collection and treatment system have adequate remaining capacity for sewage disposal. The proposed residence will use water credits purchased from Pebble Beach Company (PBC), which were allocated for development of properties approved under the PBC Concept Plan (HCD-Planning File No. PLN100138). The proposed development would also include required storm water drainage facilities.
- c) The application, plans, and supporting materials submitted by the Applicant to Monterey County HCD-Planning for the proposed development found in HCD-Planning File No. PLN210231.

4. FINDING:

CEQA / Previously-Certified Environmental Impact Report (EIR) - The project is consistent with the previously-certified Final Environmental Impact Report for the Del Monte Forest Local Coastal Program Amendment and the Pebble Beach Company Concept Plan. Pursuant to Section 15162 of the CEQA Guidelines, the Board of Supervisors finds that the project does not require a subsequent EIR based on the following findings:

- 1) No substantial changes are proposed by the project which will require major revisions to the previous EIR due to new significant environmental effects;
- 2) No substantial changes occurred with respect to the circumstances under which the project is undertaken which

will require major revisions to the previous EIR due to the involvement of new significant environmental effects; or 3) No new information of substantial importance has been provided which was not known at the time of the previous EIR.

EVIDENCE:

- Pursuant to the California Environmental Quality Act (CEQA) Guidelines Section 15162, when an EIR has been certified, no subsequent EIR shall be prepared for the project unless the agency determines that substantial changes are proposed which require major revisions or substantial changes occur with respect to the circumstances under which the project is undertaken due to new significant environmental effects. In this case, no new information has been presented to warrant further environmental review. None of the conditions described in Section 15162 calling for preparation of a subsequent EIR or negative declaration have occurred.
- b) The Del Monte Forest (DMF) Agreement between the California Coastal Commission (CCC) and Pebble Beach Company (PBC) formed the basis for the associated Local Coastal Program (LCP) Amendment and development proposal, known as the PBC Concept Plan. The LCP Amendment was required to establish the regulatory framework for the development proposal, consisting of the build-out development and preservation of the remaining undeveloped PBC properties located within the Coastal Zone of the DMF. The subject parcel was part of the PBC Concept Plan development proposal.
- c) On May 9, 2012, the CCC unanimously certified the amendment as submitted.
- d) On May 22, 2012, the Monterey County Board of Supervisors acknowledged receipt of the CCC resolution certifying the LCP Amendment and adopted the LCP Amendment by adopting a resolution to amend the DMF Land Use Plan and adopting an ordinance to amend the Monterey County Coastal Implementation Plan.
- e) On June 19, 2012, the Board of Supervisors certified the Final EIR (SCH# 2011041028) prepared for DMF LCP Amendment and PBC Concept Plan development proposal, pursuant to Board Resolution Nos. 12-148 and 12-149. The LCP Amendment became effective on June 22, 2012.
- f) The project proposes residential development on a 0.60-acre lot identified in the Del Monte Forest Spyglass 3 Subdivision (Area J) as Lot 4, which was part of the certified EIR for the LCP Amendment and the PBC Concept Plan development proposal. The Final EIR identifies the lot to be impacted by up to 15,000 square feet of structural, hardscape, and landscape residential development. Tree removal proposed as part of this project was analyzed in the Final EIR and mitigated for off-site replacement. No mitigation measures from the Final EIR are required to be applied to this project.
- g) The project does not involve a designated historical resource, a hazardous waste site, development located near or within view of a scenic highway, unusual circumstances that would result in a new

- significant effect, or development that would result in a new cumulative significant impact.
- h) No adverse environmental effects were identified during staff review of the development application, and there are not any significant adverse impacts associated with this project that have not been adequately mitigated in the conditions of the PBC Concept Plan.
- Final Environmental Impact Report (SCH# 2011041028) prepared for DMF LCP Amendment and PBC Concept Plan development proposal found in the project file PLN110138.
- j) No adverse environmental effects were identified during staff review of the development application, and there are not any significant adverse impacts associated with this project that have not been adequately mitigated in the conditions of the PBC Concept Plan.

5. FINDING:

PUBLIC ACCESS – The project is in conformance with the public access and recreation policies of the Coastal Act (specifically Chapter 3 of the Coastal Act of 1976, commencing with Section 30200 of the Public Resources Code) and applicable Local Coastal Program, and does not interfere with any form of historic public use or trust rights.

EVIDENCE: a)

- No access is required as part of the project as no substantial adverse impact on access, either individually or cumulatively, as described in Section 20.147.130 of the Monterey County Coastal Implementation Plan can be demonstrated.
- b) No evidence or documentation has been submitted or found showing the existence of historic public use or trust rights over the project site.
- c) The subject project site is not described as an area where the Local Coastal Program requires physical public access (Figure 8, Major Public Access and Recreational Facilities, in the Del Monte Forest Land Use Plan).
- d) The subject project site is identified as an area where the Local Coastal Program may require visual public access (Figure 3, Visual Resources, in the Del Monte Forest Land Use Plan). See Evidence e below.
- e) Based on the project location, and its topographical relationship to visual public access points in the area, the development proposal will not interfere with visual access along 17-Mile Drive or from Point Lobos. Consistent with Del Monte Forest Land Use Plan Policies 123 and 137, the proposed development will not block significant public views toward the ocean and will not adversely impact the public viewshed or scenic character in the project vicinity.

6. FINDING:

APPEAL - On April 25, 2022, Mr. & Mrs. Krupica, appellant, represented by attorney Alex Lorca, timely filed an appeal from the Zoning Administrator's April 14, 2022 decision approving the Huff application (PLN210231). Issues addressed in the appeal submitted by the appellant are summarized below. The Board of Supervisors has considered the appeal contentions prior to its decisions on the appeal and permit application.

EVIDENCE: a) Contention 1: ""The garage should be located to minimize the length of the driveway".

The neighbors contend that the proposed driveway design does not meet Pebble Beach's "Design and Construction" guidelines or the Del Monte Forest Land Use Policy. The neighbors note that the driveway would be over approximately 2/3 of the entire length of the lot, far more than a "minimal length".

County Response: Pursuant to Part 5 of the Monterey County Coastal Implementation Plan in the Del Monte Forest (CIP), section 20.147.090A.2, new residential driveways and other vehicular surfaces shall be sited and designed to minimize surface length and width as much as possible and provide simple and direct property access. However, the regulation does not prescribe a specific requisite length. The Huff property can be categorized as a "flag lot" with a narrow strip of land (the base or pole) extending from Spyglass Woods Drive to the building site (the flag). The driveway must extend from the road to the building site. Here, the driveway runs along the base of the buildable area (along the shared property line) before entering a proposed garage. The alternative would be to place the garage on the other side of the proposed home which would result in a driveway that runs straight at the garage. Based on the proposed location of the single-family dwelling, removal of additional protected trees would be required if the structure is rotated 90 degrees (horizontally) to flip the home and place the garage on the side of the house nearest the access point. The CIP prohibits circular driveways and other types of extraneous impervious vehicular surfaces, limiting reconfiguration options. The current design meets applicable topography, fire access, and minimization of tree requirements. The design balances driveway length with tree protection and design considerations consistent with the relevant policy.

b) Contention 2: The driveway does not meet requirements
Appellants argue that the driveway would violate Pebble Beach
Design and Construction Standards because it would extend into a
setback more than 10 feet, well exceeding the 2-feet permitted
maximum.

County Response: The County does not enforce Pebble Beach ARB standards. The County has no required setbacks for driveways.

c) Contention 3: "The driveway location is intrusive and creates unhealthy exhaust fumes and noise".

Mr. Lorca, representing the neighbor, contends that the proposed design would create intrusive noise at the Krupicas' bedroom windows from car and garage door operation and would introduce unhealthy exhaust fumes from vehicles requiring the Krupicas to keep their bedroom windows closed.

County Response: As designed and sited, the distance between the proposed garage and the Krupica's bedroom is approximately 38 feet. Noise over 85 decibels in the A scale (dBA) for extended periods can cause permanent hearing loss. Therefore, Monterey County Code (MCC) section 10.60.030 – Operation of Noise-Producing Devices Restricted, prohibits operation of any machine, mechanism, device, or contrivance that produces a noise level that exceeds 85 dBA when

measured 50 feet therefrom. Examples of decibel levels of common sounds reaching 90 dBA are lawnmowers, power tools, and blenders. Garage door operation would not reach 85 dBA. Staff contacted the Monterey Bay Air Resources District (MBARD) to evaluate whether fumes from the neighbor's garage would unsafely impact the neighboring property. MBARD stated that it does not ordinarily comment on single-family residential projects as these projects do not have significant air quality impacts, or expose sensitive receptors to substantial pollutant concentrations, or cause odors that would adversely affect a significant number of people. Unless there is some other use of the garage, such as a commercial body shop, MBARD does not anticipate an excessive emissions issue. Typical residential vehicle use associated with a single-family dwelling would not cause noise or pollution that would adversely impact neighbors. Car speeds are low at the entrance and exit to a garage and the number of trips for residential use is minimal.

7. FINDING: EVIDENCE:

APPEALABILITY -

Title 20 section 20.86.080 states that the proposed project is subject to appeal to the California Coastal Commission because it involves development between the sea and the first public road. The Del Monte Forest contains private roads and is west of Highway 1 (a public road).

DECISION

NOW, THEREFORE, based on the above findings and evidence, the Board of Supervisors does hereby:

- A. Deny an appeal filed by Fred and Gail Krupica challenging the Zoning Administrator's approval of a Coastal Administrative Permit and Design Approval for a single-family dwelling and attached garage (Resolution No. 22-013 dated April 14, 2022);
- B. Find that the project is consistent with the certified Final Environmental Impact Report for the Del Monte Forest Local Coastal Program Amendment and the Pebble Beach Company (PBC) Concept Plan, and that CEQA Guidelines section 15162 does not require additional, project-level environmental review; and
- C. Approve a Coastal Administrative Permit and Design Approval to construct a 3,951 square foot single family dwelling and 677 square foot attached garage. The project includes associated grading of 300 cubic yards of cut & fill and removal of 49 protected trees.

All work must be in general conformance with the attached plans (Attachment 2) and are subject to the attached conditions of approval (Attachment 1), all being attached hereto and incorporated herein by reference.

PASSED AND ADOPTED this 12 th day of July, 2022 upon motion of, by the following vote:		
AYES:		
HUFF (PLN210231)	Page 10	

NOES: ABSENT:	
ABSTAIN:	
I, Valarie Ralph, Clerk of the Board of Superv California, hereby certify that the foregoing is Supervisors duly made and entered in the min meeting on	a true copy of an original order of said Board of utes thereof of Minute Book for the
Dated:	Valerie Ralph, Clerk of the Board of Supervisors County of Monterey, State of California
	By
	Deputy

Monterey County RMA Planning

DRAFT Conditions of Approval/Implementation Plan/Mitigation Monitoring and Reporting Plan

PLN210231

1. PD001 - SPECIFIC USES ONLY

Responsible Department:

RMA-Planning

Condition/Mitigation Monitoring Measure: This Coastal Administrative Permit and Design Approval permit (PLN210231) allows construction of a 3,951 square foot single family dwelling and 677 square foot attached garage. The project includes associated grading of 300 cubic yards of cut & fill; and removal of 49 protected trees. The property is located at 1125 Spyglass Woods Drive, Pebble Beach (Assessor's Parcel Number 008-023-004-000), Del Monte Forest Land Use Plan. This permit was approved in accordance with County ordinances and land use regulations subject to the terms and conditions described in the project file. Neither the uses nor the construction allowed by this permit shall commence unless and until all of the conditions of this permit are met to the satisfaction of the Director of RMA - Planning. Any use or construction not in substantial conformance with the terms and conditions of this permit is a violation of County regulations and may result in modification or revocation of this permit and subsequent legal action. No use or construction other than that specified by this permit is allowed unless additional permits are approved by the appropriate authorities. To the extent that the County has delegated any condition compliance or mitigation monitoring to the Monterey County Water Resources Agency, the Water Resources Agency shall provide all information requested by the County and the County shall bear ultimate responsibility to ensure that conditions and mitigation measures are properly fulfilled. (RMA - Planning)

Compliance or Monitoring Action to be Performed: The Owner/Applicant shall adhere to conditions and uses specified in the permit on an ongoing basis unless otherwise stated.

2. PD002 - NOTICE PERMIT APPROVAL

Responsible Department:

RMA-Planning

Condition/Mitigation Monitoring Measure:

The applicant shall record a Permit Approval Notice. This notice shall state:

"A Coastal Administrative Permit and Design Approval (Resolution Number ______) was approved by Zoning Administrator for Assessor's Parcel Number 008-023-004-000 on April 14, 2022. The permit was granted subject to 13 conditions of approval which run with the land. A copy of the permit is on file with Monterey County RMA - Planning."

Proof of recordation of this notice shall be furnished to the Director of RMA - Planning prior to issuance of grading and building permits, Certificates of Compliance, or commencement of use, whichever occurs first and as applicable. (RMA - Planning)

Compliance or Monitoring Action to be Performed: Prior to the issuance of grading and building permits, certificates of compliance, or commencement of use, whichever occurs first and as applicable, the Owner/Applicant shall provide proof of recordation of this notice to the RMA - Planning.

Print Date: 4/15/2022 10:57:55AM Page 1 of 6

3. LANDSCAPE LIMITATION (NON-STD)

Responsible Department:

RMA-Planning

Condition/Mitigation Monitoring Measure:

Pursuant to the EIR certified for the Pebble Beach Company Concept Plan and the Del Monte Forest Local Coastal Plan Amendment (HCD-Planning File No. PLN100138), the environmental analysis is based on a total development footprint of 15,000 square feet per lot - comprised of 9,000 square feet of structural and hardscape coverage, and 6,000 square feet of landscaping. Therefore, landscaping on the subject lot shall be limited to no more than 6,000 square feet. Aside from the 15,000 square feet of allowed development footprint, all areas of the lot shall remain as native Monterey pine forest habitat.

Non-native landscaping shall be placed around the terrace and front of the property. Native landscaping shall be placed at the rear of the lot, 10 feet from terrace to property line.

(HCD-Planning)

Compliance or Monitoring Action to be Performed: On an on-going basis, landscaping on the subject lot shall be limited to no more than 6,000 square feet.

4. PD003(A) - CULTURAL RESOURCES NEGATIVE ARCHAEOLOGICAL REPORT

Responsible Department:

RMA-Planning

(RMA - Planning)

Condition/Mitigation Monitoring Measure:

during the course of construction, cultural, archaeological, historical paleontological resources are uncovered at the site (surface or subsurface resources) work shall be halted immediately within 50 meters (165 feet) of the find until a qualified professional archaeologist can evaluate it. Monterey County RMA - Planning and a qualified archaeologist (i.e., archaeologist registered with the an Register Professional Archaeologists) shall immediately contacted the responsible be by When contacted, the project planner and the archaeologist individual present on-site. shall immediately visit the site to determine the extent of the resources and to develop proper mitigation measures required for recovery.

Compliance or Monitoring Action to be Performed:

The Owner/Applicant shall adhere to this condition on an on-going basis.

Prior to the issuance of grading or building permits and/or prior to the recordation of the final/parcel map, whichever occurs first, the Owner/Applicant shall include requirements of this condition as a note on all grading and building plans. The note shall state "Stop work within 50 meters (165 feet) of uncovered resource and contact Monterey County RMA - Planning and a qualified archaeologist immediately if cultural, archaeological, historical or paleontological resources are uncovered."

When contacted, the project planner and the archaeologist shall immediately visit the site to determine the extent of the resources and to develop proper mitigation measures required for the discovery.

Print Date: 4/15/2022 10:57:55AM Page 2 of 6

5. PD006(A) - CONDITION COMPLIANCE FEE

Responsible Department: RN

RMA-Planning

Condition/Mitigation Monitoring Measure:

The Owner/Applicant shall pay the Condition Compliance fee, as set forth in the fee schedule adopted by the Board of Supervisors, for the staff time required to satisfy conditions of approval. The fee in effect at the time of payment shall be paid prior to clearing any conditions of approval.

Compliance or Monitoring Action to be Performed: Prior to clearance of conditions, the Owner/Applicant shall pay the Condition Compliance fee, as set forth in the fee schedule adopted by the Board of Supervisors.

6. PD011 - TREE AND ROOT PROTECTION

Responsible Department:

RMA-Planning

Condition/Mitigation Monitoring Measure:

construction site(s) shall Trees which are located close to be protected inadvertent damage from construction equipment by fencing off the canopy driplines and/or critical root zones (whichever is greater) with protective materials, wrapping trunks with protective materials, avoiding fill of any type against the base of the trunks and avoiding an increase in soil depth at the feeding zone or drip-line of the retained Said protection, approved by certified arborist, shall be demonstrated prior to trees. issuance of building permits subject to the approval of RMA - Director of Planning. there is any potential for damage, all work must stop in the area and a report, with mitigation measures, shall be submitted by certified arborist. Should any additional trees not included in this permit be harmed, during grading or construction activities, in such a way where removal is required, the owner/applicant shall obtain required permits. (RMA - Planning)

Compliance or Monitoring Action to be Performed:

Prior to issuance of grading and/or building permits, the Owner/Applicant shall submit evidence of tree protection to RMA - Planning for review and approval.

During construction, the Owner/Applicant/Arborist shall submit on-going evidence that tree protection measures are in place through out grading and construction phases. If damage is possible, submit an interim report prepared by a certified arborist.

Prior to final inspection, the Owner/Applicant shall submit photos of the trees on the property to RMA-Planning after construction to document that tree protection has been successful or if follow-up remediation or additional permits are required.

7. PD011(A) - TREE REMOVAL

Responsible Department:

RMA-Planning

Condition/Mitigation Monitoring Measure:

Tree removal shall not occur until a construction permit has been issued in conformance with the appropriate stage or phase of development in this permit. Only those trees approved for removal shall be removed. (RMA-Planning)

Compliance or Monitoring Action to be Performed: Prior to tree removal, the Owner/ Applicant/ Tree Removal Contractor shall demonstrate that a construction permit has been issued prior to commencement of tree removal.

Print Date: 4/15/2022 10:57:55AM Page 3 of 6

8. PD014(A) - LIGHTING - EXTERIOR LIGHTING PLAN

Responsible Department: RMA-Planning

Condition/Mitigation
Monitoring Measure:

All exterior lighting shall be unobtrusive, down-lit, harmonious with the local area, and constructed or located so that only the intended area is illuminated and off-site glare is fully controlled. The lighting source shall be shielded and recessed into the fixture. The applicant shall submit three (3) copies of an exterior lighting plan which shall indicate the location, type, and wattage of all light fixtures and include catalog sheets for each fixture. The lighting shall comply with the requirements of the California Energy Code set forth in California Code of Regulations Title 24 Part 6. The exterior lighting plan shall be subject to approval by the Director of RMA - Planning, prior to the issuance of building permits.

(RMA - Planning)

Compliance or Monitoring Action to be Performed:

Prior to the issuance of building permits, the Owner/Applicant shall submit three copies of the lighting plans to RMA - Planning for review and approval. Approved lighting plans shall be incorporated into final building plans.

Prior to final/occupancy, the Owner/Applicant/Contractor shall submit written and photographic evidence demonstrating that the lighting has been installed according to the approved plan.

On an on-going basis, the Owner/Applicant shall ensure that the lighting is installed and maintained in accordance with the approved plan.

9. PW0043 - REGIONAL DEVELOPMENT IMPACT FEE

Responsible Department: RMA-Public Works

Condition/Mitigation
Monitoring Measure:

Prior to issuance of building permits, applicant shall pay the Regional Development Impact Fee (RDIF) pursuant to Monterey Code Chapter 12.90. The fee amount shall be determined based on the parameters adopted in the current fee schedule.

Compliance or Monitoring Action to be Performed: Prior to issuance of Building Permits Owner/Applicant shall pay Monterey County Building Services Department the traffic mitigation fee. Owner/Applicant shall submit proof of payment to the HCD-Engineering Services.

Print Date: 4/15/2022 10:57:55AM Page 4 of 6

10. PW0044 - CONSTRUCTION MANAGEMENT PLAN

Responsible Department: RMA-Public Works

Condition/Mitigation Monitoring Measure:

The applicant shall submit a Construction Management Plan (CMP) to HCD-Planning and HCD - Public Works for review and approval. The CMP shall include measures to minimize traffic impacts during the construction/grading phase of the project.

CMP shall include, at a minimum, duration of the construction, hours of operation, truck routes, estimated number of truck trips that will be generated, number of construction workers, and on-site/off-site parking areas for equipment and workers and locations of truck staging areas. Approved measures included in the CMP shall be implemented by the applicant during the construction/grading phase of the project.

Compliance or Monitoring Action to be Performed:

1. Prior to issuance of the Grading Permit or Building Permit, Owner/Applicant/Contractor shall prepare a CMP and shall submit the CMP to the HCD-Planning Department and the

Department of Public Works for review and approval.

2. On-going through construction phases Owner/Applicant/Contractor shall implement the approved measures during the construction/grading phase of the project.

11. PW0045 - COUNTYWIDE TRAFFIC FEE

Responsible Department: RMA-Public Works

Condition/Mitigation Monitoring Measure:

Prior to issuance of building permits, the Owner/Applicant shall pay the Countywide Traffic Fee or the ad hoc fee pursuant to General Plan Policy C-1.8. The fee amount shall be determined based on the parameters in the current fee schedule.

Compliance or Monitoring Action to be Performed: Prior to issuance of Building Permits, the Owner/Applicant shall pay Monterey County HCD-Building Services the traffic mitigation fee. The Owner/Applicant shall submit proof of payment to HCD-Engineering Services.

12. STORMWATER CONTROL PLAN - AREA J

Responsible Department: Environmental Services

Condition/Mitigation Monitoring Measure:

The applicant shall submit a stormwater control plan with supporting calculations, prepared by a licensed civil engineer, that includes closed stormwater detention facilities designed to limit the 100-year post-development runoff rate to the 10-year pre-development runoff rate. The stormwater control plan shall include metered release and overflow with erosion control at the outlet. Improvements shall be constructed in accordance with plans approved by HCD-Environmental Services. (HCD-Environmental Services)

Compliance or Monitoring Action to be Performed:

Prior to issuance of any grading or construction permits, the applicant shall submit a stormwater control plan and supporting calculations, prepared by a registered civil engineer, to HCD-Environmental Services for review and approval.

Print Date: 4/15/2022 10:57:55AM Page 5 of 6

13. PD050 - RAPTOR/MIGRATORY BIRD NESTING

Responsible Department: RMA-Planning

Condition/Mitigation Monitoring Measure:

Any tree removal activity that occurs during the typical bird nesting season (February 22-August 1), the County of Monterey shall require that the project applicant retain a County qualified biologist to perform a nest survey in order to determine if any active raptor or migratory bird nests occur within the project site or within 300 feet of proposed tree removal activity. During the typical nesting season, the survey shall be conducted no more than 30 days prior to ground disturbance or tree removal. If nesting birds are found on the project site, an appropriate buffer plan shall be established by the project biologist. (HCD - Planning)

Compliance or Monitoring Action to be Performed:

No more than 30 days prior to ground disturbance or tree removal, the Owner/Applicant/Tree Removal Contractor shall submit to HCD -Planning a nest survey prepare by a County qualified biologist to determine if any active raptor or migratory bird nests occur within the project site or immediate vicinity.

Print Date: 4/15/2022 10:57:55AM Page 6 of 6

SITE SURVEY

ARCHITECTURAL SITE PLAN

A3 PROPOSED 1ST FLOOR PLAN

A4 PROPOSED ROOF PLAN

PROPOSED EXTERIOR ELEVATIONS -NORTH AND EAST

A6 PROPOSED EXTERIOR ELEVATIONS -SOUTH AND WEST

A7 EXTERIOR COLORS AND MATERIALS

A8 EXTERIOR RENDERINGS

SITE INFORMATION

SCOPE OF WORK:

NEW SINGLE-FAMILY RESIDENCE WITH ATTACHED 3-CAR GARAGE EXTERIOR PATIOS, SITE RETAINING WALLS, AND DRIVEWAY.

CONSTRUCTION TYPE: V-B

OCCUPANCY: R-3 / U

FIRE SPRINKLERS: YES

WATER: CAL-AM (E)

SEWER: CARMEL AREA WASTE WATER DISTRICT (E)

PROPERTY AREA: **26,210 SQUARE FEET** (.6 ACRES)

TREE REMOVAL: AS NOTED ON ARBORIST REPORT:

48 MONTEREY PINE TREES

GRADING: 300 CUBIC YARDS CUT/FILL +/-

PARKING: 3 COVERED PARKING SPACES.

SITE COVERAGE

RESIDENCE AND GARAGE: 4,628 SF UPPER TERRACE: 300 SF COVERED LANAI: 423 SF

TOTAL 5,351 SF (20.4%)

FLOOR AREA CALCULATIONS:

(P) HOUSE, 1 FLOOR 3,951 SF (P) GARAGE 677 SF

TOTAL, (P) SF: 4,628 SF (17.7% FAR)

*NOTE: MAX. ALLOWABLE FLOOR AREA = 25%

IMPERVIOUS AREA CALCULATIONS

(P) HOUSE, MAIN LEVEL3,951 SF(P) GARAGE677 SF(P) DRIVEWAY722 SF(P) TERRACES, PATIOS1,288 SF

TOTAL, (P) AREA: 6,638 SF

PERVIOUS AREA D.G. DRIVEWAY

RIVEWAY 2,772 SF



PARCEL MAP

N.T.S.

PROJECT DATA

ZONING:

OWNER:

PROPERTY ADDRESS: 1125 SPYGLASS WOODS ROAD / LOT 4

PEBBLE BEACH, CA 93953

A.P.N. 008-023-004

MDR/2-B-6-D (CZ)
SINGLE FAMILY RESIDENTIAL

LEXRUPE LIVING TRUST 1484 POLLARD ROAD #151 LOS GATOS, CA 95032

ARCHITECT: ADAM JESELNICK ARCHITECT

24398 PORTOLA AVENUE CARMEL, CA 93923 PHONE: (831) 620.5164 m

CONTACT: ADAM JESELNICK AIA EMAIL: aejarch@gmail.com

SURVEYOR: LANDSET ENGINEERS, INC.

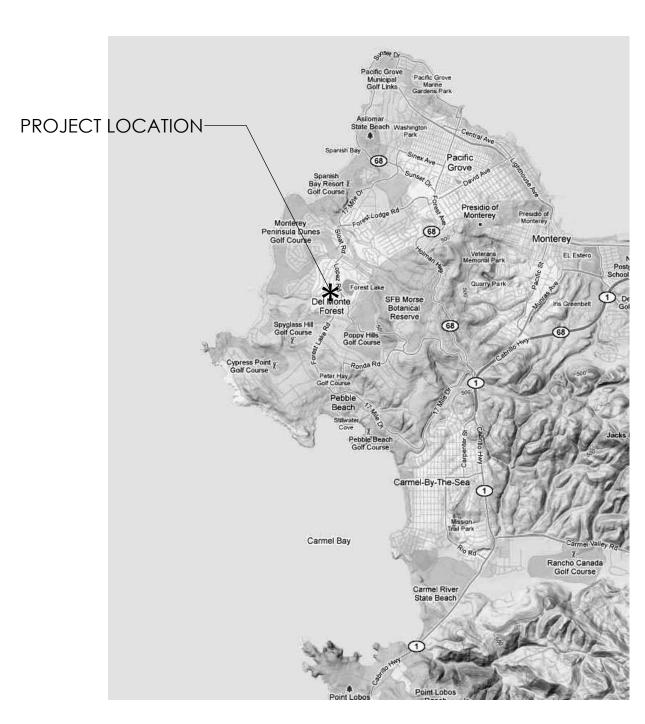
520-B CRAZY HORSE CANYON ROAD

SALINAS, CA 93907

PHONE: (831) 443-6970 CONTACT: GUY GIRAUDO

EMAIL: ggiraudo@landseteng.com

CONTRACTOR: TBD.





ADAM JESELNICK
ARCHITECT

No. C33090
Renew 3/31/23
PF CALIFORNIA

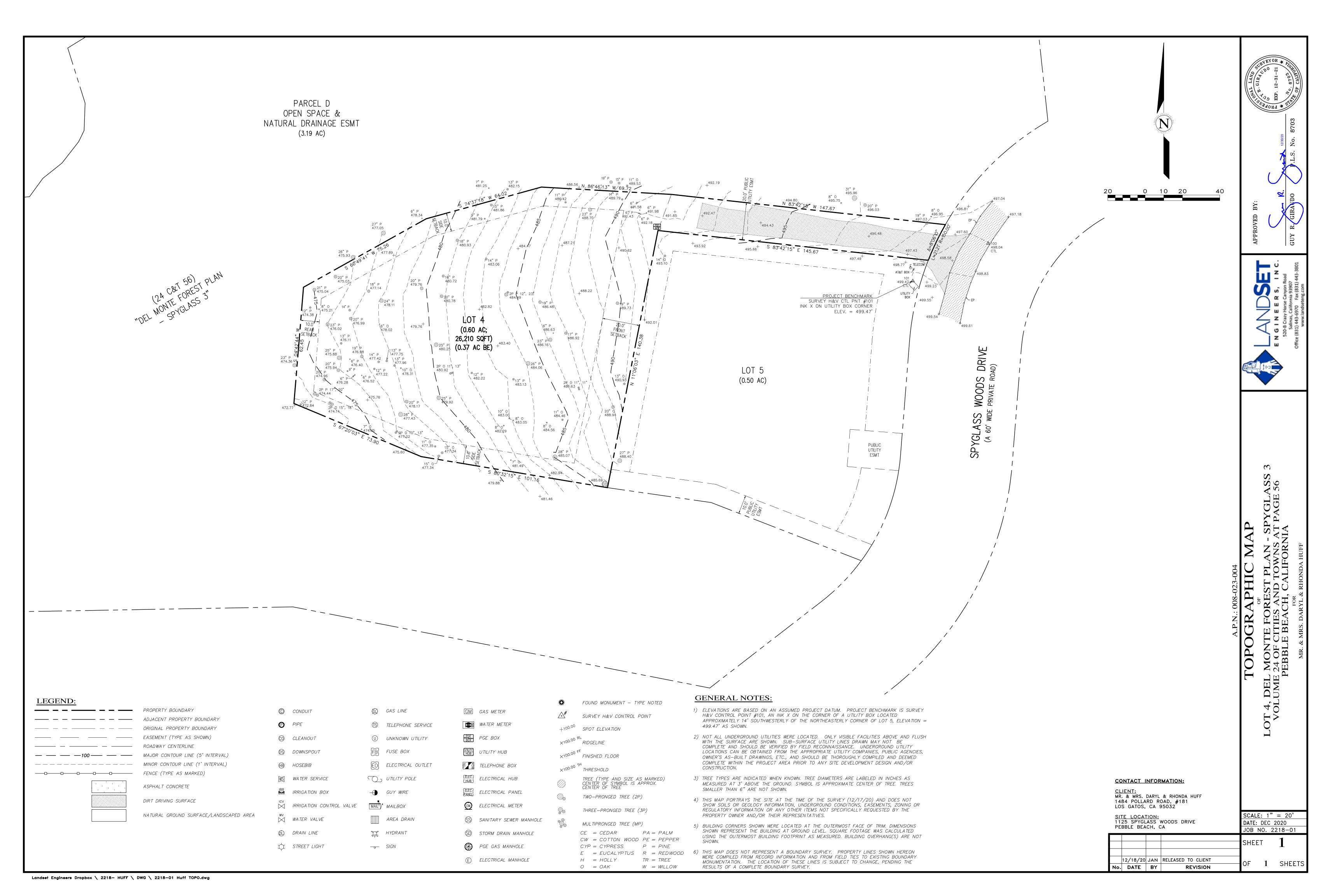
XRUPE LIVING TRUST

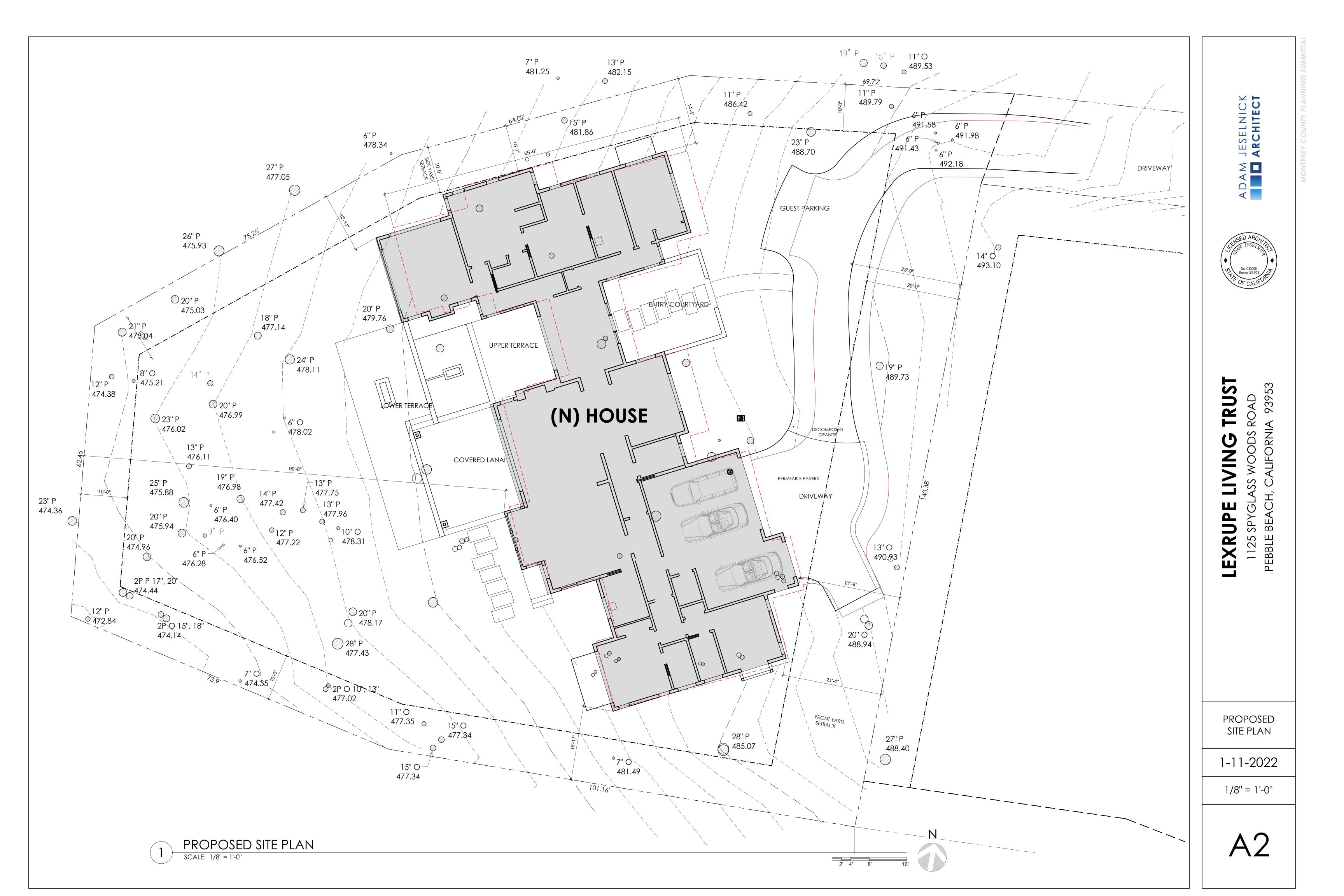
TITLE SHEET

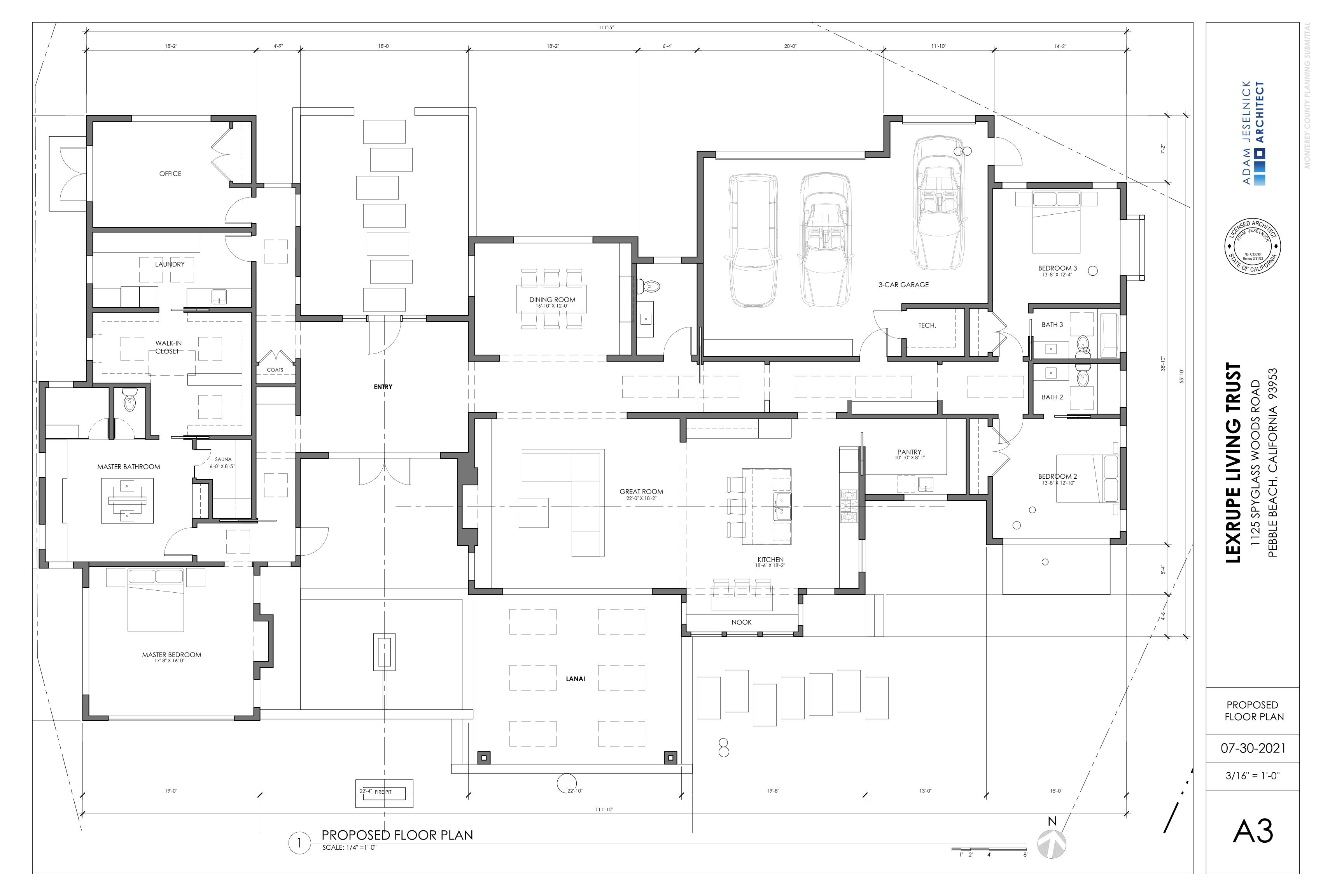
07-30-2021

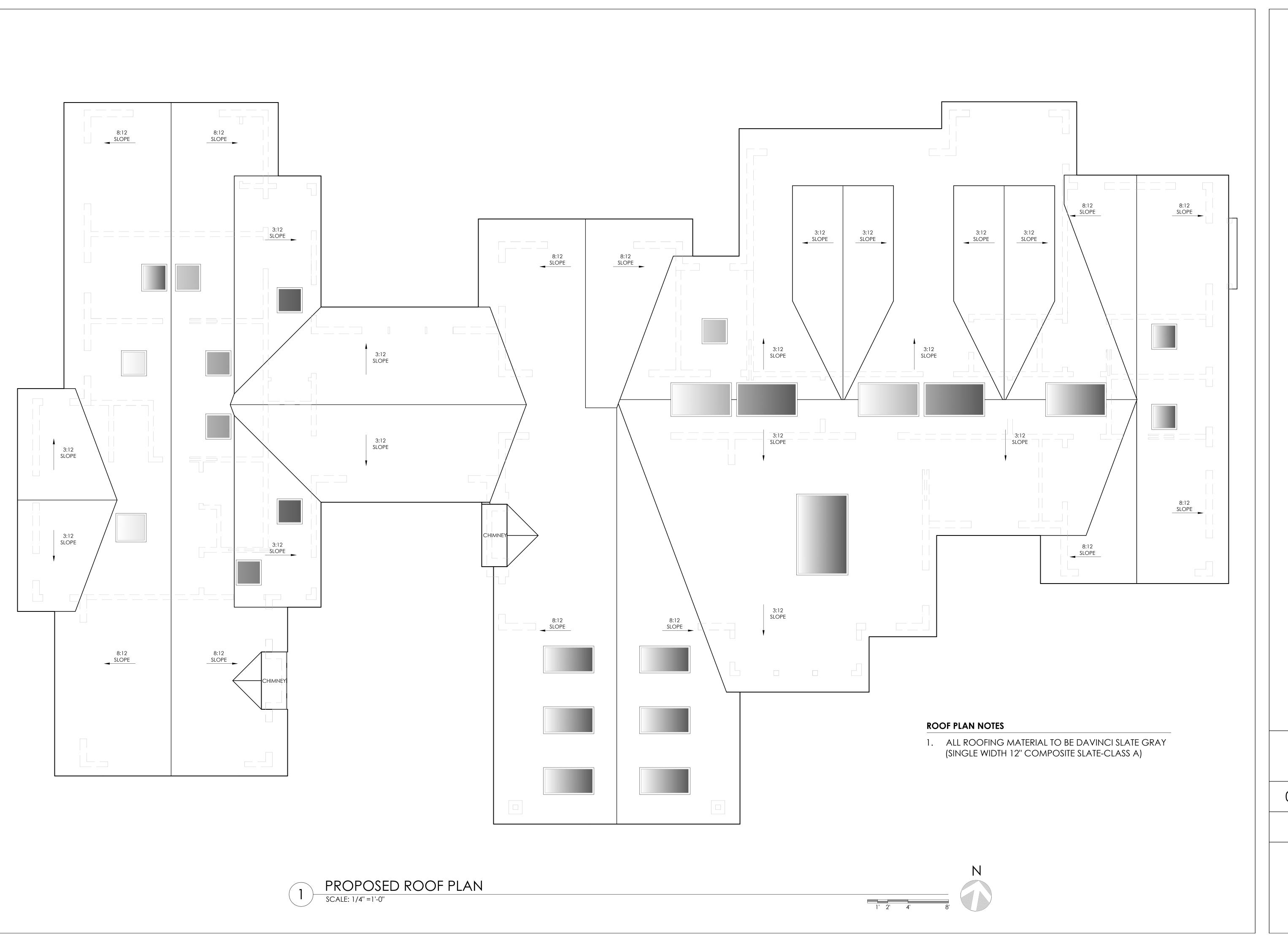
AS NOTED















LEXRUPE LIVING TRU

PROPOSED ROOF PLAN

07-30-2021

1/4" = 1'-0"





JPE LIVING TRUS

EXTERIOR ELEVATIONS

07-30-2021

1/4'' = 1'-0''






LEXRUPE LIVING TRUS

EXTERIOR ELEVATIONS

07-30-2021

1/4" = 1'-0"



ALUMINUM CLAD WINDOWS

MARVIN OR SIMILAR ALUMINUM CLAD WOOD DARK BRONZE MATTE FINISH



METAL GARAGE DOOR



STUCCO WALLS

INTEGRAL COLOR 3-COAT STUCCO PLASTER BENJAMIN MOORE GOTHIC ARCH CSP-80



PAINTED WOOD FASCIA AND TRIM

PRESERVATIVE TREATED, PRIMED AND PAINTED EXTERIOR GRADE TRIM BENJAMIN MOORE COACHMAN'S CAPE CSP-90



PERMEABLE CONCRETE PAVERS

BELGARD CONCRETE PAVERS DUBLIN COBBLE SABLE BLEND



EXTERIOR LIGHTING

HAMMERTON STUDIO MAISON OUTDOOR SCONCE 27" H.



ASHLAR PATTERN, 1-1 1/2" THICK NATURAL STONE VENEER MOCHA SPLIT FACE



COMPOSITE ASPHALT SHINGLE ROOF

CERTAINTEED PRESIDENTIAL SHAKE TL AUTUMN BLEND



PAINTED METAL GUTTERS

EXTERIOR MATERIALS

07-30-2021

NOT TO SCALE

A7





SS WOODS RC CALIFORNIA

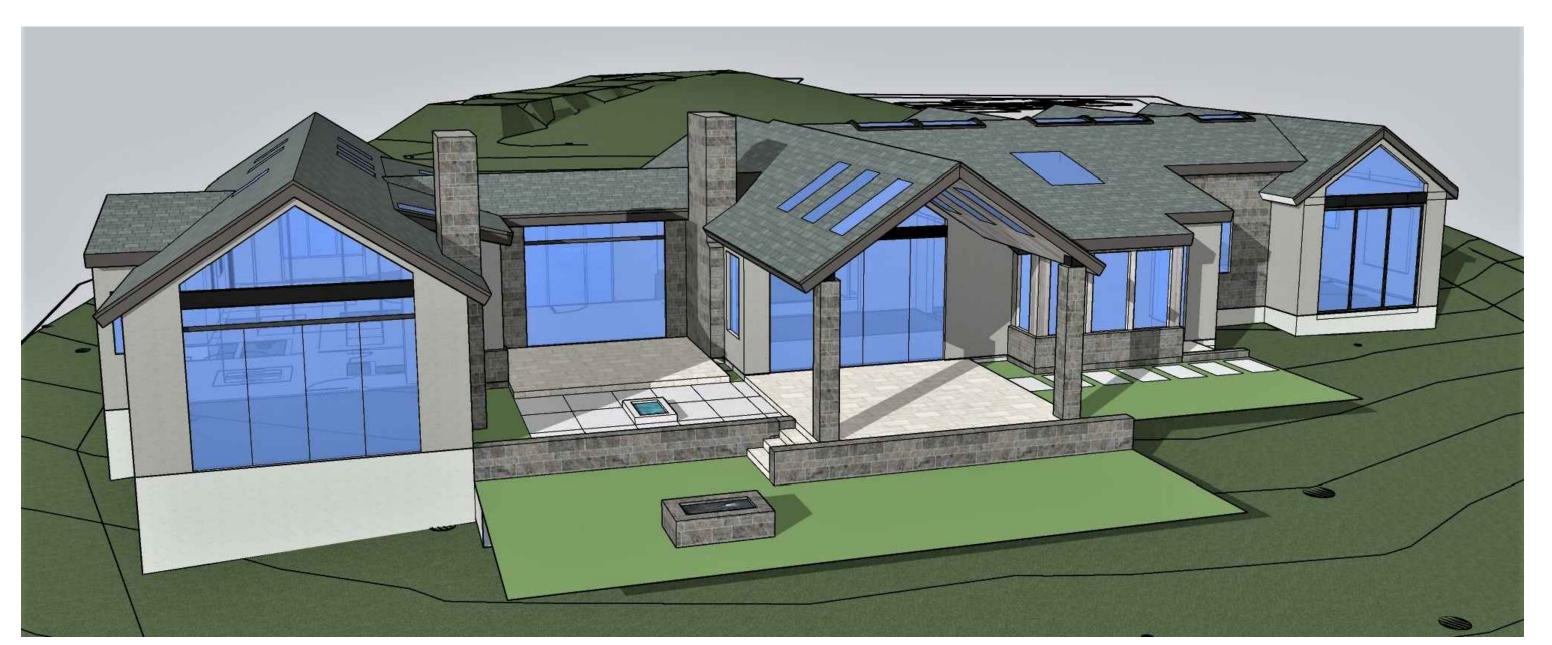
SPYGLAS:

1125 PEBBLE


LEXRUPE



EXTERIOR VIEW FROM FRONT



EXTERIOR VIEW FROM BACK



EXTERIOR VIEW FROM BACK



LEXRUPE

EXTERIOR RENDERINGS

07-30-2021

NOT TO SCALE