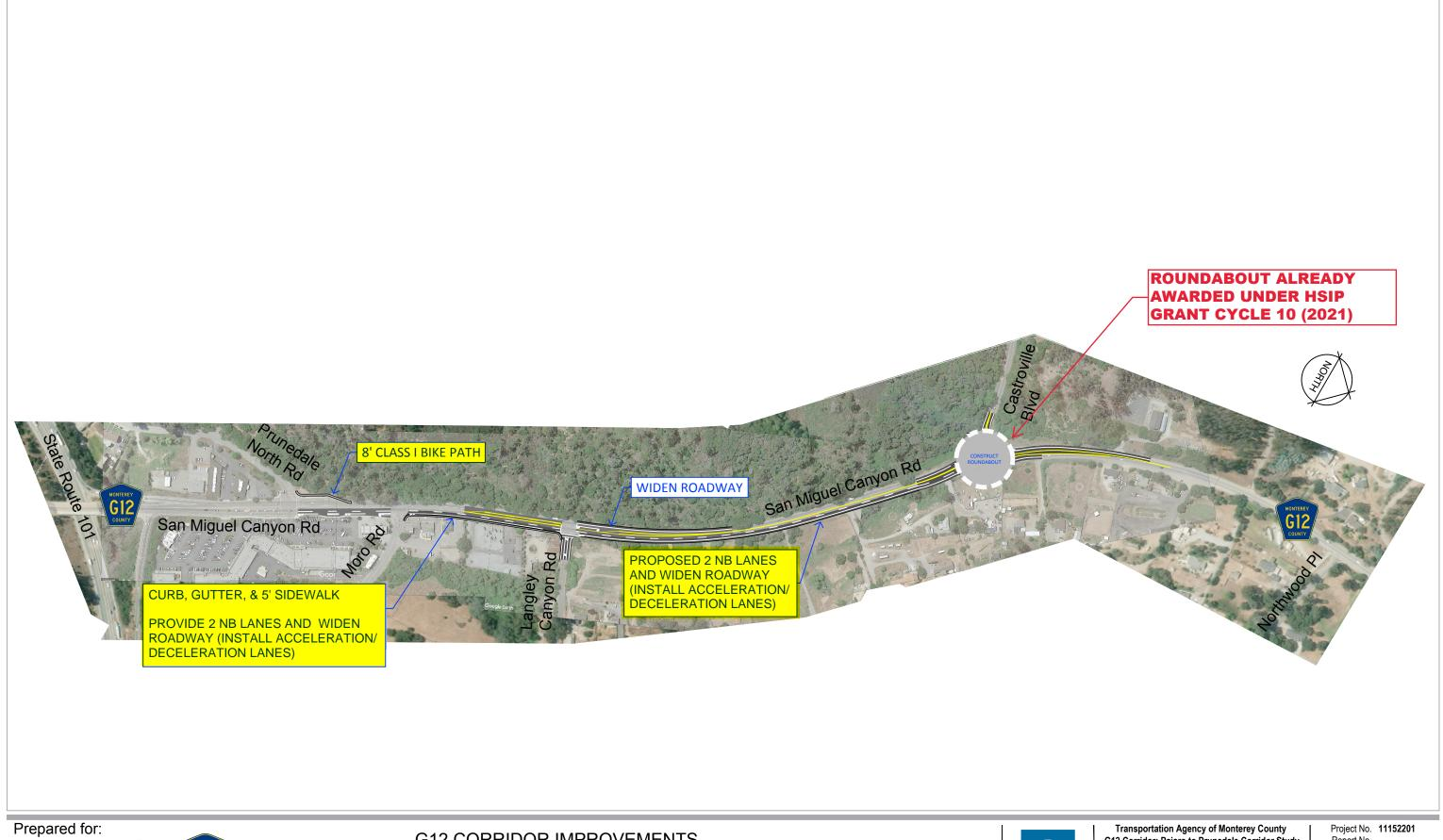
Attachment A

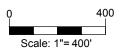


PROJECT AREA 1 - PROPOSED ROAD IMPROVEMENT





G12 CORRIDOR IMPROVEMENTS SAN MIGUEL CANYON RD (STATE ROUTE 101 to CASTROVILLE BLVD)





Transportation Agency of Monterey County G12 Corridor: Pajaro to Prunedale Corridor Study

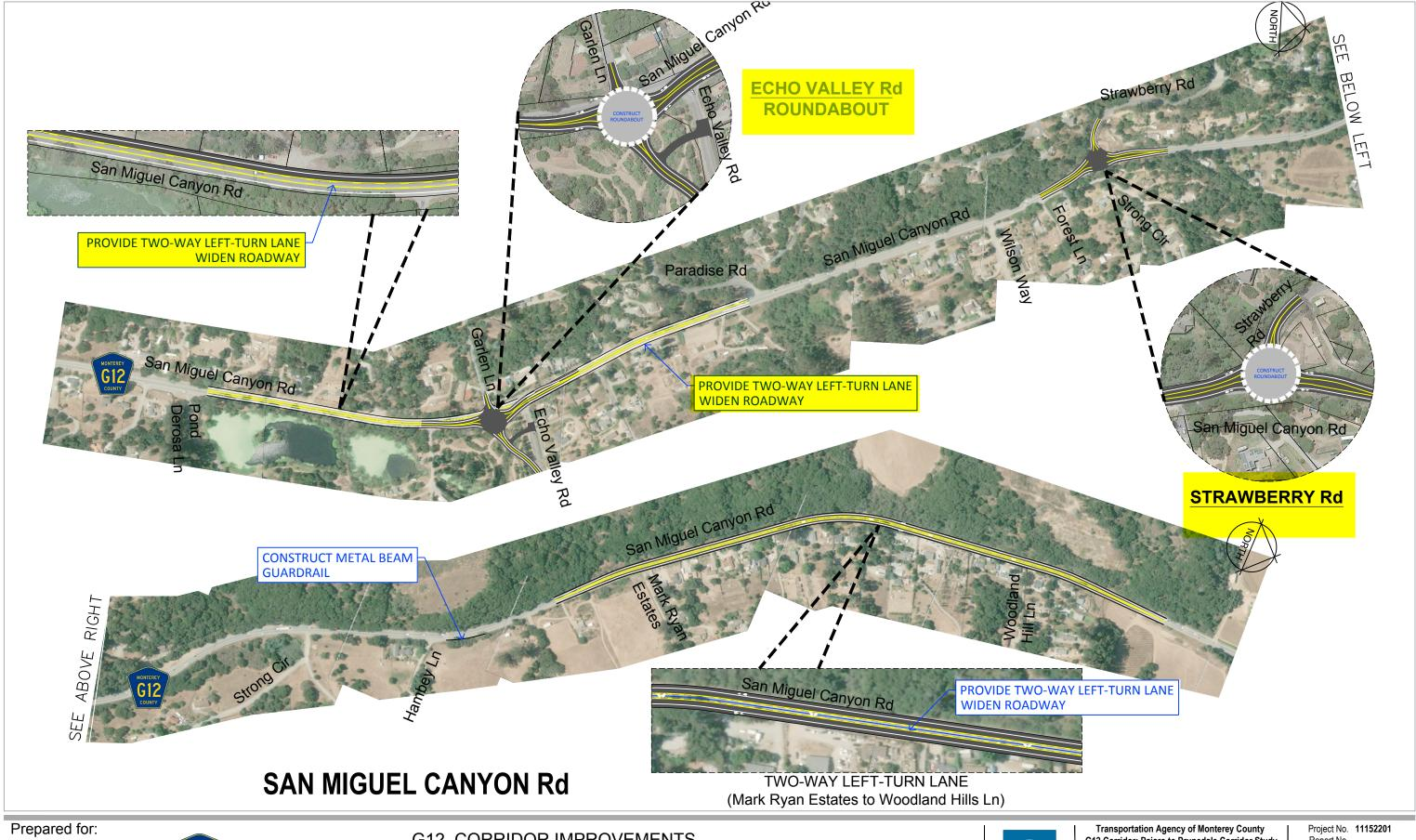
PROJECT AREA #1

Date 03/27/2019

Figure 2.4

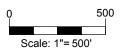
^{**}NOTE: The County has plans for making improvements along the length of the G12 corridor; however, only the improvements highlighted in yellow are included in this application for HSIP funding.

PROJECT AREA 2 - PROPOSED ROAD IMPROVEMENT





G12 CORRIDOR IMPROVEMENTS SAN MIGUEL CANYON RD (POND DEROSA LN TO WOODLAND HILL LN)





Transportation Agency of Monterey County G12 Corridor: Pajaro to Prunedale Corridor Study

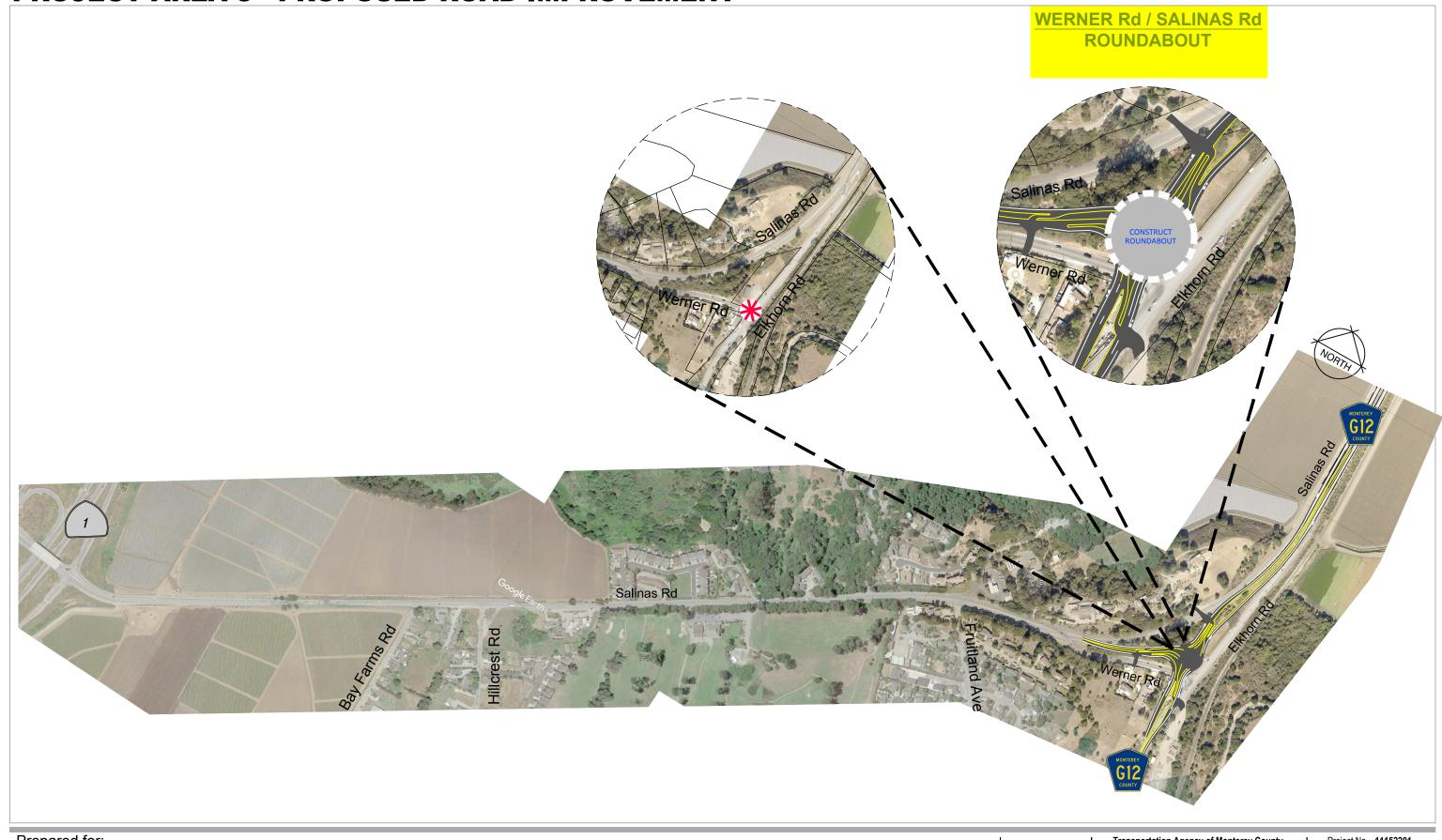
PROJECT AREA #2

Date 03/27/2019

Figure 3.4

***NOTE: The County has previously made improvements along the length of G12 corridor, including the two-way left-turn lane from Mark Ryan Estates to Woodland Hill Lane, and has plans for making additional future improvements. However, only the improvements highlighted in yellow are included in this application for HSIP funding.

PROJECT AREA 5 - PROPOSED ROAD IMPROVEMENT



Prepared for:



G12 CORRIDOR IMPROVEMENTS SALINAS RD, WERNER RD and ELKHORN RD (STATE ROUTE 1 TO ELKHORN RD/SALINAS RD)



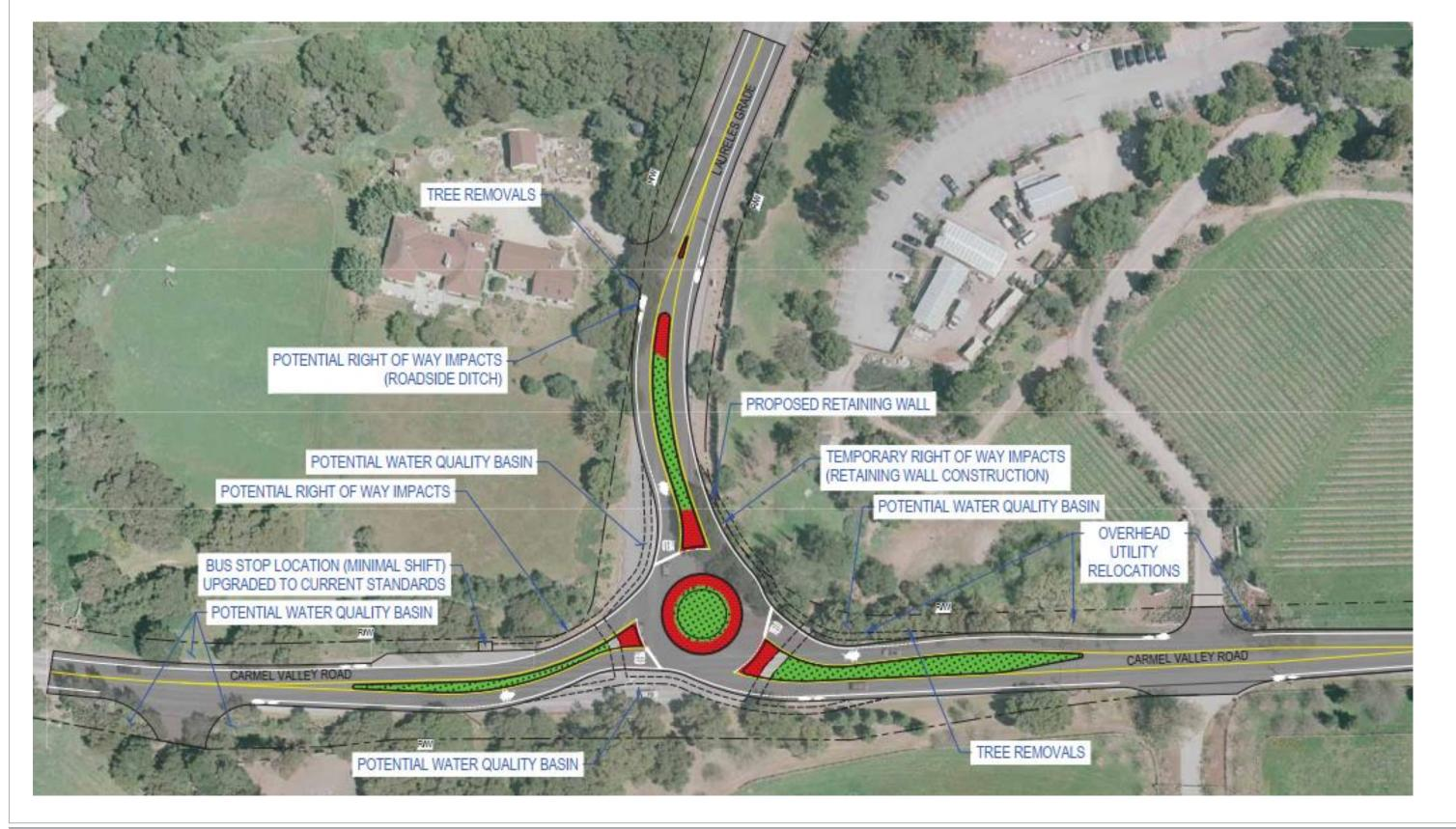
Transportation Agency of Monterey County G12 Corridor: Pajaro to Prunedale Corridor Study

PROJECT AREA #5

Project No. **11152201** Date 03/27/2019

Figure 6.4


LAURELESS GRADE PROJECT AREA - PROPOSED ROAD IMPROVEMENT







G16 CORRIDOR IMPROVEMENTS LAURELES GRADE ROUNDABOUT



Transportation Agency of Monterey County G12 Corridor: Pajaro to Prunedale Corridor Study

LAURELESS PROJECT AREA Project No. 11152201 Report No. -Date 03/27/2019

Figure 7.2