# 2016 Winter Storm Events MONTEREY COUNTY RMA







# ACKNOWLEDGEMENTS

## **BOARD OF SUPERVISORS COUNTY OF MONTEREY**

FERNANDO ARMENTA		1 <sup>ST</sup> DISTRICT
JOHN PHILLIPS		2 <sup>ND</sup> DISTRICT
SIMÓN SALINAS		3 <sup>RD</sup> DISTRICT
JANE PARKER	(CHAIR)	4 <sup>TH</sup> DISTRICT
DAVE POTTER	(VICE CHAIR)	5 <sup>TH</sup> DISTRICT
LEW C. BAUMAN	COUNTY ADMINISTRATIVE	OFFICER

## **RESOURCE MANAGEMENT AGENCY (RMA)**

CARL P. HOLM, AICP JOHN P. GUERTIN SHAWNE ELLERBEE Resource Management Agency Director Acting Resource Management Agency Deputy Director Finance Manager III

## **PREPARED BY**

BILAL A. ISSA OGARITA CARRANZA LUIS NEGRETE JACKIE ESTRADA Project Manager/Resident Engineer Management Analyst II Secretarial Assistant GIS Analyst

## **PUBLIC WORKS – EMERGENCY DOC**

**BENNY YOUNG** HOP ESSICK SHAWN ATKINS ENRIQUE SAAVEDRA, P.E. BILAL A. ISSA JOSE GOMEZ JUAN MESA **BRENDA VILLANUEVA OSCAR CERVANTES ROBERT PALOMINO** ALBERTO MEJIA-CEJA JESSE LUIS DAVE PRATT JACKIE ESTRADA **VERONICA SERRANO RANNIE TORIBIO** LUIS NEGRETE **ROBERT TORRES CRYSTAL BARRIENTEZ** ANNA SOBERANES

**DOC Management DOC Management DOC Management** Damage Assessment Team Damage Assessment Team Damage Assessment Team Damage Assessment Team Storm Patrol Team **GIS** Analyst Call Center Call Center Call Center Logistics Logistics Logistics

ROAD DISTRICT 1:	WILLIAM VERMILYER
	DANIEL TORRES
	THOMAS NESBITT
	MANUEL SANCHEZ
	SCOTT MOSER
	ARTURO TOVAR
	JIM PETERSEN
	JOHN MARQUETTE
	MICHAEL SCARDINA

ROAD DISTRICT 2: ARTHUR GUDEA ANNA SOBERANES JAMES MACHADO STEVE SAGRERO PHIL AGUINAGA MARK THOMPSON ULISES CALVILLO ERIC JIMENEZ BENITO CHUCA AARON MOORE

ROAD DISTRICT 3: CARL DONLEY MELANIE SWAIN BRENNO BEFFA JOHN LECHEMINANT CARLOS PARTIDA ANTHONY ANDRADE JORGE GOMEZ

ROAD DISTRICT 4: DAVID GILLIS KATHRYN ROSSI CHRIS JOHNSON TRENT STEVENS JOSE MAGALLON DEVO GURLEY ROBERT LOPEZ ROGELIO RAMIREZ ANTONE MELLOW

TRAFFIC MAINTENANCE: ROBERT TORRES SEFARIN MORIN IVAN CURIEL GREG VALDEZ Road Maintenance Superintendent Maintenance Yard Clerk Asst. Road Maintenance Superintendent Senior Road Maintenance Worker Road Maintenance Worker

Road Maintenance Superintendent Maintenance Yard Clerk Asst. Road Maintenance Superintendent Senior Road Maintenance Worker Road Maintenance Worker

Road Maintenance Superintendent Maintenance Yard Clerk Senior Road Maintenance Worker Senior Road Maintenance Worker Road Maintenance Worker Road Maintenance Worker Road Maintenance Worker

Road Maintenance Superintendent Maintenance Yard Clerk Asst. Road Maintenance Superintendent Senior Road Maintenance Worker Sond Maintenance Worker Road Maintenance Worker Road Maintenance Worker Road Maintenance Worker Road Maintenance Worker

Traffic Maintenance Superintendent Traffic Maintenance Worker Traffic Maintenance Worker Traffic Maintenance Worker

BRIDGE CREW:	RAMON MARTINEZ CRYSTAL BARRIENTEZ BILLY TAYLOR JESUS MERCARDO STEVE PUGH EDDIE BARRAGON JOHNNY MAGDALENO RAUL CARBAJAL	Bridge Maintenance Superintendent Z Maintenance Yard Clerk Asst. Bridge Maintenance Superintendent Bridge Maintenance Worker Bridge Maintenance Worker Bridge Maintenance Worker Bridge Maintenance Worker Bridge Maintenance Worker
LITTER CREW:	MANUEL ROBLEDO MIKE GONZALEZ JUSTIN LIGHT	Litter Guard Litter Guard Litter Guard
TREE CREW:	GABINO VALLE HECTOR MENDOZA BLAS CHAVARRIA	Tree Trimmer Tree Trimmer Tree Trimmer
SANITATION CREW:	JESUS COVARRUBIAS	Sanitation Worker

# NARRATIVE

## **Introduction**

Resource Management Agency (RMA) Public Works Maintenance Section prepares the Monterey County Annual Road Maintenance Plan (Maintenance Plan). The Maintenance Plan provides a detailed description of the major maintenance activities to be performed on the County's transportation system and the funding expended in the fiscal year. The Maintenance Plan only captures thirteen (13) activities out of a total of twenty-six (26) due to shortage in personnel and budget constraints. Unfortunately storm events are not part of the Maintenance Plan since they cannot be predicted making it difficult to estimate the amount of damage and costs involved. Additionally, a comparison from previous years cannot be made since this will be the RMA's first year of collecting emergency storm damage data.

Monterey County was hit with several significant storm events this year due to El Niño winter storms. The first one took place on January 19, 2016, the second from March 5 and 6, 2016, and the third on March 11, 2016. These storms caused direct damages to our roadway in all four Supervisorial Districts. Over 300 calls came in to our Department of Operation Command (DOC) center. The calls varied from flooding, erosion, slope failure, sink holes, road damage, road closure, culvert cleaning, ditch cleaning, silt and debris removal, fallen trees and other challenges that our maintenance crew encounters during a storm. RMA Maintenance crew responded to approximately 200 road locations.

The first priority of work performed during and after the storms was to make it safe for motorists. There are few locations that require an immediate permanent fix due to the safety level of concern not to mention that it will require a lot of maintenance from our crews during a minor storm event. These locations need immediate attention and will be fixed permanently using the Job Order Contracting (JOC) program (See Attachment 1).

Unlike the Request for Services (RFS), which is part of the Maintenance Plan, storm damage needs to be a part of the Maintenance Plan in order for the maintenance section to plan versus reacting in the fiscal years ahead.

The March 2016 Storm Events caused damages in all Supervisorial Districts: with major damages to Supervisorial District 2 and Supervisorial District 5. As previously mentioned, on March 5, 6, 11, 2016 the RMA DOC received over 300 calls related to storm damages on County roads. All phone calls were distributed to our Supervisorial District Maintenance Superintendents. The Daylight and Nighttime Storm Patrol Teams and the Project Assessment Team were activated driving County roads during the storm events reporting to the DOC on road condition status and determining any road closures due to floods, debris, silt, trees, etc.

## **Recommendations**

The following are recommendations to consider in the use of the data presented in this report:

- Prioritize and develop planning efforts, policies, and programs related to storm damage.
- Design/engineering changes to ensure safety.
- Utilize data as a tool in pursuing funding opportunities.

## **Conclusion**

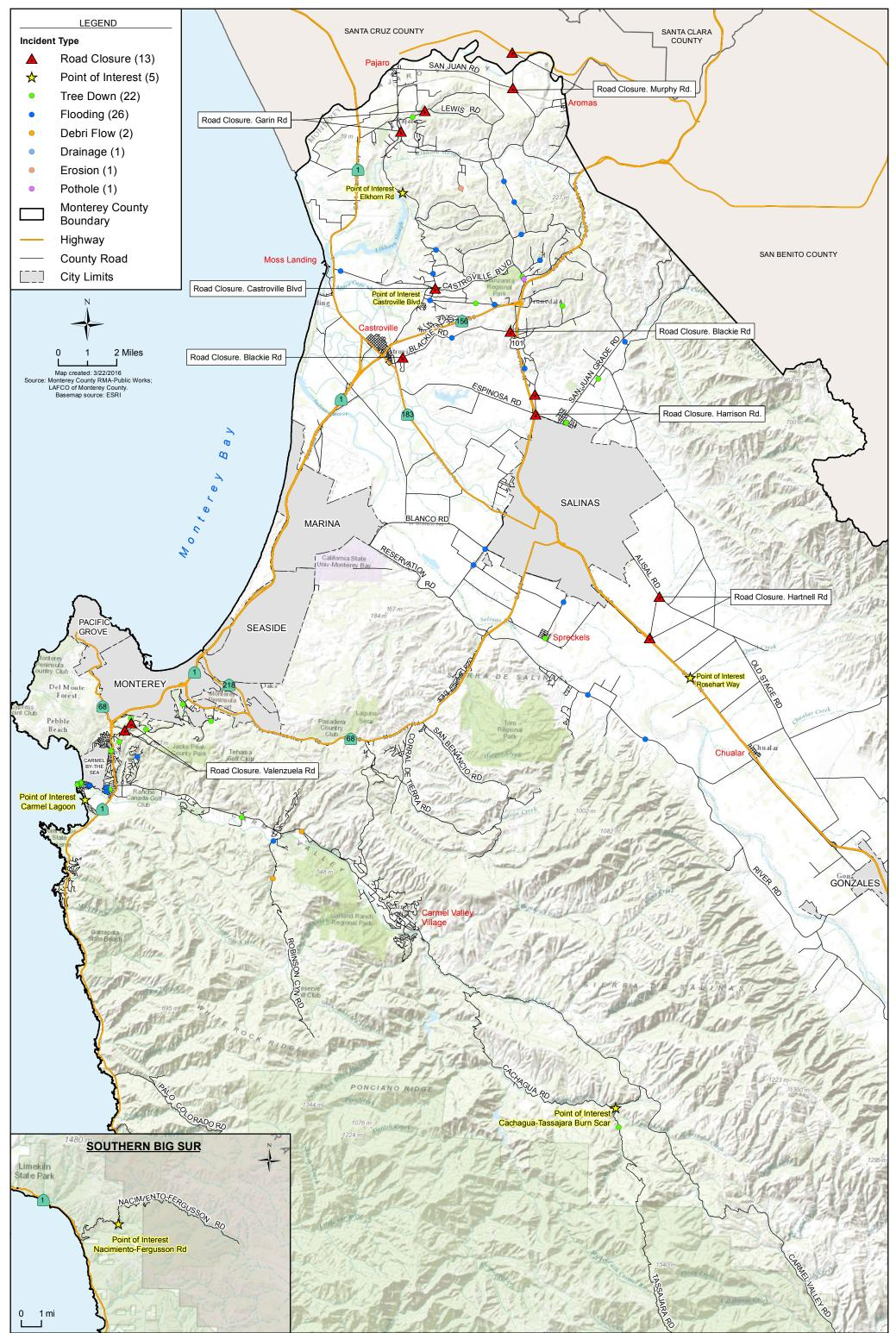
This Report provides a baseline to measure the damages and costs involved in emergency storm events when compared to regular maintenance activities performed on the County's transportation system through the Maintenance Plan. The data collected will assist the County in being able to take a proactive role in preparing for future storm events by asking for an annual augmentation to the maintenance budget. Additionally, the data collected will be a useful tool to improve infrastructure and project future demands.

The storm events have warranted dangerous conditions to the health and safety of people and property, therefore necessitating a permanent fix to the damages. RMA estimates that damages for the 2016 Winter Storm Events are approximately \$7,318,000 for a permanent fix, (See Attachment 2). This amount is subject to change as additional assessments are performed and damages are identified.

The County would need State and Federal assistance in order to cover the amount needed to permanently fix the damages caused by these storm events. This would be done by declaring a state of emergency for the County of Monterey.

# DEPARTMENT OPERATION CENTER MARCH 5, 2016 CALLS

## **WINTER STORM 03062016**



## ROAD CLOSED

HARTNELL RD. - Hwy.101 to Alisal Rd. FLOODING @ 04:15:00 MURPHY RD - Hwy. 129 and San Juan Rd. - FLOODING @ 13:33:00 CASTROVILLE BLVD. @ Elkhorn Rd. - 20:42:00 - TREE BLOCKING VALENZUELA RD. @ Aguajito Rd. - 20:44:00 - TREE BLOCKING GARIN ROAD - Lewis and Elkhorn Rd. -@ 22:03:00 - ROAD CLOSED - TREE BLOCKING BLACKIE ROAD - M.P 2.5-M.P.3.2 @ 23:38:00 - ROAD CLOSED - FLOODED HARRISON ROAD - Russell & Sala Rd. 23:24:00 - ROAD CLOED - FLOODED

## **ROADS REOPENED**

CACHAGUA RD. @ M.P. 1.0 - TREE BLOCKING ROAD @ 8:35:00 ROAD OPEN @ 09:14:00 MIDDLEFIELD RD. - Sturling Ave. to Lagunita Rd. - TREE BLOCKING ROAD @ 05:12:00 ROAD OPEN @ OLMSTEAD RD. - Mal Paso to Jack's Peak - TREE BLOCKING ROAD @ 08:45:00 ROAD OPEN @ 14:20 MERIDIAN RD. @ 16005 - 18:11:00 - ROAD OPEN @ 19:01:00 VIEJO ROAD @ Aguajito Rd. @ 17:46:00 - ROAD OPEN @ 18:43:00 1st ST. @ Hatton Ave. - 20:22:00 - Tree on vehicle - ROAD OPEN 22:19:00

## **ROADS OF INTEREST**

CACHAGUA-TASSAJARA BURN SCAR - ROADS OPEN - Checked @ 09:52:00 NAC. - FERG. RD. - ROAD OPEN - Checked @ 10:13:00 CASTROVILLE BLVD. @ Elkhorn Rd. - Drainage was clear @ 17:30:00 CARMEL LAGOON - Checked throughout event - Flowing/Open 15:30:00 VALLEY ROAD - Drainage open/flowing - 19:10:00 ELKHORN ROAD @ Kirby Park open/flowing - 19:10:00 ROSEHART Subdivision open/flowing @ 19:31:00 FLOODING

HARTNELL ROAD - Hwy. 101 to Alisal Rd. ROAD CLOSED RIVER RD. @ 668 - Crews pumping water @ 10:45:00 - ROAD OPEN RIVER ROAD @ Laguna - ROAD OPEN **OUTLOOK** @ 25275 - ROAD OPEN MAHER ROAD @ 1649 - ROAD OPEN ELKHORN @ Walker Valley Road - ROAD OPEN MONTE VERDE -14th/15th @ 17:01:00 ROAD OPEN 15th AVE. -@ Monte Verde @ 17:01:00 ROAD OPEN 15th AVE. -@ 2680 @ 17:01:00 ROAD OPEN ECHO VALLEY ROAD @ 102-140 @ 17:11:00 ROAD OPEN MAHER ROAD - 338 and Maher Court @ 17:13:00 ROAD OPEN RIO ROAD - Oliver Rd./Mission Fields Rd. @ 17:17:00 ROAD OPEN CRAZY HORSE CYN. RD.- SJGR and Old Stage @ 17:27:00 ROAD OPEN ELKHORN RD. - 2046 to Spring Point Rd. @ 17:29:00 ROAD OPEN ATHERTON RD. - 26048 and Travis Wy. @ 17:34:00 ROAD OPEN MERIDIAN ROAD @ Dyer Road @ 19:04:00 - ROAD OPEN MERIDIAN ROAD @ Omart Road @ 19:08:00 - ROAD OPEN DOLAN ROAD @ 1/4 E/O Hwy. 1 @ 19:30:00 ROAD OPEN LANGLEY CYN. RD. @ 760 @ 20:56:00 ROAD OPEN DAVIS ROAD N/O Hitchcock @ 22:27:00 - ROAD OPEN ROBINSON CYN. RD. @ 28092 @ 22:28:00 - ROAD OPEN HARKINS ROAD - C.L and Hunter Rd. @ 22:35:00 ROAD OPEN BLACKIE ROAD - Borromeo to Hwy. 183 - ROAD CLOSED RALPH LANE @ Assisi Way @ 23:42:00 - ROAD OPEN DAVIS ROAD @ Blanco Rd. @ 23:49:00 - ROAD OPEN

## DRAINAGE

HARPER CYN. RD. - 36/38 - Plugged Culvert -Low Flow @17:01:00

DEBRIS FLOW/ROCKS

**ROBINSON CYN. RD.** - Rocks removed from road @ 20:35:00 **ROAD OPEN SCARLETT ROAD** near CVR @ 225:18:00 Roacks removed - **ROAD OPEN** 

ERROSION

LIVE OAK ROAD @ 765 Shoulder errosion - Temp. repair @ 16:05:00

TREES
-------

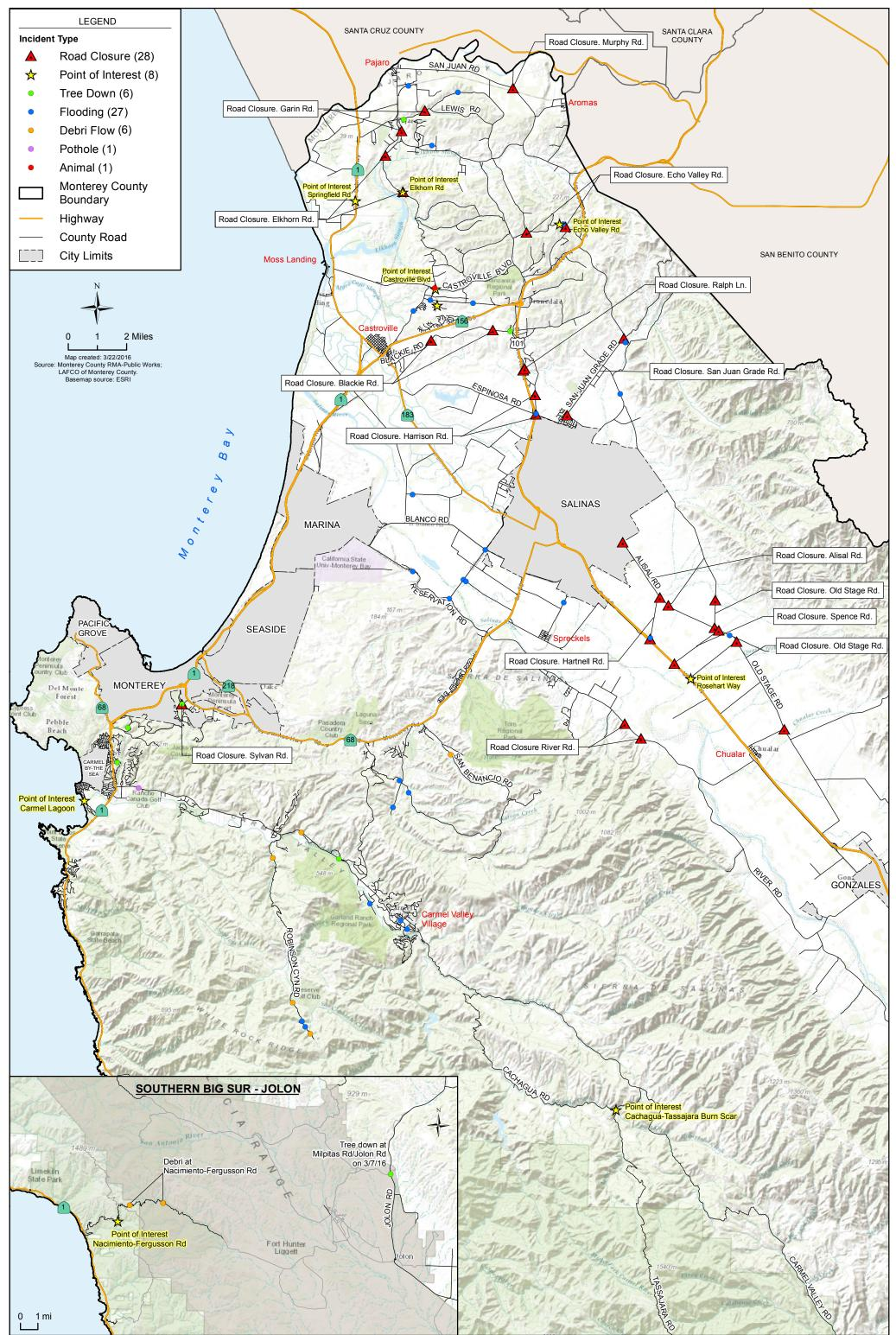
VALLEY WAY - REMOVED /RD. OPEN @ 07:45:00 MERIDIAN RD. @ Dver Rd. - REMOVED/RD. OPEN @ 03:59:00 SYLVAN RD. @ Svlvan Place - REMOVED/RD. OPEN @ 09:30:00 MIDDLEFIELD RD. - ROAD CLOSED @ 08:45:00 - REMOVED/RD. OPEN @ 11:42:00 HOLLY HILL DR. @ 8841 HH DR. - Leaning in phone line. REMOVED @ 10:08:00 SAN MIGUEL CYN. RD. @ 2333 SMC RD. - REMOVED/RD. OPEN @ 09:07:00 OLMSTEAD RD. - Mal Paso to Jack's Peak -REMOVED/ RD. OPEN @ 08:45:00 VIEJO ROAD @ 590 & Viejo Rd. - REMOVED/RD. OPEN - 13:01:00 BAY VIEW AVE. @ Ocean View - Tree Blocking Road - REMOVED/RD. OPEN MARTIN WAY @ Bay View Ave. - Limbs in road - REMOVED/RD. OPEN SCENIC ROAD @ Martin Road - Limb Hanig in Tree - REMOVED/RD. OPEN @ 16:03:00 VIEJO ROAD @ Aguajito Rd. @ 17:46:00 - ROAD CLOSED MERIDIAN RD. @ 16005 - 18:11:00 - REMOVED/RD. OPEN @ 19:01:00 TASSAJARA ROAD @ PARROT RANCH ROAD - 18:27:00 - No Status? 1st ST. @ Hatton Ave. - 20:22:00 -REMOVED/ROAD OPEN - Tree on vehicle CASTROVILLE BLVD. @ Elkhorn Rd. - 20:42:00 - ROAD CLOSED VALENZUELA RD. @ Aguajito Rd. - 20:44:00 - ROAD CLOSED CARMEL VALLEY RD. @ Schultie Rd. - 21:16:00 - TREE LEANING IN LINES LAZARRO DRIVE - 3445 @ 21:38:00 - Tree Limb Removed GARIN ROAD - Lewis and Elkhorn Rd. - ROAD CLOSED - TREE BLOCKING PENZANCE ROAD @ 43 - TREE LIMB @ 23:14:00 - ROAD OPEN HIGH MEADOWS ROAD @ Summit fld. Rd. @ 23:48:00 - ROAD OPEN

POTHOLES

SAN MIGUEL CYN. RD. @ Prunedale North - PATCHED @ 17:19:00 03/04/2016

# DEPARTMENT OPERATION CENTER MARCH 6, 2016 CALLS

## **WINTER STORM 03062016**



ROAD CLOSEDHARTNELL RD. - Hwy.101 to Alisal Rd.ROAD CLOSED/FLOODING - 04:15:00 - 03/05/2016MURPHY RD - Hwy. 129 and San Juan Rd. - ROAD CLOSED/FLOODING - 13:33:00 - 03/05/2016ALISAL RD. - C/L to Zabala - ROAD CLOSED/FLOODED - 10:45RALPH LANE - Assissi Way - Hwy. 101 - ROAD CLOSED/FLOODED - 00:30 - 03/05/2016ELKHORN ROAD - Kirby Park to Waugh Rd. - ROAD CLOSED/FLOODED - 23:34ECHO VALLEY ROAD - Tustin to Maher Road - ROAD CLOSED/FLOODED - 00:12SYLVAN ROAD - 1154 to 1244 - ROAD CLOSED/TREE - 01:19SAN JUAN GRADE ROAD - Sterling to Rogge - ROAD CLOSED/FLOODED - 01:28BLACKIE ROAD - Prunedale South to 15740 Blackie - ROAD CLOSE/FLOODED - 01:58GARIN ROAD - Lewis to Elkhorn - ROAD CLOSED/TREE - 02:14OLD STAGE ROAD - Alisal to San Jerardo - ROAD CLOSED/FLOODED - 02:45OLD STAGE ROAD - Chualar Rd. to Potter Rd. - ROAD CLOSED/FLOODED - 02:59SPENCE ROAD - Old Stage Road and Hwy. 101 - ROAD CLOSED/FLOODED - 03:39

**ROADS REOPENED** 

VALENZUELA RD. @ Aguajito Rd. - 20:44:00 - TREE BLOCKING - ROAD OPEN - 08:53 - 03/06/2016 GARIN ROAD - Lewis and Elkhorn Rd. - ROAD OPEN - TREE BLOCKING - 08:00:00 - 03/06/2016 BLACKIE ROAD - M.P 2.5-M.P.3.2 - ROAD OPEN - FLOODED - 21:50 - 03/06/2016 HARRISON ROAD - Russell & Sala Rd. - ROAD OPEN - 22:12:00 - 03/06/2016 CASTROVILLE BLVD. @ Elkhorn Rd. - 20:42:00 - ROAD OPEN - 09:30 - 03/06/2016 SAN MIGUEL CYN. RD. @ 1365 - ROAD OPEN - Need tree contractor to remove brush HARRISON ROAD - Russell and Sala - ROAD OPEN - 04:48 - 03/07/2016 RIVER ROAD - 620 to 640 - ROAD OPEN - 02:42 HIDDEN VALLEY ROAD @ 421 - ROAD OPEN - 07:33

### FLOODING

HARKINS ROAD - 5th and C/L - ROAD OPEN -21:58 **RESERVATION RD.** -Panziera and E. Garrison Rd. - ROAD OPEN - 22:17 MERIDIAN ROAD @ 15961 - ROAD OPEN - 22:21 CASTROVILLE BLVD. - H.S. and Los Ninos Pl. - ROAD OPEN -23:06 DAVIS ROAD @ Blanco Road - ROAD OPEN - 23:36 DAVIS ROAD @ Foster - River - ROAD OPEN - 23:50 **RESERVATION** E/O Davis Road - ROAD OPEN - 23:57 FOSTER ROAD near Davis Road - ROAD OPEN - 00:16 ECHO VALLEY ROAD - Tustin to Maher Road - ROAD CLOSED/FLOODED - 00:12 BORONDA ROAD @ E. Garza Rd. - ROAD OPEN - 00:23 VEGA ROAD @ 307 - ROAD OPEN - 00:49 CALERA CANYON ROAD @ 77 - ROAD OPEN - 01:13 ROBLEY ROAD @ 7 - ROAD OPEN - 01:20 CORRAL DE TIERRA - 268 - ROAD OPEN - 01:30 OLD STAGE ROAD @ 525 - ROAD OPEN - 01:35 ROBINSON CANYON ROAD - M.P. 6.6 -ROAD OPEN - 01:22 CRAZY HORSE RD. - SJGR and Old Stage Rd. - ROAD OPEN - 01:41 ROBINSON CANYON ROAD - M.P. 8.1 -ROAD OPEN - 01:22 SILL ROAD - Harrington and King Hall Road - ROAD OPEN - 02:07 MERIDIAN ROAD - Valley Road and Omart - ROAD OPEN - 02:09 Mc FADDEN - 1/4 Mile from Cooper - ROAD OPEN - 02:28 C.V.R. - Esquiline to Holman - ROAD OPEN - 02:29 OLD STAGE ROAD -Spence and Potter - ROAD OPEN - 02:43 VIA CONTENTA ROAD @ 26 - ROAD OPEN - 02:47 RIVER ROAD - 620 to 640 - ROAD OPEN - 02:42 C.V.R. - Loma Del Ray - ROAD OPEN - 05:39

## **DEBRIS FLOW/ROCKS**

C.V.R. @ Scarlett Rd. - ROCKS ON ROAD - ROAD OPEN - 22:04 ELKHORN ROAD - Kirby Park to Waugh Rd. - DEBRIS FLOW - ROAD CLOSED - 23:34 ROBINSON CANYON ROAD - M.P. 1 - Mud in Road - ROAD OPEN - 01:07 ROBINSON CANYON ROAD - M.P. 4.6 - Small Slide -ROAD OPEN - 01:22 ROBINSON CANYON ROAD - M.P. 6 - Small Slide -ROAD OPEN - 01:22 ROBINSON CANYON ROAD - M.P. 7.9 - Rocks in road -ROAD OPEN - 01:43 SAN BENANCIO ROAD - 134-149 - small slide - ROAD OPEN - 03:25

TREES
C.V.R. @ Mira Monte Rd ROAD OPEN - 21:48
VALENZUELA ROAD - ROAD OPEN - 23:04
FLANDERS DR. @ Whitmen Cir ROAD OPEN - 23:22
BLACKIE ROAD @ Berromeo Dr ROAD OPEN - 00:19
SYLVAN ROAD - 1115 to 1204 - ROAD CLOSED - 01:19 PG & E
GARIN ROAD - 2521 - ROAD CLOSED - 02:14
ELKHORN ROAD - 300' S/O Strawberry Rd ROAD OPEN - 06:45
HIDDEN VALLEY ROAD @345, 443 & 470 - ROAD OPEN - 06:55
SAN JUAN GRADE ROAD @1056 - ROAD CLOSED - 06:54

## POTHOLES

**C.V.R.** - E/B # 2 Lane, 1000' from Carmel Middle School - 01:38 **SAN JUAN GRADE ROAD** - Cornwall to Penzance - 07:01:00

### **ROADS OF INTEREST**

CACHAGUA-TASSAJARA BURN SCAR -NAC. - FERG. RD. -CASTROVILLE BLVD. @ Elkhorn Rd. - Flowing/Open - 10:10 CARMEL LAGOON - 3.53' - Flowing/Open @ 00:16:30 VALLEY ROAD - Flowing/Open - 10:20 ELKHORN ROAD - Waugh to Kirby Park - DEBRIS FLOW BLOCKING ROAD - 10:00 ROSEHART Subdivision - Flowing/Open - 22:56 SRINGFIELD RD. - Flowing/Open - 10:35 ECHO VALLEY RD. @ 596 - FLOODED - ROAD CLOSED - 00:12

ERROSION

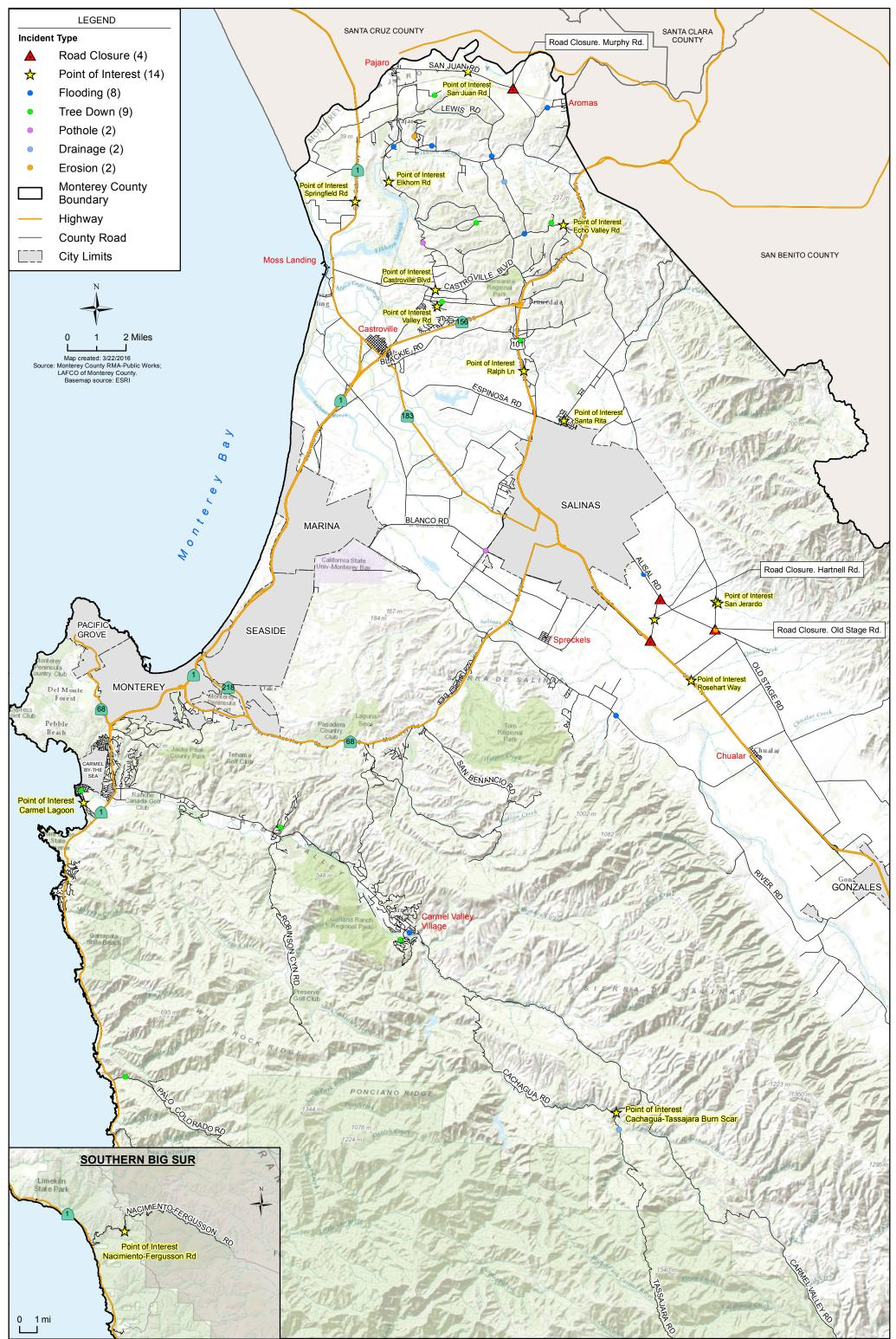
**RIVER ROAD** - 500' E/O Parker Rd - **Road Support Slope Failer** - 06:39

ANIMALS

ELKHORN @ Castroville Blvd. - 12 Bulls in road - 02:27

# DEPARTMENT OPERATION CENTER MARCH 11, 2016 CALLS

## WINTER STORM 03112016



HARTNELL ROAD - Hwy 101 to Alisal Road MURPHY ROAD - Hwy 129 to San Juan Road ALISAL ROAD @ Old Stage Road - ROAD CLOSED - EROSION - 13:52

### **ROADS REOPENED**

BUENA VISTA DEL RIO - Address 9 - ROAD OPEN - Tree Blocking - 13:20 CROSS ROAD at RESSE CIRCLE - ROAD OPEN - TREE - 13:50 VIA DEL SOL ROAD - Adress 1179 - ROAD OPEN - PG&E Notified - 10:38 TUCKER ROAD - Address 220 - ROAD OPEN - 16:18 HAYES ROAD - 5 Eucalyptus Trees - ROAD OPEN - TREE - 15:47 RIVER ROAD - Address 640 to Parker Road - Pumping Ponding on Shoulder - ROAD OPEN - 1747

#### FLOODING

ELKHORN ROAD 1/4 Mile S/O Fire Station - ROAD OPEN - 09:53 AROMAS ROAD - Address 250 to Kortwright Ln - ROAD OPEN - 10:12 ECHO VALLEY ROAD - Address 104 to Maher Road - ROAD OPEN - 10:29 SAN MIGUEL CY. RD. - ADDRESS 885 to Tarpey Rd. - ROAD OPEN - 11:04 ALISAL ROAD - Address 2150 - ROAD OPEN - 11:35 SILL ROAD - Harrington and King Hill Rd. - ROAD OPEN - 11:37 RIVER ROAD - Address 640 to Parker Road - Pumping Ponding on Shoulder - ROAD OPEN - 1747 C.V.R. - Esquiline and Holman Road - ROAD OPEN - 17:19

#### TREES

TIERRA GRANDE DRIVE - Blocking 1 Lane - ROAD OPEN - 07:50 MERIDIAN ROAD - Address 14869, private driveway - ROAD OPEN - 10:47 BUENA VISTA DEL RIO - Address 9 - ROAD OPEN - 11:17 PALO COLORADO ROAD - Address 36955 - Tree Leaning - ROAD OPEN - 10:07 VIA DEL SOL ROAD - Adress 1179 - ROAD OPEN - PG&E Notified - 10:38 HAYES ROAD - 5 Eucalyptus Trees - ROAD OPEN - 13:37 CROSS ROAD at RESSE CIRCLE - ROAD OPEN - PG&E Removed Line - 13:50 TUCKER ROAD - Address 220 - ROAD OPEN - 15:41 VALLEY VIEW - 16th Ave. - Hanger - ROAD OPEN - 15:47

#### POTHOLES

**ELKHORN ROAD** - Between Paradise and Hidden Valley Rd. - **PATCHED** - 11:07 **BLANCO ROAD** at Davis Road - NEED PATCHING - 14:24

### **ROADS OF INTEREST**

CACHAGUA-TASSAJARA BURN SCAR -NAC. - FERG. RD. -CASTROVILLE BLVD. @ Elkhorn Rd. -CARMEL LAGOON -ROSEHART Subdivision -RALPH LANE - ASSISI Way to HWY. 101 SANTA RITA - Rogge Rd. to Russell Rd. - Flowing/Open - 10:42 SAN JUAN ROAD - Address 1247 OLD STAGE ROAD @ Camp San Jerardo HARTNELL ROAD -VALLEY ROAD -ELKHORN ROAD -Waugh to Kirby Park -SRINGFIELD RD. -ECHO VALLEY RD. @ Address 596 CAMP SAN JERARDO - Flowing/Open - 11:32

#### DRAINAGE

TASSAJARA ROAD - Tree blocking drainage - No Damage - 08:26 MAHER ROAD - Address 291 - Ditch needs to be cleaned (Bad Farmer) - 15:52

### ERROSION

LAS LOMAS DRIVE - Address 137 - ROAD OPEN - 12:56 ALISAL ROAD @ Old Stage Road - ROAD CLOSED - 13:52 METZ ROAD - M.P. 9 - ROAD OPEN - 13:49

### ROAD CLOSED

HARTNELL ROAD - Hwy 101 to Alisal Road MURPHY ROAD - Hwy 129 to San Juan Road ALISAL ROAD @ Old Stage Road - ROAD CLOSED - EROSION - 13:52

### POTHOLES

BLANCO @ DAVIS: PATCHED @ 21:00

## TREES

MERIDIAN ROAD-TREE LIMB REMOVED @ 19:30 OUTLOOK DRIVE@CANADA-TREE MOVED TO SHOULDER@21:45 SALINAS RD@FRUITLAND-DEBRIS MOVED TO SHOULDER @21:45

## **ROADS OF INTEREST**

CACHAGUA-TASSAJARA BURN SCAR -NAC. - FERG. RD. -

CASTROVILLE BLVD. @ Elkhorn Rd. -CARMEL LAGOON -

**ROSEHART Subdivision** -

**RALPH LANE - ASSISI Way to HWY. 101** 

SANTA RITA - Rogge Rd. to Russell Rd.

SAN JUAN ROAD - Address 1247

OLD STAGE ROAD @ Camp San Jerardo

HARTNELL ROAD -

VALLEY ROAD -

ELKHORN ROAD -Waugh to Kirby Park -

SRINGFIELD RD. -

ECHO VALLEY RD. @ Address 596

# PHOTOS DOCUMENTATION BY INCIDENT DATE

























## **MILPITAS ROAD**









## AGUAJITO ROAD







## CACHAGUA ROAD



# **COAST ROAD**





# **CORRAL DE TIERRA ROAD**









# **FLANDERS DRIVE**









# GARRAPATOS ROAD









# LAGUNA ROAD

#### **VIEJO ROAD**









# **MT DEVON**



# **OLMSTED ROAD**









# PASEO DE VAQUERO



### SANTA FE STREET







## **RESERVATION ROAD**





## **ROBINSON CYN ROAD**





# **RIVER ROAD**









# **ROBLEY ROAD**









# TORO ROAD



### SPINDRIFT ROAD







# **VIEJO ROAD**



# **METZ ROAD**



### **VIERRA CYN ROAD**

### **GARIN ROAD**









# ALISAL ROAD









# ALISAL ROAD





# ALISAL ROAD









# SAN MIGUEL CANYON ROAD









# **ELKHORN ROAD**









# **BLANCO ROAD**









# ECHO VALLEY ROAD



# SPENCE ROAD @ OLD STAGE ROAD










# HARTNEL ROAD @ OLD STAGE ROAD









# **BLACKIE ROAD**



# HALL ROAD NEAR PINI ROAD









# ELKHORN ROAD @KIRBY ROAD









## PARADISE ROAD









#### MIDDLEFIELD ROAD

#### **BAY VIEW AVE**







## HARPER CANYON RD



# VALENZUELA ROAD







# CALLE DE QUIEN SABE



# CVR @ CANADA DRIVE







### **55 CVR AC BERM**



## SYLVAN ROAD AC BERM







#### **OCEAN AVE & RANDALL WAY**





#### HATTON AVE - SPRECKLES





# OLD STAGE ROAD @ SAN JERARDO ROAD DITCH CLEANING









#### CASTROVILLE BLVD DRAINAGE



#### 222 HALL ROAD CULVERT REPAIR








# LAS LOMAS DRIVE BETWEEN THOMAS DR & 1112 LAS LOMAS DRIVE









# LAURELES GRADE MP 1.1 (SOUTHBOUND LANE)



# **BLANCO ROAD AT ARMSTRONG ROAD**





# SILL ROAD AT HARRINGTON ROAD



















# JOB ORDER CONTRACTS IN PROCESS

JOC Projects In Process			
Project	Cos	ts	
Hall Road Slide Repair - Las Lomas	\$	85,000	
Calle Quien Sabe Drainage	\$	30,000	
Carmel Valley Road Storm Culvert Crossing Repair	\$	35,000	
Castroville Blvd. Drainage by High School	\$	10,000	
620 River Road Ditch	\$	80,000	
55 Carmel Valley Road AC Dike	\$	18,000	
Carmel Valley & Rio Vista Sink Hole	\$	41,000	
Sylvan & Manor Road Berm	\$	5,000	
61/63 Carmel Valley Road Berm	\$	5,000	
2741 Calle de la Cruz & Via Ribera	\$	35,000	
Old Stage Road - San Jerardo	\$	100,000	
Ocean Ave. & Randall Way Culvert	\$	35,000	
Hatton Ave Road Repair - Spreckels	\$	30,000	
555 River Road	\$	16,000	
620 River Road	\$	12,000	
596 Echo Valley Road	\$	387,000	
Alisal Road & Old Stage Road	\$	16,000	
Las Lomas Drive between Thomas Road & 1112 Las Lomas Drive	\$	150,000	
Hall Road	\$	350,000	
Laureles Grade Slope Repair	\$	400,000	
Total	\$	1,840,000	

#### **ATTACHMENT 1**

Support Contractors		
West Coast Arborist/Topes		\$ 10,000
Heavy Rental Equipment		\$ 15,000
Greenline (Susan Street Pump Station, Pajaro)		\$ 5,000
	Total	\$ 30,000

#### Total \$ 1,870,000

# TOTAL ESTIMATED COSTS

# Estimated Emergency Storm Damage Expenditures

Storm Response Teams Storm Patrol Teams/Emergency Assessment Tear Department Operation Command (DOC) Team	n	\$50,000
	Subtotal:	<u>\$50,000</u>
Supervisorial District Maintenance Crew		
		\$250,000
Job Order Contract (JOC) Projects	Subtotal:	<u>\$250,000</u>
		\$1,840,000
	Subtotal:	<u>\$1,840,000</u>
<b>Outside Contractors</b> West Coast Arborist/Topes Heavy Rental Equipment Greenline (Susan Street Pump Station, Pajaro)		\$10,000 \$15,000 \$5,000
	Subtotal:	<u>\$30,000</u>
	Grand Total:	<u>\$2,170,000</u>

# ESTIMATED PERMANENT RESTORATION COSTS

Minter Storms 2016 Damage Assessment for Dermanent Destaration				
Winter Storms 2016 Damage Assesment for Permanent Restoration	on T	<u> </u>		
Projects	-	Costs		
Hall Road Slide Repair - Las Lomas	\$	200,000		
Calle Quien Sabe Drainage	\$	30,000		
Carmel Valley Road Storm Culvert Crossing Repair	\$	35,000		
620 River road Ditch	\$	65,000		
Carmel Valley & Rio Vista Sink Hole	\$	41,000		
Old Stage Road - San Jerardo	\$	150,000		
Ocean Ave. & Randall Way Culvert	\$	35,000		
555 River Road	\$	80,000		
620 River Road	\$	12,000		
596 Echo Valley Road	\$	130,000		
Las Lomas Drive between Thomas Road & 1112 Las Lomas Drive	\$	500,000		
Hall Road Pipe Replacement	\$	250,000		
Spence Rd between Hwy 101 and Old stage Road	\$	950,000		
Hartnell Rd	\$	300,000		
Old Stage Rd between Spence Road and 0.2 miles north	\$	120,000		
Alisal Road between Old Stage Road to Hartnell Road	\$	1,000,000		
Elkhorn Rd @ MP 0.05, (0.1 to 0.7), (1.3 to 2.1), (3.0 to 3.15), (3.55 to 3.65) Road repai	\$	1,200,000		
Blanco @ Armstrong	\$	100,000		
Sill Road bottom from School ? From Harrington Rd down	\$	150,000		
Crazy Horse Canyon Road @ San Juan Grade Road pipes ?	\$	80,000		
Natividad Rd (from Herbert Road to Natividad Rd)	\$	75,000		
Cooper between Nashua Road to HWY 183	\$	400,000		
Foster Rd	\$	600,000		
Maher Rd - Castroville (Silt)	\$	65,000		
Metz Road (Wash Out)	\$	50,000		
Nacimiento Fergusson Road	\$	450,000		
Garrapatos Road	\$	250,000		
Total	\$7	7,318,000		

#### **ATTACHMENT 2**