MONTEREY COUNTY WATER RESOURCES AGENCY BOARD OF SUPERVISORS MCWRA ZONES 2Y, 2Z & 2B

Resolution No. 16	
A Resolution of the Board of Supervisors of the Monterey)
County Water Resources Agency levying assessments with)
no rate increases in Zones 2Y, 2Z, and 2B for FY 2016-17)
to pay costs associated with the Castroville Seawater)
Intrusion Project and the Salinas Valley Reclamation)
Project, pursuant to Ordinance No. 3635 and 3636)

WHEREAS, On October 6, 1992, the Board of Supervisors of the Monterey County ("Board") enacted Ordinance No. 3635, entitled "AN ORDINANCE OF THE MONTEREY COUNTY WATER RESOURCES AGENCY CONFIRMING APPROVAL OF THE CASTROVILLE IRRIGATION SYSTEM (A SEPARATE PROJECT WITHIN THE SALINAS VALLEY SEAWATER INTRUSION PROGRAM) FOR THE BENEFIT OF ZONES 2A AND 2B, ESTABLISHING ZONE 2B AS A BENEFIT ZONE FOR THE PROJECT, AND APPROVING ASSESSMENTS TO BE LEVIED IN ZONES 2Y, 2Z, AND 2B FOR SUCH PROJECT", and Ordinance No. 3636, entitled "AN ORDINANCE OF THE MONTEREY COUNTY WATER RESOURCES AGENCY CONFIRMING APPROVAL OF THE WASTEWATER RECLAMATION SYSTEM (A SEPARATE PROJECT WITHIN THE SALINAS VALLEY SEAWATER INTRUSION PROGRAM) FOR THE BENEFIT OF ZONES 2Y, 2Z, AND 2B, AND APPROVING ASSESSMENTS TO BE LEVIED IN ZONES 2Y AND 2Z, AND 2B FOR SUCH PROJECT"; and,

WHEREAS, in said ordinances, the Board authorized and directed the levy of assessments with no rate increase in Zones 2Y, 2Z, and 2B to pay for the projects now known as the Castroville Seawater Intrusion Project and the Salinas Valley Reclamation Project; and,

WHEREAS, the financing needs of the two projects require that assessments be levied in Zones 2Y, 2Z, and 2B in Fiscal Year 2015-16,

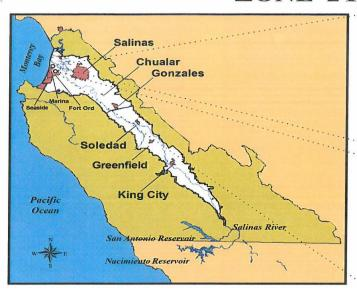
NOW, THEREFORE, BE IT RESOLVED that,

<u>Section 1. Levy of Assessments in Zones 2Y and 2Z.</u> Pursuant to MCWRA Ordinance Nos. 3635 and 3636, assessments for the fiscal year July 1, 2016, through June 30, 2017 are hereby levied on all property in the categories described below and located in Zones 2Y and 2Z of the Monterey County Water Resources Agency.

```
//
//
//
```

//

ZONE 2Y





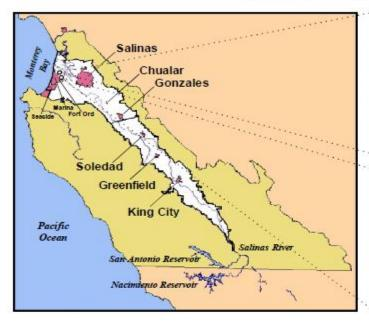


ZONE 2Y Assessments

Fiscal Year	2015-2016		2016-2017*	
Factor	Parcel Count	Charge Per Acre	Parcel Count	Charge Per Acre
Α	49,888	\$3.11	50,052	\$3.11
В	4,484	\$27.23	4,481	\$27.23
С	2,793	\$0.33	3,105	\$0.33
D	208	\$0.00	269	\$0.00
Н	1,099	\$1.35	1,114	\$1.35
Total **	58,472		59,021	

- A = Irriqated agricultural (North Valley), residential (1-4 units) B = Industrial, apartments (over 4 units), commercial, institutional C = Dry farm, grazing, vacant
- C = Dry larm, grazint, vacint
 D = River channels and lands subject to frequent flooding
 H = Irrigated agricultural (South Valley)
 * = Proposed charges
 ** = Includes multiple parcels

ZONE 2Z







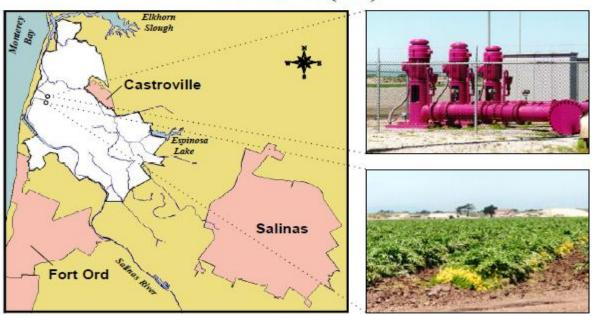
ZONE 2Z Assessments

Fiscal Year	2015-2016		2016-2017*	
Factor	Parcel Count	Charge Per Acre	Parcel Count	Charge Per Acre
Α	49,888	\$9.48	50,052	\$9.48
В	4,484	\$82.54	4,481	\$82.54
С	2,793	\$1.02	3,105	\$1.02
D	208	\$0.00	269	\$0.00
Н	1,099	\$4.23	1,114	\$4.23
Total **	58,472		59,021	

- A = Irrigated agricultural (North Valley), residential (1-4 units)
- B = Industrial, apartments (over 4 units), commercial, institutional
- C Dry farm, grazing, vacant
- D River channels and lands subject to frequent flooding
- H = Irrigated agricultural (South Valley)
- " = Proposed charges
- ** = Includes multiple parcels

Section 2. Levy of Assessments Zone 2B. Pursuant to MCWRA Ordinance Nos. 3635 and 3636, assessments for Fiscal Year July 1, 2016, through June 30, 2017 are hereby levied on all property in the categories described below and located in Zone 2B of the Monterey County Water Resources Agency.

ZONE 6 (2B)



ZONE 2B Assessments

Fiscal Year	2015-2016		2016-2017*	
Factor	Parcel Count	Charge Per Acre	Parcel Count	Charge Per Acre
Α	198	\$270.07	198	\$270.07
В		\$0.00		\$0.00
С		\$0.00		\$0.00
D		\$0.00		\$0.00
- 1		\$0.00		\$0.00
Total	198		198	

- A = Net irrigated agricultural (vicinity of Castroville) B = Industrial, apartments (over 4 units), commercial, institutional
- C = Dry farm, grazing, vacant
- D = River channels and lands subject to frequent flooding
- H = Irrigated agricultural (South Valley)
 *= Proposed charges

- <u>Section 3. North-south dividing line.</u> The dividing line between north valley and south valley, for the purpose of determining assessments for irrigated agricultural uses, generally follows the centerlines of Gloria Road, U.S. Highway 101, and Gonzales River Road, between the eastern and western boundaries of Zone 2A, and is more particularly described in Resolution No. 92-364, adopted by the Board of Supervisors on July 21, 1992. A map of the dividing line is on file in the office of the Clerk to the Board of Supervisors.
- <u>Section 4. Exclusions.</u> The assessments shall not apply to any property exempt by law from the payment of local assessments.
- <u>Section 5. Parcel list.</u> On or before August 1, 2016, the General Manager of the Agency shall furnish in writing to the County Auditor a description of each parcel of land within Zones 2Y, 2Z, and 2B upon which an assessment is to be levied and collected under this resolution for the fiscal year 2016-17 together with the amount of the assessment fixed on each parcel of land.
- <u>Section 6. Collection of assessments.</u> All county officers charged with the duty of collecting taxes shall collect MCWRA assessments with the regular tax payments to the county. The assessments shall be collected in the same form and manner as county taxes are collected, and shall be paid to the MCWRA.
- <u>Section 7. Lien on property.</u> The benefit assessments fixed herein shall be a lien on all property against which the assessments are imposed. Liens for the assessments shall be of the same force and effect as other liens for taxes, and their collection may be enforced by the same means as provided for the enforcement of liens for state and county taxes.
- <u>Section 8. Use of proceeds.</u> The assessments collected pursuant to this resolution shall be used exclusively to pay the costs of the Castroville Seawater Intrusion Project and the Salinas Valley Reclamation Project, including, but not limited to, the costs of planning, design, property acquisition, construction, operation and maintenance, and debt service.
- <u>Section 9. Certified copies.</u> The Secretary of the MCWRA shall deliver certified copies of this resolution to the Board of Supervisors of Monterey County and to the Auditor of Monterey County.
- <u>Section 10.</u> <u>Severability.</u> If any section, subsection, sentence, clause, or phrase of this resolution is for any reason held to be invalid, such decision shall not affect the validity of the remaining portions of this resolution. The Board of Supervisors hereby declares that it would have passed this resolution and each section, subsection, sentence, clause, and phrase thereof, irrespective of the fact that any one or more sections, subsections, sentences, clauses, or phrases be declared invalid.

//

//

//

//

PASSED AND ADOPTED upon Supervisor following vote, to wit:		
AYES:		
NOES:		
ABSENT:		
I, Gail T. Borkowski, Clerk of the Board of Supervisor copy of an original order of said Board of Supervisor		
Dated:		
	Gail T. Borkowski, Clerk of the Board of Super State of California.	rvisors, County of Monterey,
	By	
	Deputy	

//

//