

Monterey County Board of Supervisors

Board Order

168 W. Alisal Street, 1st Floor Salinas, CA 93901 831.755.5066 www.co.monterey.ca.us

A motion was made by Supervisor Chris Lopez, seconded by Supervisor Luis A. Alejo to Adopt Resolution No.19-137 to:

- a. Certify the Board considered the Negative Declaration previously adopted for the Combined Development Permit; and
- b. Approve an amendment to a previously approved Combined Development Permit (PLN150755) to allow the following modifications:
 - a. Relocation of the fire pit away from property line
 - b. Removal of the gate entrance in the fence along the creek side of the property
 - c. Revisions to the underground drainage plan which move the holding tanks away from the property line
 - d. Inclusion of additional evidence regarding ESHA (Finding 6, Evidence 'd')

Resolution includes findings and evidence, and;

Staff recommends approval subject to eighteen (18) conditions.

PASSED AND ADOPTED on this 7th day of May 2019, by the following vote, to wit:

AYES:

Supervisors Alejo, Lopez, Adams, Parker and Phillips

NOES:

None

ABSENT: None

I, Valerie Ralph, Clerk of the Board of Supervisors of the County of Monterey, State of California, hereby certify that the foregoing is a true copy of an original order of said Board of Supervisors duly made and entered in the minutes thereof of Minute Book 82 for the meeting May 7, 2019.

Dated: May 10, 2019

Legistar File ID No. RES 19-049

Agenda Item No. 12

Valerie Ralph, Clerk of the Board of Supervisors County of Monterey, State of California

Valerie Ralph, Clerk of the Board

RESOLUTION

Before the Board of Supervisors in and for the County of Monterey, State of California

In the matter of the application of:

RAVEN (PLN150755-AMD1)

RESOLUTION NO. 19-137

Resolution by the Monterey County Board of Supervisors to:

- 1) Consider a Negative Declaration adopted for the Combined Development Permit; and
- 2) Approve an amendment to a previously approved Combined Development Permit (PLN150755) to allow the following modifications:
 - a. Relocation of the fire pit away from property line
 - b. Removal of the gate entrance in the fence along the creek side of the property
 - c. Revisions to the underground drainage plan which move the holding tanks away from the property line
 - d. Inclusion of additional evidence regarding ESHA (Finding 6, Evidence 'd')

3213 Whitman Lane, Pebble Beach, Del Monte Forest Land Use Plan, Coastal Zone (APN: 008-401-010-000)

An Amendment to a previously approved Combined Development Permit (Raven application - PLN150755-AMD1) came on for a public hearing before the Monterey County Board of Supervisors on May 7, 2019. Having considered all the written and documentary evidence, the administrative record, the staff report, oral testimony, and other evidence presented, the Board of Supervisors finds and decides as follows:

FINDINGS

1. **FINDING: PROCESS** – The County has processed the subject application

(RMA-Planning File No. PLN150755-AMD1/Raven) for an amendment to Combined Development Permit ("Project") in compliance with all applicable procedural requirements.

EVIDENCE: a) On July 10, 2018, the Board of Supervisors heard the appeal of Ted

Muhs and Elizabeth McGinnis, Glen and Angela Charles, Richard and Kathleen Doerr, Charles and Helen Schwab, and Sally Lucas from the April 26, 2018 Zoning Administrator's approval of the Raven's application (PLN150755) for a Combined Development Permit. The Board denied the appeal, adopted a Negative Declaration for the project, and approved the Raven application. (Board of Supervisors' Resolution No. 18-215.). A Final Local Action Notice

(FLAN) (File No. 3-MCO-18-0969) was sent to California Coastal

Commission (CCC) staff on August 30, 2018. On September 21, 2018, CCC staff notified the County of Monterey and the applicant via mail of a pending appeal of the Raven application (CCC Appeal No. A-3-MCO-18-0061). Prior to the application being scheduled before the Coastal Commission on appeal, the applicant notified the County of their desire to modify certain portions of the project contested during the appeal including the placement of a fire pit, gate access to the canyon, and location of development near trees on neighboring properties.

- b) Monterey County staff notified the Coastal Commission staff and the FLAN was withdrawn and the appeal was subsequently closed by CCC staff. Withdrawal of the FLAN and removal of the appeal to the Coastal Commission does not rescind the Board of Supervisors' July 10, 2018 adoption of the Negative Declaration and approval of the Combined Development. Accordingly, applicant's request to modify the project comes before the Board of Supervisors as an amendment to the previously adopted Combined Development Permit. A new FLAN will be required to be sent to the Coastal Commission. Except as modified, the previously approved Combined Development Permit remains in effect.
- c) The application, project plans, and related support materials submitted by the project applicant to Monterey County RMA-Planning for the proposed development found in Project File Nos. PLN150755 and PLN150755-AMD1.
- 2. **FINDING:**

CONSISTENCY – The Project, as conditioned, is consistent with the applicable plans and policies which designate this area as appropriate for development.

EVIDENCE:

- During the course of review of this application, the project has been reviewed for consistency with the text, policies, and regulations in:
 - the 1982 Monterey County General Plan;
 - Del Monte Forest Land Use Plan;
 - Monterey County Coastal Implementation Plan Part 5;
 - Monterey County Zoning Ordinance (Title 20);

No conflicts were found to exist. The County finds that the project is consistent with the text, policies, and regulations in the applicable documents

- b) On July 10, 2018, the Board of Supervisors considered and approved the Raven application as follows:
 - 3) a Combined Development Permit consisting of:
 - a. Coastal Administrative Permit and Design Approval to allow the construction of a single family dwelling consisting of 2,306 square foot two story, 1,690 square foot basement and a 298 square foot garage;
 - b. Coastal Development Permit to allow development within 750 feet of an archaeological resource; and
 - c. Variance to exceed lot coverage by 3.9% (totaling 18.9%); and
 - d. Variance to exceed floor area ratio FAR by 5.3% (totaling 22.8%).

The following modifications have been added to the previously approved project:

- Revising the underground drainage plan to move the holding tanks away from the property line to avoid any tree root damage.
- Moving the proposed fire pit away from property line and into the back patio;
- Removing the gate originally in the fence line along the creek side of the property.;

The County has also added a Finding & Evidence related to development within 100 feet of ESHA. Except as modified by this amendment, the Combined Development Permit as approved on July 10, 2018 remains in effect.

- c) The property is located at 3213 Whitman Lane, Pebble Beach (Assessor's Parcel Number 008-401-010-000), Del Monte Forest (DMF) Land Use Plan (LUP), Coastal Zone. The parcel is zoned Low Density Residential, 1.5 acres per unit, with a Design Control zoning overlay (Coastal Zone) [LDR/1.5-D (CZ)]. Development of single-family dwellings and non-habitable accessory structures are identified as allowed uses pursuant to MCC Sections 20.14.040.A and F, subject to the granting of applicable coastal development permits. The Design Control zoning overlay requires the granting of a Design Approval for the proposed development (see Finding No. 2 below).
- d) The .262-acre (11,413 square feet) lot is a legal lot of record. (See Unconditional Certificate of Compliance (COC030103).)
- e) <u>No Violations:</u> The subject property is in compliance with all rules and regulations pertaining to zoning uses and applicable provisions of Title 20. There are no violations, so there are no outstanding zoning violation abatement costs. Monterey County RMA-Planning and RMA-Building Services records were reviewed, and the County is not aware of any violations existing on subject property.
- f) <u>History:</u> The approximately 0.262 acre parcel was the site of the former Pebble Beach golf course maintenance facility, but has since been cleared of all structures and other features (including underground storage tanks). The site was covered by a 2,700 square foot maintenance building, a lean-to shed, a concrete pad and asphalt concrete yard area. In addition, a fueling facility and underground storage tanks were also located in the central part of the yard. The fueling facility was inactive around October 2003 and staff has confirmed that the tanks were properly removed according to all County regulations in early 2004. Demolition activities and interim uses for materials and equipment stockpiling and storage have eliminated any sustainable habitat for native populations of plants or animals.
- g) <u>Pescadero Watershed</u>: The project is located on the edge of the Del Monte Forest Watershed Boundary, within an un-named watershed. Policy 77 of the Del Monte Forest Land Use Plan limits development of parcels within the applicable watersheds to a maximum site

coverage of 9,000 square feet, including both structural and impervious surface coverages. The intent of this policy is to reduce runoff into the waters of the Pacific Ocean surrounding the Del Monte Forest, specifically the Carmel Bay Area of Special Biological Significance (ASBS). Maximum coverage for the proposed project is 7,002 square feet (including covered patios, which is well under the maximum allowed). Although Variances are proposed, the structure meets all other site development standards (i.e., setbacks, height) within the LDR zoning district.

Monterey County Water Resources Agency and RMA-Environmental Services reviewed the submitted application materials, and applied conditions as necessary to ensure drainage or runoff design measures are implemented. Implementation of these conditions would ensure compliance with the stormwater policies of the Del Monte Forest Land Use Plan to provide on-site retention to prevent off-site discharge from storms. In addition, the storm drain on Whitman Lane is part of the Pebble Beach CSD storm drainage infrastructure. According the Water Resources, discharging to existing storm drain infrastructure is acceptable and does not conflict with any drainage law. WRA has accepted the proposed drainage plan.

- Cultural Resources. The project site is in an area identified in County records as having a high archaeological sensitivity, and is within 750 feet of known archaeological resources. A "Preliminary Archaeological Reconnaissance" was prepared by Archaeological Consulting for the project site to evaluate potential resources on or within the vicinity of the site, which could be impacted by the proposed residential development on the project site. At the time of the reconnaissance, the parcel contained the existing maintenance building, asphalt pavements, a small pesticide shed and piles of various plastic pipes, plywood, vehicles, etc. Some soil was visible in the center of the parcel where a fuel tank had been removed. None of the materials frequently associated with prehistoric cultural resources in this area were observed during the field reconnaissance. Based upon on the background research and field reconnaissance, it has been concluded that there is no surface evidence of potentially significant archaeological resources on the project parcel. Therefore, there is no evidence that any cultural resources would be disturbed, and the potential for inadvertent impacts to cultural resources is limited and will be controlled by application of the County's standard project condition (Condition No. 3) which requires the contractor to stop work if previously unidentified resources are discovered during construction.
- ESHA. Pursuant to Section 20.14.030 of Monterey County Code, a Coastal Development Permit is required for Development within 100 feet of mapped or field identified environmentally sensitive habitats (ESHA). Although approximately 90 feet from ESHA, an entitlement is required for the development. The purpose of setbacks from ESHA is for protection of sensitive resources and to avoid the degradation of otherwise healthy sensitive habitat. According to Patrick Regan's peer review of prior biological assessments, this

habitat (Stillwater Creek) is seriously disturbed and degraded. The project as designed will not impact the physical attributes or vegetation of the creek canyon and will not degrade the habitat value of the Stillwater creek and surrounding habitat. (See discussion in ESHA Finding #6)

- j) The application, plans, and supporting materials submitted by the project applicant to Monterey County RMA-Planning for the proposed development found in project files PLN150755 and PLN150755-AMD1.
- 3. **FINDING: SITE SUITABILITY** The site is physically suitable for the use proposed.
 - EVIDENCE: a) The project has been reviewed for site suitability by RMA-Planning, RMA-Public Works, RMA-Environmental Services, Pebble Beach Community Services District (Fire Protection District), and Monterey County Water Resources Agency. There has been no indication from these departments/agencies that the site is not suitable for the proposed development. Conditions recommended have been incorporated.
 - b) The following technical reports have been prepared:
 - Preliminary Biological Resource Reconnaissance (LIB160343), prepared by Zander Associates, Berkeley, CA, June 13, 2106;
 - Assessment of Resource Values Associated with Stillwater Creek & Adjoining Private Properties, prepared by Jeffrey B. Froke, Ph.D., Pebble Beach CA, dated October 26, 2016;
 - Updated Soil Sampling and Analysis Report, Former Pebble Beach Golf Course Maintenance Facility, Whitman Lane, Pebble Beach, prepared by D&M Consulting Engineers, Inc., dated October 20, 2003;
 - Preliminary Archaeological Assessment (LIB090296) prepared by Archaeological Consulting, Salinas, California, June 2, 2009;
 - Soil Engineering Investigation for Raven Residence at 3213 Whitman Lane, Pebble Beach (LIB160055), prepared by LandSet Engineers, Inc., Salinas, CA, dated January, 2016;
 - 2016 CBC Soil Engineering Investigation Update for Raven Residence, prepared by LandSet Engineers, Inc., Salinas, CA, dated September 27, 2017;
 - Peer Review of Project Impact Assessment by Frank Ono Consulting (LIB190086) prepared by Pat Regan, August 16, 2018;
 - Peer Review of Biological Assessments by M. Zander and J. Froke (LIB190087) prepared by Pat Regan, July 14, 2018

The above-mentioned technical reports by outside consultants indicate that there are no physical or environmental constraints that would indicate that the site is not suitable for the use proposed. County staff has independently reviewed these reports and concurs with their conclusions.

c) County staff reviewed the application materials and plans, as well as the County's GIS database, to verify that the proposed project on the subject site conforms to the applicable plans, and that the site is suitable for the proposed development.

4. **FINDING:**

HEALTH AND SAFETY - The establishment, maintenance, or operation of the project applied for will not under the circumstances of this particular case be detrimental to the health, safety, peace, morals, comfort, and general welfare of persons residing or working in the neighborhood of such proposed use, or be detrimental or injurious to property and improvements in the neighborhood or to the general welfare of the County.

EVIDENCE: a)

- The project was reviewed by the RMA Planning, Pebble Beach Community Services District, Public Works, RMA Environmental Services, Environmental Health Bureau, and Water Resources Agency. The respective agencies have recommended conditions, where appropriate, to ensure that the project will not have an adverse effect on the health, safety, and welfare of persons either residing or working in the neighborhood.
- b) Necessary public facilities are available for the single family dwelling. The property is and will be served by a public water system (California American Water) and an existing public sewer system (Pebble Beach Community Services District and Carmel Area Wastewater District). The Environmental Health Bureau did not impose any conditions for project approval

5. **FINDING:**

DESIGN – The design of the proposed project assures protection of the public viewshed, is consistent with neighborhood character, and assures visual integrity without imposing undue restrictions on private property.

EVIDENCE: a)

- The proposed project would re-develop an existing previously disturbed 0.262-acre (11,413 square foot) lot with a single-family dwelling with attached garage.
- b) The proposed project site and surrounding area are designated as a Design Control Combining District (D District), subject to Chapter 20.44 of Title 20 (Coastal Zoning Ordinance) of the Monterey County Code (MCC), which regulates the location, size, configuration, materials, and colors of structures and fences to assure the protection of the public viewshed and neighborhood character.
- c) Material and Color Finishes. The proposed exterior colors and materials are consistent with the residential setting and other dwelling units in the immediate vicinity. The primary colors and materials include tan stucco and natural wood doors and windows, copper accents, a metal gate and clay tile roofing materials. The second story is set back from the first story so as to prevent the feeling of a box-type structure. A variety of roof pitches help to soften the height of the structure. Exterior finishes include several openings along with shutters, stained wood beams, rafter tails and outriggers, which allow the structure to blend with the environment, blend with the residential character of the neighborhood, and is consistent with other dwellings in the neighborhood. The only exterior changes made to

- the original design include moving fire pit away from property line and removing the gate entrance to the creek.
- d) Visual Resources. The subject property is located in an area where the Local Coastal Program may require visual public access (Figure 3, Visual Resources, Del Monte Forest Land Use Plan). Portions of the Whitman Drive enclave are visible from Point Lobos Reserve at a distance of over three miles. However, the subject property is in the northernmost portion (rear) of the enclave and is fully shielded from Point Lobos by topography. The project site and the Whitman Drive enclave are also visible from Seventeen Mile Drive across the 15th fairway of the Pebble Beach Golf Course. At the closest point, the site is about 300 feet from Seventeen Mile Drive. That portion of Seventeen Mile Drive is two lanes with minimal shoulders. While there are clear views towards the site, there is ample screening along Seventeen Mile Drive, the 15th hole, and along the parcel itself to minimize the view of the project to the public. The proposed twostory structure is well below the existing trees on the property. The proposed home will also be subject to County lighting conditions to prevent light pollution and intrusion into the public viewshed. In addition to screening, due to the speed of traffic, and the length of the visible window to the project site, there is only a short duration that the project site is visible at all. The proposed development is consistent with Del Monte Forest Land Use Plan Policies 123 and 137, and will not block significant public views toward the ocean and will not adversely impact the public viewshed or scenic character in the project vicinity.

As sited and designed the proposed house will not have a significant visual impact on the area's scenic resources. Standard conditions of approval will require landscaping and exterior lighting plans. Approval of colors and materials have been approved as consistent. The proposed structure will only retain and enhance the public's visual access, and would be visually compatible with other structures in the site vicinity. As proposed, the project would not result in any visual impacts, and the project is consistent with the applicable visual resource and public access policies of the Del Monte Forest Land Use Plan

e) Review of Development Standards. The development standards for the LDR zoning district are identified in MCC Section 20.14.060. Required setbacks in the LDR district for main dwelling units are 30 feet (front), 20 feet (rear), and 20 feet (sides). As proposed, the structure meets or exceeds all required setbacks. Corresponding maximum structure height is 30 feet, proposed is 29.9 feet. A height verification condition of approval has been included (Condition #9). The Combined Development approved by the Board on July 10, 2018, included a variance allowing the project to exceed lot coverage and Floor Area Ratio (FAR), as the lot is substantially smaller than other lots within this Whitman enclave.

f) The project planner conducted a site inspections on August 17 and September 21, 2017 to verify that the proposed project on the subject parcel conforms to the applicable plans and MCC, and will not adversely impact the neighborhood character or scenic/visual resources.

6. **FINDING:**

ESHA - Policy 8 of the Del Monte Forest Land Use Plan states that "environmentally sensitive habitat areas be protected against any significant disruption of habitat values. Land uses and development adjacent to environmentally sensitive habitat areas shall be compatible with long-term maintenance of the habitat area, and such land use and development shall be sited and designed to prevent impacts that would significantly degrade the habitat areas."

EVIDENCE: a)

- A Biological Assessment was prepared by Zander and Associates in June 2016 for the applicant, to determine the potential impacts to any environmentally sensitive habitat which could be located on the project site. The Biological Assessment concluded there are no sensitive biological resources on the subject property. The history of use of the lot has eliminated any natural vegetation and wildlife habitat characteristics on the site. A single coast live oak along the westerly fence line was the only tree within the fenced perimeter of the lot.
- b) An additional Biological Assessment of Resource Values
 Associated with Stillwater Creek and Adjoining Private Properties
 prepared by Jeff Froke in October 2016, was submitted by the
 appellants' attorney. It confirms that Stillwater Creek is a riparian
 resource and qualifies as ESHA. The report purports no connection to
 the Raven project other than to reflect a collegial agreement between
 Mr. Zander and Mr. Froke to maintain a dialog regarding iota of the
 Stillwater Creek environment.
- At peer review of the Biological Assessments prepared by Michael Zander and Jeffrey Froke was submitted by Patrick Regan to the applicants on July 14, 2018. The report was submitted to the County in 2019 as part of this amendment Based on the review of the reports and survey of the area, it is clear that the assessment created by Mr. Zander considered the actual project site from a biological impacts perspective, and he rightly determined that no sensitive species or habitat would be directly impact by the development of the lot and that indirect impacts to surrounding properties would be less than significant as long as basic common conditions such as appropriate timed bird nest surveys, standard erosion control and other best management practices were applied.
- d) "In addition to environmentally sensitive habitat area policies that may apply, riparian plant communities shall be protected by establishing a setback/buffer of at least 100 feet as measured from the outer edge of riparian vegetation. The setback/buffer requirement may be reduced only if it is clearly demonstrated that a narrower setback/buffer is sufficient to protect riparian vegetation and associated wildlife values and other ecological functions" (Policy 23 Del Monte Forest Land Use Plan)). Stillwater Creek is classified by the United States Fish and Wildlife Service National Wetlands database by Classification code: R4SBA, which means it is a temporarily flowing riverine channel or

intermittent river-like system that occasionally floods. Although the creek is considered a wetland, which does qualify as ESHA, the reach of the actual delineable wetland is located only at the very bottom of the canyon. The canyon that Stillwater creek flows through is old enough and incised enough that the vegetation growing at the top and down each side is not dependent upon the stream flow for survival. The project home will be less than 100 feet when measured on a straight line from the structure to a point in midair over the canyon bottom where the wetland vegetation begins. The ground plane distance from the southwest corner of the house to the beginning of the daylighted creek "canal" and actual wetland plants begins to occur at 97 feet. However, Stillwater Creek is seriously disturbed and degraded The project as designed will not impact the physical attributes or vegetation of the creek canyon; and therefore, the narrower setback is sufficient.

7. **FINDING:**

CEQA (Negative Declaration) – The Board of Supervisors has considered the Negative Declaration previously adopted for the Combined Development Permit. The amendment to the Combined Development Permit consists of minor modifications as described above. These project modifications do not require major revisions of the Negative Declaration, as they do not involve new significant environmental effects or increase the severity of any previously identified potential environmental impacts. Additionally, there are no substantial changes in circumstances or new information of substantial importance, which was not known or could not have been known with reasonable diligence at the time of adoption of the Negative Declaration, that shows that the project would have one or more significant effects not discussed in the Negative Declaration or that show that potentially significant effects previously discussed would be substantially more severe than shown in the previous Negative Declaration.

EVIDENCE:

- a) Monterey County RMA-Planning prepared an Initial Study pursuant to CEQA. The Initial Study is on file in the offices of RMA-Planning and is hereby incorporated by reference (PLN150755).
- b) An Initial Study/ Draft Negative Declaration (ND) was prepared in accordance with CEQA and circulated for public review from March 16, 2018 to April 16, 2018. The Board of Supervisors adopted he Negative Declaration on July 10, 2018 prior to approving the Combined Development Permit (PLN150755).
- Moving the fire pit further from the property line and removing the gate altogether from the fence reduces any impacts already analyzed the Initial Study. Originally, both project components were closer to the canyon; and the gate could have potentially impacted canyon access. Moving the fire pit closer to the house also reduces the potential for nuisance from noise impacting the closest neighbors Adding the ESHA Finding merely clarifies and amplifies and does not change the conclusion of the Negative Declaration. Monterey County RMA-Planning, located at 1441 Schilling Place, 2nd Floor, Salinas, California, 93901, is the custodian of documents and other

materials that constitute the record of proceedings upon which the decision to adopt the mitigated negative declaration is based.

8. **FINDING:**

PUBLIC ACCESS – The project is in conformance with the public access and recreation policies of the Coastal Act (specifically Chapter 3 of the Coastal Act of 1976, commencing with Section 30200 of the Public Resources Code) and Local Coastal Program, and does not interfere with any form of historic public use or trust rights.

EVIDENCE: a)

- No access is required as part of the project as no substantial adverse impact on access, either individually or cumulatively, as described in Section 20.147.130 of the Monterey County Coastal Implementation Plan can be demonstrated.
- b) No evidence or documentation has been submitted or found showing the existence of historic public use or trust rights over this property.
- c) The subject property is not described as an area where the Local Coastal Program requires physical public access (Figure 8, Major Public Access and Recreational Facilities, in the Del Monte Forest Land Use Plan).
- d) The subject property is identified as an area where the Local Coastal Program may require visual public access (Figure 3, Visual Resources, Del Monte Forest Land Use Plan). See also Finding No. 2.
- e) The proposed development is consistent with Del Monte Forest Land Use Plan Policies 123 and 137, and will not block significant public views toward the ocean and will not adversely impact the public viewshed or scenic character in the project vicinity. As proposed, the project is consistent with applicable visual resource and public access policies in the Del Monte Forest Land Use Plan.
- f) The project planner completed site inspections on August 17, September 21, 2017, to verify that the proposed project would not impact public access. The project planner also reviewed plans and visual simulations of the proposed development to verify that the structures will not impact visual resources/access.
- g) The application, plans and supporting materials submitted by the project applicant to Monterey County RMA-Planning for the proposed development are found in Project Files PLN150755 and PLN150755-AMD1.

9. **FINDING:**

APPEALABILITY – The decision on this project may be appealed to the California Coastal Commission.

EVIDENCE:

a)

California Coastal Commission: Pursuant to Section 20.86.080.A of the Monterey County Zoning Ordinance (Title 20), the project is subject to appeal by/to the California Coastal Commission because it involves development between the sea and the first through public road paralleling the sea (State Route 1), and development that is permitted in the underlying zone as a conditional use.

DECISION

NOW, THEREFORE BE IT RESOLVED, based on the above findings and evidence, and the administrative record as a whole, that the Board of Supervisors does hereby:

- 1) Certify that the Board considered the Negative Declaration adopted for the Combined Development Permit; and
- 2) Approve an amendment to a previously approved Combined Development Permit (PLN150755) to allow the following modifications:
 - a. Relocation of the fire pit away from property line
 - b. Removal of the gate entrance in the fence along the creek side of the property
 - c. Revisions to the underground drainage plan which move the holding tanks away from the property line
- d. Inclusion of additional evidence regarding ESHA (Finding 6, Evidence 'd') In general conformance with the attached plans and subject to the conditions of approval, both being attached hereto and incorporated herein by reference. Except as modified herein, the previously approved Combined Development Permit remains in effect.

PASSED AND ADOPTED upon motion of Supervisor Lopez, seconded by Supervisor Alejo, and carried this 7th day of May, 2019, by the following vote to wit:

AYES: Supervisors Lopez, Alejo, Parker, Adams and Phillips

NOES: None ABSENT: None ABSTAIN: None

I, Valerie Ralph, Clerk of the Board of Supervisors of the County of Monterey, State of California, hereby certify that the foregoing is a true copy of an original order of said Board of Supervisors duly made and entered in the minutes thereof Minute Book 82 for the meeting on May 7, 2019.

Date: May 9, 2019

Legistar File Number: RES 19-049

Agenda Item No. 12

Valerie Ralph, Clerk of the Board of Supervisors

County of Monterey, State of California

Valerie Ralph, Clerk of the Board

Legistar File ID No. RES 19-049. Agenda Item No. 12

Monterey County RMA Planning

Conditions of Approval/Implementation Plan/Mitigation Monitoring and Reporting Plan

PLN150755-AMD1

1. PD001 - SPECIFIC USES ONLY

Responsible Department:

RMA-Planning

Condition/Mitigation Monitoring Measure: This amendment to a previously approved Combined development Permit (PLN150755) to allow the following modifications:

- a. Relocation of the fire pit away from property line
- b. Removal of the gate entrance in the fence along the creek side of the property
- c. Revisions to the underground drainage plan which move the holding tanks away from the property line
- d. Inclusion of additional evidence regarding ESHA (Finding 6, Evidence 'd')

The property is located at 3213 Whitman Lane, Pebble Beach, Del Monte Forest Land Use Plan, Coastal Zone (APN: 008-401-010-000) Del Monte Forest Land Use Plan. This permit was approved in accordance with County ordinances and land use regulations subject to the terms and conditions described in the project file. Neither the uses nor the construction allowed by this permit shall commence unless and until all of the conditions of this permit are met to the satisfaction of the Director of RMA -Any use or construction not in substantial conformance with the terms and Planning. conditions of this permit is a violation of County regulations and may result in modification or revocation of this permit and subsequent legal action. construction other than that specified by this permit is allowed unless additional permits are approved by the appropriate authorities. To the extent that the County has delegated any condition compliance or mitigation monitoring to the Monterey County Water Resources Agency, the Water Resources Agency shall provide all information requested by the County and the County shall bear ultimate responsibility to ensure that conditions and mitigation measures are properly fulfilled. (RMA Planning)

Compliance or Monitoring Action to be Performed: The Owner/Applicant shall adhere to conditions and uses specified in the permit on an ongoing basis unless otherwise stated.

Print Date: 4/26/2019 3:53:18PM Page 1 of 9

2. PD002 - NOTICE PERMIT APPROVAL

Responsible Department: RMA-Planning

Condition/Mitigation Monitoring Measure: The applicant shall record a Permit Approval Notice. This notice shall state:

"An Amendment (PLN150755-AMD1) to Combined Development Permit (Resolution Number 19-137) was approved by the Board of Supervisors for Assessor's Parcel Number 008-401-010-000 on May 7, 2019. The permit was granted subject to 18 conditions of approval which run with the land. A copy of the permit is on file with Monterey County RMA - Planning."

Proof of recordation of this notice shall be furnished to the Director of RMA - Planning prior to issuance of grading and building permits, Certificates of Compliance, or commencement of use, whichever occurs first and as applicable. (RMA - Planning)

Compliance or Monitoring Action to be Performed: Prior to the issuance of grading and building permits, certificates of compliance, or commencement of use, whichever occurs first and as applicable, the Owner/Applicant shall provide proof of recordation of this notice to the RMA - Planning.

3. PD003(A) - CULTURAL RESOURCES NEGATIVE ARCHAEOLOGICAL REPORT

Responsible Department:

RMA-Planning

Condition/Mitigation Monitoring Measure:

during the course of construction, cultural, archaeological, historical paleontological resources are uncovered at the site (surface or subsurface resources) work shall be halted immediately within 50 meters (165 feet) of the find until a qualified professional archaeologist can evaluate it. Monterey County RMA - Planning and a archaeologist (i.e., archaeologist registered with the qualified an Professional Archaeologists) shall be immediately contacted by the responsible individual present on-site. When contacted, the project planner and the archaeologist shall immediately visit the site to determine the extent of the resources and to develop proper mitigation measures required for recovery. (RMA - Planning)

Compliance or Monitoring Action to be Performed: The Owner/Applicant shall adhere to this condition on an on-going basis.

Prior to the issuance of grading or building permits and/or prior to the recordation of the final/parcel map, whichever occurs first, the Owner/Applicant shall include requirements of this condition as a note on all grading and building plans. The note shall state "Stop work within 50 meters (165 feet) of uncovered resource and contact Monterey County RMA - Planning and a qualified archaeologist immediately if cultural, archaeological, historical or paleontological resources are uncovered."

When contacted, the project planner and the archaeologist shall immediately visit the site to determine the extent of the resources and to develop proper mitigation measures required for the discovery.

Print Date: 4/26/2019 3:53:18PM Page 2 of 9

4. PD006(A) - CONDITION COMPLIANCE FEE

Responsible Department: RMA-Planning

Condition/Mitigation Monitoring Measure:

The Owner/Applicant shall pay the Condition Compliance fee, as set forth in the fee schedule adopted by the Board of Supervisors, for the staff time required to satisfy conditions of approval. The fee in effect at the time of payment shall be paid prior to clearing any conditions of approval.

Compliance or Monitoring Action to be Performed: Prior to clearance of conditions, the Owner/Applicant shall pay the Condition Compliance fee, as set forth in the fee schedule adopted by the Board of Supervisors.

5. CC01 INDEMNIFICATION AGREEMENT

Responsible Department:

County Counsel-Risk Management

Condition/Mitigation Monitoring Measure:

The property owner agrees as a condition and in consideration of approval of this discretionary development permit that it will, pursuant to agreement and/or statutory provisions as applicable, including but not limited to Government Code Section 66474.9, defend, indemnify and hold harmless the County of Monterey or its agents, officers and employees from any claim, action or proceeding against the County or its agents, officers or employees to attack, set aside, void or annul this approval, which action is brought within the time period provided for under law, including but not limited to, Government Code Section 66499.37, as applicable. The property owner will reimburse the County for any court costs and attorney's fees which the County may be required by a court to pay as a result of such action. The County may, at its sole discretion, participate in the defense of such action; but such participation shall not relieve applicant of his/her/its obligations under this condition. An agreement to this effect shall be recorded upon demand of County Counsel or concurrent with the issuance of building permits, use of property, filing of the final map, recordation of the certificates of compliance whichever occurs first and as applicable. The County shall promptly notify the property owner of any such claim, action or proceeding and the County shall cooperate fully in the defense thereof. If the County fails to promptly notify the property owner of any such claim, action or proceeding or fails to cooperate fully in the defense thereof, the property owner shall not thereafter be responsible to defend, indemnify or hold the County harmless. (County Counsel-Risk Management)

Compliance or Monitoring Action to be Performed:

Upon demand of County Counsel or concurrent with the issuance of building permits, use of the property, recording of the final/parcel map, or recordation of Certificates of Compliance, whichever occurs first and as applicable, the Owner/Applicant shall submit a signed and notarized Indemnification Agreement to the Office of County Counsel-Risk Management for review and signature by the County.

Proof of recordation of the Indemnification Agreement, as outlined, shall be submitted to the Office of County Counsel-Risk Management

Print Date: 4/26/2019 3:53:18PM Page 3 of 9

6. PD012(D) - LANDSCAPE PLAN & MAINTENANCE (MPWMD-SFD ONLY)

Responsible Department:

RMA-Planning

Condition/Mitigation Monitoring Measure:

The site shall be landscaped. Prior to the issuance of building permits, three (3) copies of a landscaping plan shall be submitted to the Director of RMA - Planning . A landscape plan review fee is required for this project. Fees shall be paid at the time of landscape plan submittal. The landscaping plan shall be in sufficient detail to identify the location, species, and size of the proposed landscaping materials and shall include an irrigation plan. The plan shall be accompanied by a nursery or contractor's estimate of the cost of installation of the plan. Before occupancy, landscaping shall be either installed or a certificate of deposit or other form of surety made payable to Monterey County for that cost estimate shall be submitted to the Monterey County RMA - Planning. All landscaped areas and fences shall be continuously maintained by the applicant; all plant material shall be continuously maintained in a litter-free, weed-free, healthy, growing condition. (RMA - Planning)

Compliance or Monitoring Action to be Performed:

Prior to issuance building permits, Owner/Applicant/Licensed the Landscape Contractor/Licensed Landscape Architect shall submit landscape contractor's estimate to RMA - Planning for review and approval. Landscaping plans shall include the recommendations from the Forest Management Plan or Biological Survey as applicable. All landscape plans shall be signed and stamped by licensed professional under the following statement, "I certify that this landscaping and irrigation plan complies with all Monterey County landscaping requirements including use of native, drought-tolerant, non-invasive species; limited turf; and low-flow, water conserving irrigation fixtures."

Prior to issuance of building permits, the Owner/Applicant/Licensed Landscape Contractor/Licensed Landscape Architect shall submit one (1) set landscape plans of approved by RMA-Planning, a Maximum Applied Water Allowance (MAWA) calculation, and a completed "Residential Water Release Form and Water Permit Application" to the Monterey Peninsula Water Management District for review and approval.

Prior to issuance of building permits, the Owner/Applicant/Licensed Landscape Contractor/ shall submit an approved water permit from the MPWMD to RMA-Building Services.

Prior to occupancy, the Owner/Applicant/Licensed Landscape Contractor/Licensed Landscape Architect shall ensure that the landscaping shall be either installed or a certificate of deposit or other form of surety made payable to Monterey County for that cost estimate shall be submitted to Monterey County RMA - Planning.

On an on-going basis, all landscaped areas and fences shall be continuously maintained by the Owner/Applicant; all plant material shall be continuously maintained in a litter-free, weed-free, healthy, growing condition.

Print Date: 4/26/2019 3:53:18PM Page 4 of 9

7. PD014(A) - LIGHTING - EXTERIOR LIGHTING PLAN

Responsible Department:

RMA-Planning

Condition/Mitigation Monitoring Measure:

All exterior lighting shall be unobtrusive, down-lit, harmonious with the local area, and constructed or located so that only the intended area is illuminated and off-site glare is fully controlled. The lighting source shall be shielded and recessed into the fixture. The applicant shall submit three (3) copies of an exterior lighting plan which shall indicate the location, type, and wattage of all light fixtures and include catalog sheets The lighting shall comply with the requirements of the California for each fixture. Energy Code set forth in California Code of Regulations Title 24 Part 6. lighting plan shall be subject to approval by the Director of RMA - Planning, prior to the issuance of building permits.

(RMA - Planning)

Compliance or Monitoring **Action to be Performed:**

Prior to the issuance of building permits, the Owner/Applicant shall submit three copies of the lighting plans to RMA - Planning for review and approval. Approved lighting plans shall be incorporated into final building plans.

Prior to final/occupancy, the Owner/Applicant/Contractor shall submit written photographic evidence demonstrating that the lighting has been installed according to the approved plan.

On an on-going basis, the Owner/Applicant shall ensure that the lighting is installed and maintained in accordance with the approved plan.

8. PD041 - HEIGHT VERIFICATION

Responsible Department: RMA-Planning

Condition/Mitigation Monitoring Measure:

The applicant shall have a benchmark placed upon the property and identify the The benchmark shall remain visible on-site until benchmark on the building plans. final building inspection. The applicant shall provide evidence from a licensed civil engineer or surveyor to the Director of RMA - Building Services for review and approval, that the height of the structure(s) from the benchmark is consistent with what was approved on the building permit associated with this project. (RMA -Planning and RMA - Building Services)

Compliance or Monitoring Action to be Performed:

Prior to the issuance of grading or building permits, the Owner/Applicant shall have a benchmark placed upon the property and identify the benchmark on the building plans. The benchmark shall remain visible onsite until final building inspection.

Prior to the foundation pre-pour inspection, the Owner/Applicant shall provide evidence from a licensed civil engineer or surveyor, to the Director of RMA- Building Services for review and approval, that the height of first finished floor from the benchmark is consistent with what was approved on the building permit.

Prior to the final inspection, the Owner/Applicant/Engineer shall provide evidence from a licensed civil engineer or surveyor, to the Director of RMA- Building Services for review and approval, that the height of the structure(s) from the benchmark is consistent with what was approved on the building permit.

Print Date: 4/26/2019 3:53:18PM Page 5 of 9

9. PD050 - RAPTOR/MIGRATORY BIRD NESTING

Responsible Department: RMA-Planning

Condition/Mitigation Monitoring Measure:

Any tree removal activity that occurs during the typical bird nesting season (February 22-August 1), the County of Monterey shall require that the project applicant retain a County qualified biologist to perform a nest survey in order to determine if any active raptor or migratory bird nests occur within the project site or within 300 feet of proposed tree removal activity. During the typical nesting season, the survey shall be conducted no more than 30 days prior to ground disturbance or tree removal. If nesting birds are found on the project site, an appropriate buffer plan shall be established by the project biologist. (RMA - Planning)

Compliance or Monitoring Action to be Performed:

No more than 30 days prior to ground disturbance or tree removal, the Owner/Applicant/Tree Removal Contractor shall submit to RMA-Planning a nest survey prepare by a County qualified biologist to determine if any active raptor or migratory bird nests occur within the project site or immediate vicinity.

10. EROSION CONTROL PLAN:

Responsible Department: Environmental Services

Condition/Mitigation
Monitoring Measure:

The applicant shall submit an erosion control plan in conformance with the requirements of Monterey County Code Chapter 16.12. The erosion control plan shall include a construction entrance, concrete washout, stockpile area(s), material storage area(s), portable sanitation facilities and waste collection area(s), as applicable. (RMA

– Environmental Services)

Compliance or Monitoring Action to be Performed:

Prior to issuance of any grading or building permits, the applicant shall submit an erosion control plan to RMA-Environmental Services for review and approval.

11. GEOTECHNICAL CERTIFICATION

Responsible Department: Environmental Services

Condition/Mitigation Monitoring Measure: The applicant shall provide certification from a licensed practitioner that all development has been constructed in accordance with the recommendations in the project Soil Engineering Investigation. (RMA- Environmental Services)

Compliance or Monitoring Action to be Performed:

Prior to final inspection, the owner/applicant shall provide RMA-Environmental Services a letter from a licensed practitioner.

Print Date: 4/26/2019 3:53:18PM Page 6 of 9

12. GRADING PLAN

Responsible Department: Environmental Services

Condition/Mitigation Monitoring Measure:

The applicant shall submit a grading plan incorporating the recommendations in the project Soil Engineering Investigation prepared by LandSet Engineers, Inc. The grading plan shall also address the requirements of Monterey County Code Chapter 16.08, and the geotechnical inspection schedule shall be included on the plan. The applicant shall provide certification from the licensed practitioner that the grading plan incorporates their geotechnical recommendations. (RMA-Environmental Services)

Compliance or Monitoring Action to be Performed: Prior to issuance of any grading or building permits, the applicant shall submit a grading plan to RMA-Environmental Services for review and approval.

Prior to issuance of any grading or building permits, the applicant shall submit certification from a licensed practitioner that they have reviewed the grading plan for conformance with the geotechnical recommendations.

13. INSPECTION-DURING ACTIVE CONSTRUCTION

Responsible Department: Environmental Services

Condition/Mitigation Monitoring Measure:

The applicant shall schedule an inspection with RMA-Environmental Services to inspect drainage device installation, review the maintenance and effectiveness of BMPs installed, and to verify that pollutants of concern are not discharged from the site. At the time of the inspection, the applicant shall provide certification that all necessary geotechnical inspections have been completed to that point. This inspection requirement shall be noted on the Erosion Control Plan. (RMA – Environmental Services)

Compliance or Monitoring Action to be Performed: During construction, the applicant shall schedule an inspection with RMA-Environmental Services

14. INSPECTION-FOLLOWING ACTIVE CONSTRUCTION

Responsible Department: Environmental Services

Condition/Mitigation
Monitoring Measure:

The applicant shall schedule an inspection with RMA-Environmental Services to ensure all disturbed areas have been stabilized and all temporary erosion and sediment control measures that are no longer needed have been removed. This inspection requirement shall be noted on the Erosion Control Plan. (RMA – Environmental Services)

Compliance or Monitoring Action to be Performed: Prior to final inspection, the owner/applicant shall schedule an inspection with RMA-Environmental Services.

Print Date: 4/26/2019 3:53:18PM Page 7 of 9

15. INSPECTION-PRIOR TO LAND DISTURBANCE

Responsible Department: Environmental Services

Condition/Mitigation Monitoring Measure:

The applicant shall schedule an inspection with RMA-Environmental Services to ensure all necessary sediment controls are in place and the project is compliant with Monterey County regulations. This inspection requirement shall be noted on the Erosion Control Plan. (RMA – Environmental Services)

Compliance or Monitoring Action to be Performed: Prior to commencement of any land disturbance, the owner/applicant shall schedule an inspection with RMA-Environmental Services.

16. PW0044 - CONSTRUCTION MANAGEMENT PLAN

Responsible Department: RMA-Public Works

Condition/Mitigation Monitoring Measure: The applicant shall submit a Construction Management Plan (CMP) to the RMA-Planning

Department and the Department of Public Works for review and approval. The CMP shall include

measures to minimize traffic impacts during the construction/grading phase of the project and

shall provide the following information:

Duration of the construction, hours of operation, an estimate of the number of truck trips that will

be generated, truck routes, number of construction workers, parking areas for both equipment and

workers, and locations of truck staging areas. Approved measures included in the CMP shall be

implemented by the applicant during the Construction/grading phase of the project.

Compliance or Monitoring Action to be Performed: 1. Prior to issuance of the Grading Permit or Building Permit Owner/Applicant/ Contractor shall prepare a CMP and shall submit the CMP to the RMA-Planning Department and the

Department of Public Works for review and approval.

2. On-going through construction phases Owner/Applicant/Contractor shall implement the approved measures during the construction/grading phase of the project.

17. WR008 - STORMWATER DETENTION

Responsible Department: Environmental Services

Condition/Mitigation Monitoring Measure: The applicant shall provide a drainage plan, prepared by a registered civil engineer, addressing on-site and off-site impacts. The plan shall include detention facilities to mitigate the impact of impervious surface stormwater runoff. Supporting calculations and construction details shall also be provided. Drainage improvements shall be constructed in accordance with plans approved by the Water Resources Agency. (Water Resources Agency)

Compliance or Monitoring Action to be Performed:

1150755-AMD1

Prior to issuance of any construction permit, the owner/applicant shall submit a drainage plan with the construction permit application.

The Building Services Department will route a plan set to the Water Resources Agency for review and approval.

18. WR010 - COMPLETION CERTIFICATION

Responsible Department: Environmental Services

Condition/Mitigation The applicant shall provide certification from a registered civil engineer or licensed contractor that stormwater detention facilities have been constructed in accordance

with the approved drainage plan. (Water Resources Agency)

Compliance or Monitoring Action to be Performed: Prior to final inspection, the owner/applicant shall submit a letter to the Water

Resources Agency prepared by a registered civil engineer or licensed contractor.

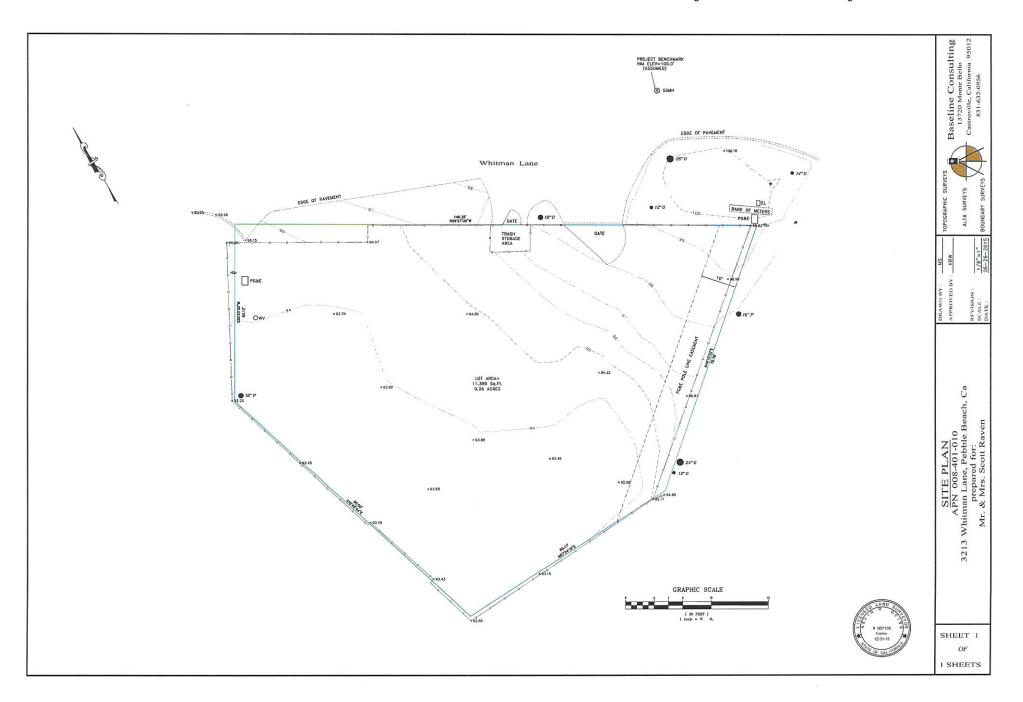
I150755-AMD1

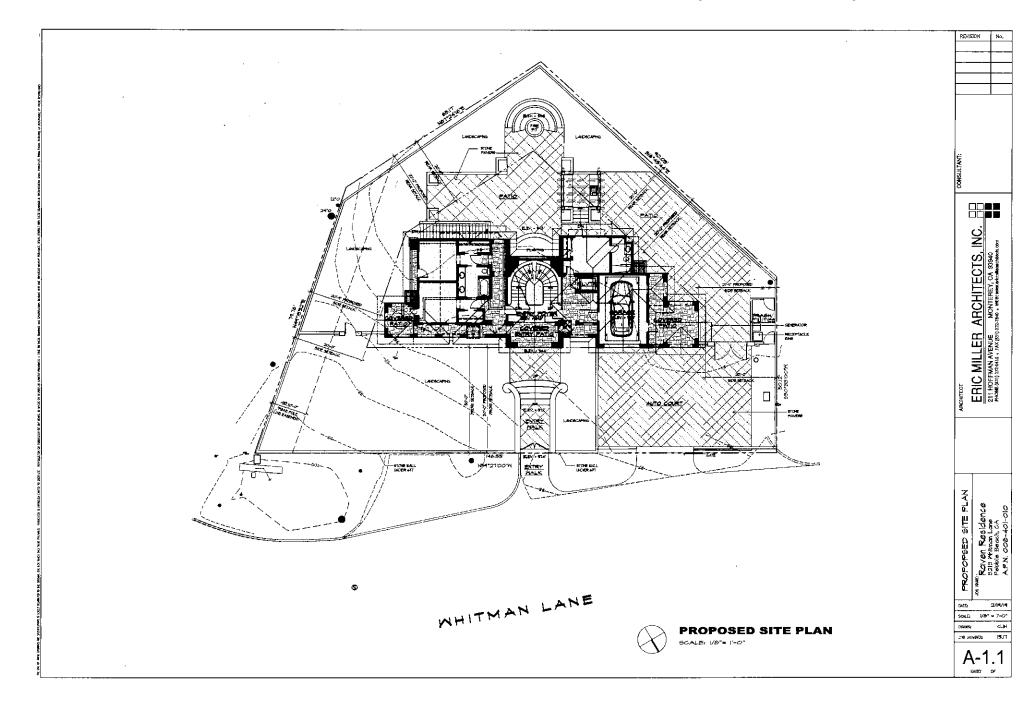
Print Date: 4/26/2019 3:53:18PM Page 9 of 9

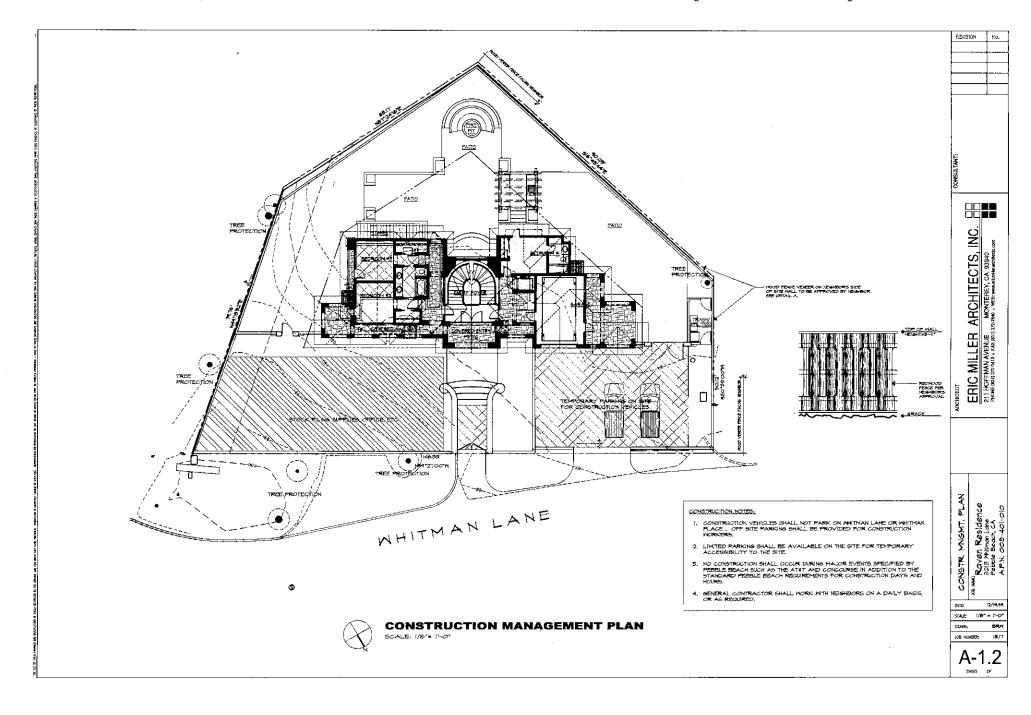
RAVEN RESIDENCE

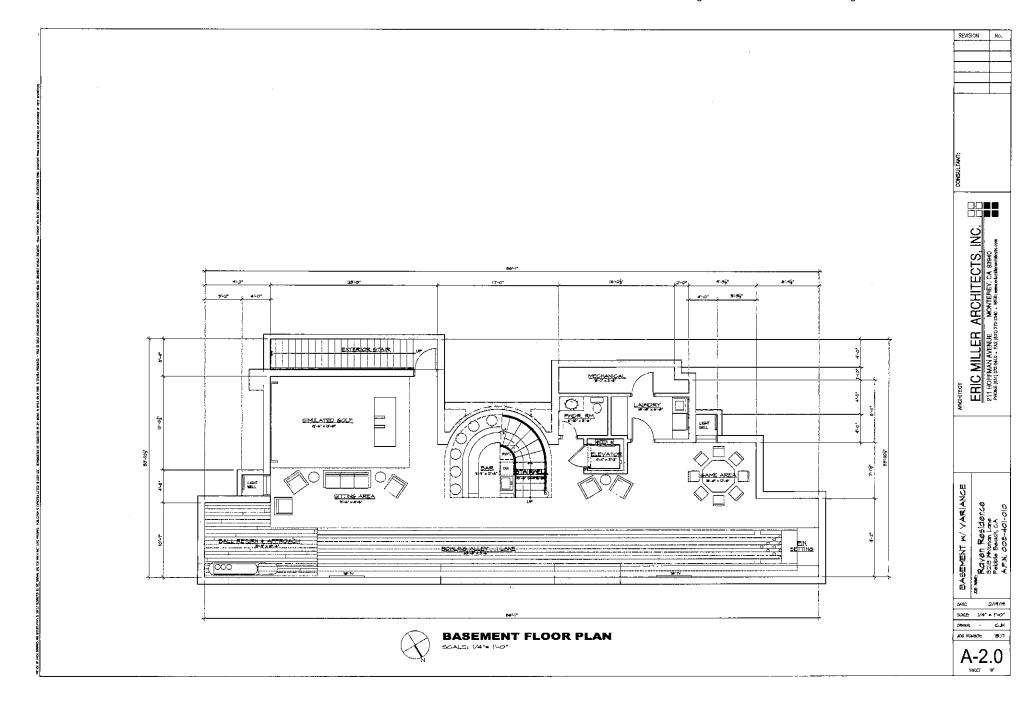
3213 WHITMAN LANE PEBBLE BEACH, CA 93953

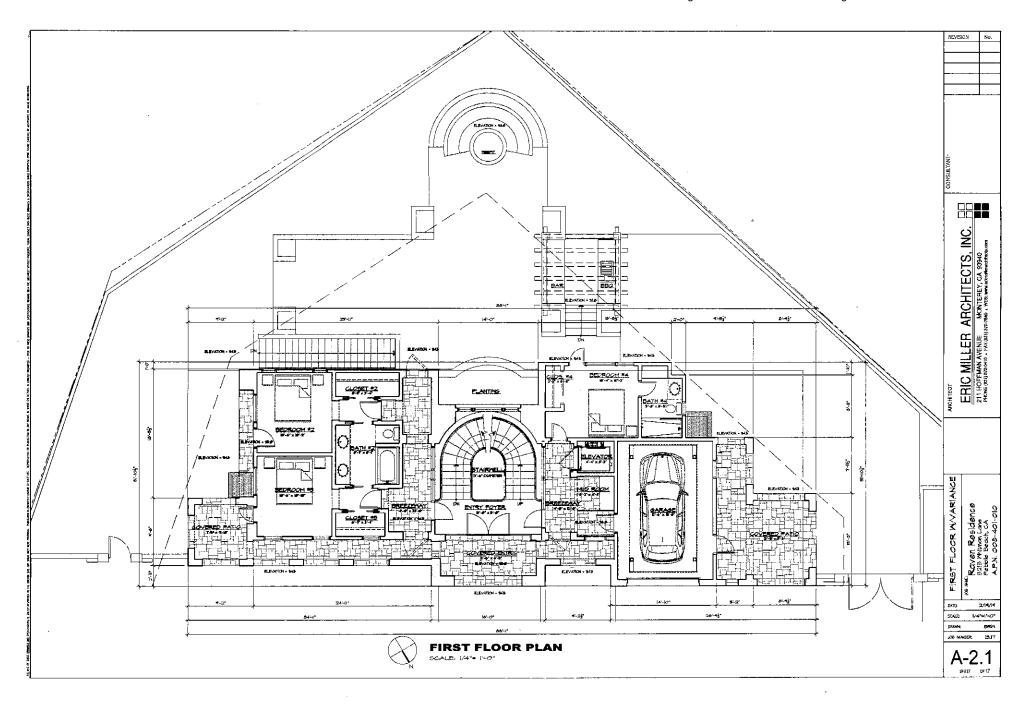
	PROJECT DATA	PROJECT INFORMATION	SHEET INDEX
COTTSACKS NOCEMBED THOTOMED	LOT DATA, LOT SUE: LOPE SUE: LOPE SUE: LOPE SUE: LOPE SUE: LOPE SUE: LOPE SUE SUE SUE SUE SUE SUE SUE SUE SUE SU	CUNNERS SCOTT AND CHARLITE MAYER STOD BAST CLARAGON AYDUE SCHARLON AYDUE AY	ARCHITECTURAL A-OJ TITLE SHEET 1 of 1 Tronderanic direct A-OJ TITLE SHEET 1 of 1 Tronderanic direct A-DJ SHEET A-DJ SHEE
	TOTAL PROPOSED BRILDING SITE CONTRACE. 1071AL DILLIDING AREA. FIRST FLOOR. INTERIOR - 150° FLOOR. AREAE ENTERIOR CONTREED FATIOD TOTAL PROP FLOOR. INTERIOR - 150° FLOOR. INTERIOR - 000 FLOOR. OPACHINE - 000 FLOOR. OPACHINE - 000 FLOOR. OPACHINE - 000 FLOOR. OPACHINE - 000 FLOOR. INTERIOR - 000 FLOOR. OPACHINE - 000 FLOOR. INTERIOR - 000 FLOOR. INTERIO	LOCATION MAP PEDBLE DEACH	MONTEREY BAY 5 MONTEREY BAY 5

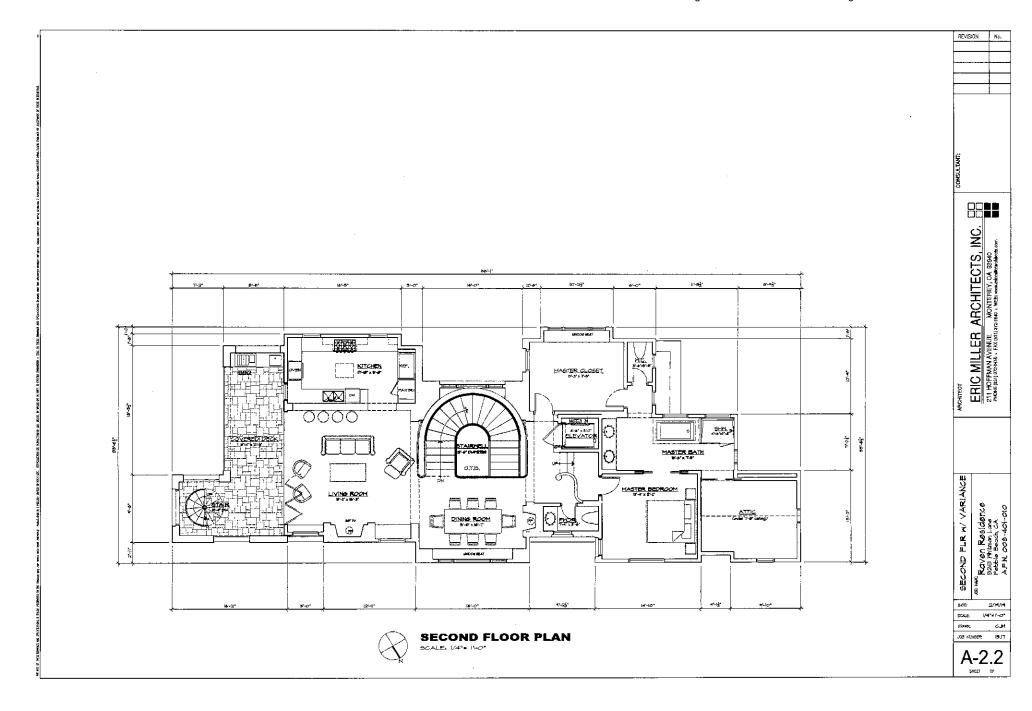


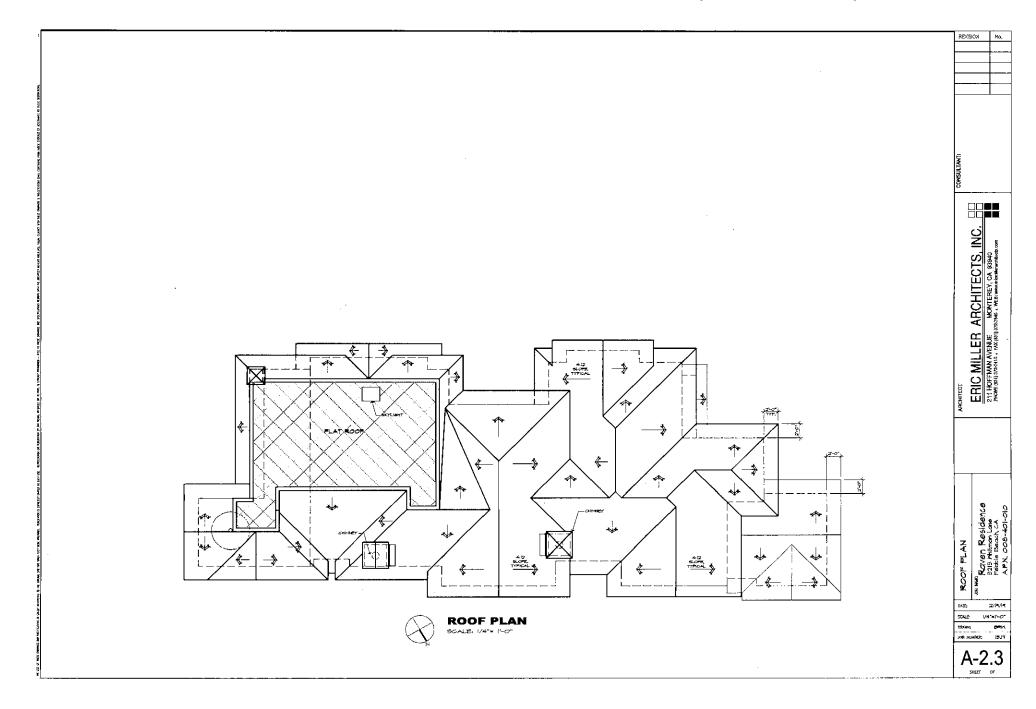


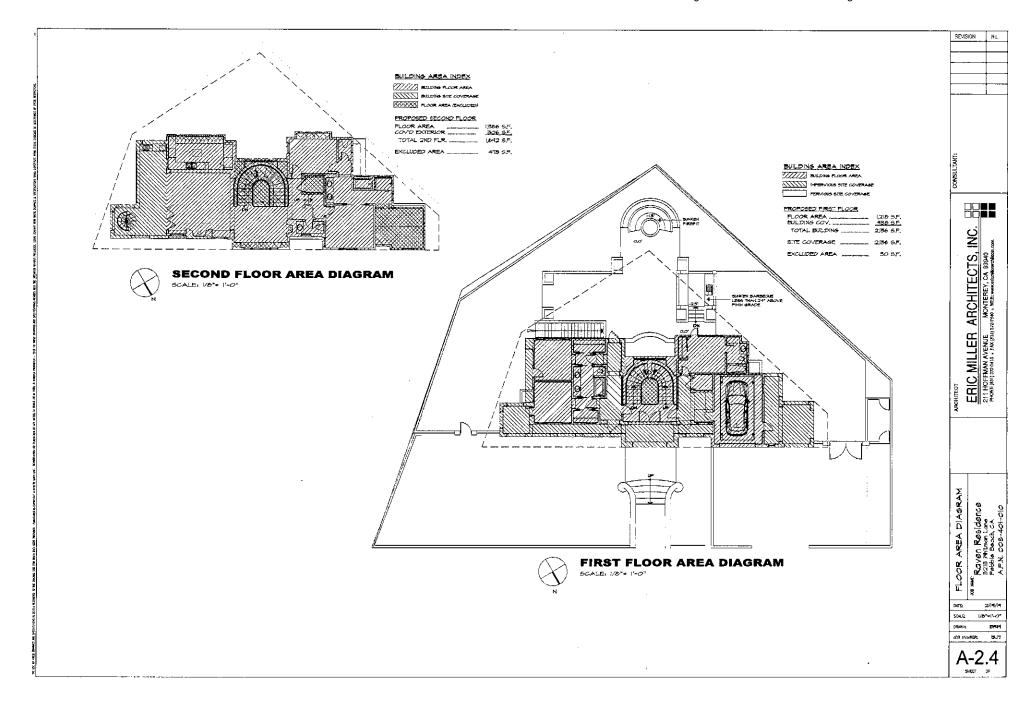


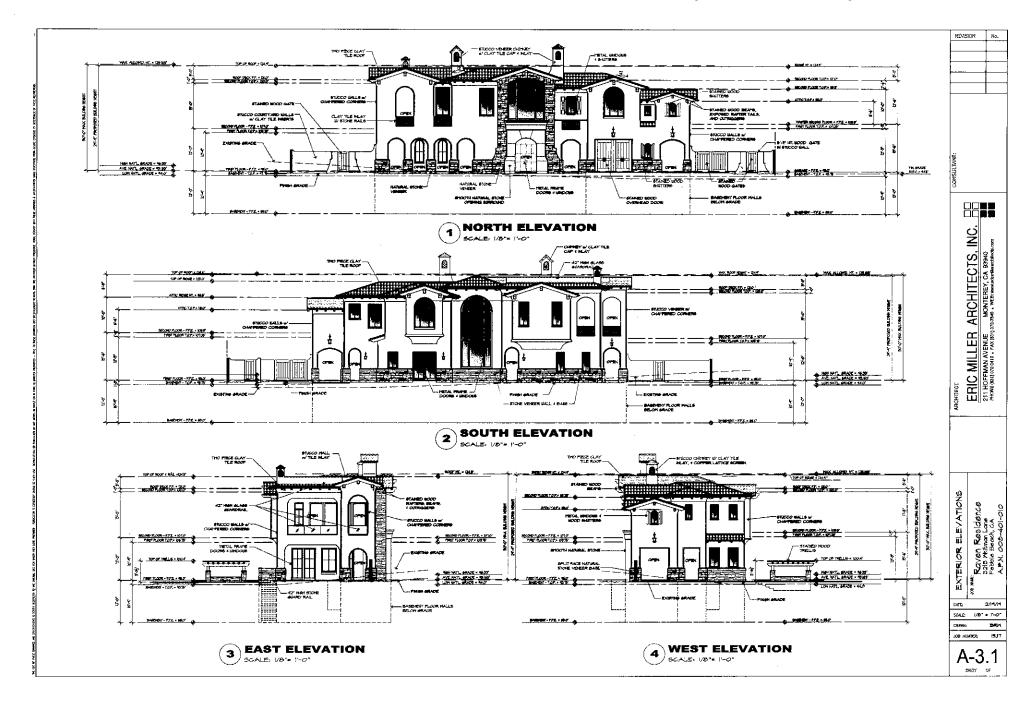


















LAMP - 25 WATT FINISH - BROWN RUST GLAZING - HEAVY SEEDY LIGHT SHIELD ON TOP PANELS

EXTERIOR WALL SCONES





STONE VENEER



CLAY TILE **CLAY TILE ROOF**



CLAY TILE - FLAT LAY


CHIMNEY CAP TILES GUARD RAIL DETAIL



PATH LIGHT - 25W COPPER FINISH



SIDE WALL LIGHT - 25W COPPER FINISH



WOOD WINDOWS & DOORS



COPPER GUTTER & DOWNSPOUT



DRAIN COVER URBAN ACCESSORIES-OT

LANDSCAPE LIGHTING

TRENCH GRATE URBAN ACCESSORIES-OT

DRAINAGE GRATES



GARAGE DOOR



STUCCO - MEDIUM CAT FACE

EXTERIOR COLORS

FOR REFERENCE ONLY

REVISION

ERIC MILLER ARCHITECTS, INC. 211 HOFFMAN AVENUE MONTEREY, CA 93940 PROJECT (STATE OF 170 PROJECT) AND STATE OF THE CONTRIBUTIONS AND STATE OF THE CONTRIBUT

MATERIAL SAMPLES

SCALE: NO SCALE JOB NUMBER: 15.17

A-7.2

(12) -

GRADING, DRAINAGE, EROSION CONTROL & STORM WATER CONTROL PLANS

PEBBÌÉ BEAC CARMEL BAY VICINITY MAP

GENERAL NOTES:

- AND THE MASE CONSIDERING MECHANISM PROCESSION OF VINES.

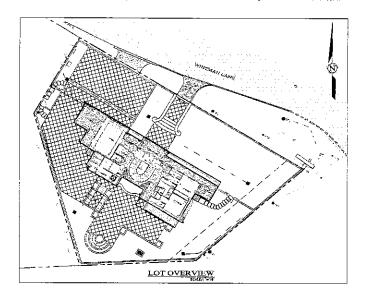
 NOT ALL INDERGROUND INTERES WERE LOCATED ONLY MISSIE FACULTES ABOVE AND FLUSH WITH THE SURFACE SHOWN, SING-SURFACE HILLY FLUSH SHARM MAY MIT BE COMPLETE WITH THE SURFACE SHARM AS A VERY SHARM AS A SHARM FOR THE AFFANDAMENT UNITY OF COMPLETE WITH THE PROCESS OF ANY SHARM UNITY OF THE WITH PROCESS OF ANY SHARM FOR THE AFFAND AND SHARM FOR THE WITH THE WITH SEASON AND CONSTRUCTION.
- 5) THIS MAP PORTRAYS THE SITE AT THE TIME OF THE SURVEY AND DOES NOT SHOW SOILS OR GROUDDY INFORMATION, UNDERGROUND CONDITIONS, EXEMENTS, SOURING OR REQUIATORY OR ANY OTHER TIMES FOR SEPECTIONALY REQUISITED BY THE PROPERTY OWNER. 4) THIS MAP DOES NOT REPRESENT A MOUNDARY SURVEY.

GRADING & DRAINAGE NOTES:

- 1) ALL DRADMO SHALL CONTORN TO THE MONTEREY COUNTY BRADMO OPDINANCE AND ERICSION CONTROL ORDINANCE, THE RECOMMENDATIONS FOUND IN THE PRIVATE TSOUL'S DEGREERING WIGSTSTATION FEBRUARY DESIGNATION, BOUNDED TO A 1520—CO., DATE OF JAN. 11, 2018, THE LINESY MERCH OF THE CALIBRIES MONTERS, BOUNDED, THE CONDINION PUBLIC ADDRESS. SHEETINGTON, THE CONDINION PUBLIC ADDRESS. SHEETINGTON, THE CONDINION PUBLIC ADDRESS. SHEETINGTON, THE CONDINION PUBLIC ADDRESS.
- 2) SURFACE ORGANICS SHALL BE STAIPPED AND STOCKPILED FOR LATER USE AS TOPSOIL MATERIAL ACTUAL GRADING SHALL BEEN WITHIN 30 DAYS OF VEGETATION REMOVAL OR THE ARKA SHALL BE PLANTED TO CONTROL REMOSION.
- 5) NO ORGANIC NATERIAL SHALL BE PERMITTED IN FILLS EXCEPT AS TOPSOIL USED FOR SURFACE PLANT GROWTH ONLY AND WHICH DOES HOY EXCEED A" IN DEPTH.
- 4) THERE ARE APPROXIMATELY 1,840 C.Y. OF CUT AND 85 C.Y. OF FILL WITH A SUPPLIE OF 1,245 C.Y. COLUMNION COULS BY LIGHT THE DEMONSTRAY CONTRICTION. LIGHTLESS FAVOURS, AND/OF MALESCA. CONSTRUCTION, EVER IN THE SUPPLIES OF THE AND SUPPLIES OF SUPPLI
- 3) EMBANKUENT MATERIAL SHALL BE PLACED IN 8" LOOSE LIFTS. MOISTURE CONDITIONED, AND COMPACTED TO 80% MIN. REL. COMPACTION. AM. BASERICK AND THE UPPER 12" OF SUBGRADE SHALL BE COMPACTED TO 95% MIN. RCL. COMPACTION.
- 5) ALL CUT AND FILL SLOPES SHALL BE 2:1 OR FLATTER, STEEPER SLOPES MAY BE ALLOWED ONLY WITH THE PERMISSION OF THE SOUL'S ENGINEER.
- 7) PAO ELEVATIONS SHALL BE CERTIFIED TO 0.10", PRIOR TO DIGGING ANY FOOTINGS OR SCHEDULING
- B) DUST FROM CRAUDIG OPERATIONS MUST BE CONTROLLED. CONTRACTOR SHALL PROVIDE ADEQUATE WATER TO CONTROL DUST DURING AND FOR GRADING OPERATIONS.
- 10) THE GROUND BANDDATES ADJACTOR TO FOR REALINESS SHALL BE SELFED ARRAY FROM THE SELFED
- 11) NOOF DRADHAGE SHALL BE CONTROLLED BY GUTTER AND DOWN SPOUTS AND DUTLETTED ONTO SPEASH BLUCKS ONTO VEGETATED AREAS AND DURECTED TOWARDS DRABHAGE SWALES SAFELY AWAY FROM BUILDING FOUNDATIONS AND FOOTBUSS, PER COUG.
- 12) STORM WATER (SURFACE RUNOFF) SHALL BE COLLECTED BY A COMBINATION OF AREA DRAINS AND DRAINAGE SWALES OUTLETTING ONTO AN UNIQUINOUND DETERMINE PRE SYSTEM.
- 13) SUBSURFACE DRAINAGE FOR FOUNDATIONS & UNDERSLAB IS REQUIRED AND WILL BE COLLECTED AND PIPED TO A SOMP (CHRISTY BOX U.23) LOCATED IN THE MECHANICAL ROOM AND PUMPER UP TO EXISTING ROOMIN LEVEL (MUTHAM IN) AND SHALL REMAIN INDEPENDENT OF THE SUPFACE ROMOFF.
- 14) THE STORM DRAIN FACILITIES SHALL BE AS SHOWN ON THE PLANS, CATCH BASINS SHALL BE CHRIST PRODUCTS VIZ WITH CAST IRON GRAFF OF APPROVED EQUAL THE LOWER SHALP PUMP SHALL BE UZS AND THE STORM DRAIN FOR SEA, SHALL BE UZS.
- 15) ALL NEW UTILITY AND DISTRIBUTION LINES SHALL BE PLACED UNDERGROUND.
- 17) ALL WORK IS SUBJECT TO APPROVAL BY THE PUBLIC WORKS SUPERINTENDENT INSPECTION AND ACCEPTANCE.
- 18) NO LAND DISTURBING OR GRADING SHALL OCCUR ON THE SUBJECT PARCEL SETWEEN OCTUBER 18 AND APPEL 15 UNLESS AUTHORIZED BY THE DESCROOP OF RAW RULDING SERVICES.
- 19) SPECIAL INSPECTIONS, BY A SPECIAL HISPECTOR, ARE REQUIRED DIRING FILL PLACEMENT AND THAT PROPER MATERIALS AND PROCEDURES ARE USED IN ACCOMPANIE WITH THE PROVISIONS OF THE APPROVED SCREENINGLE REPORT.

RAVEN RESIDENCE APN:008-401-010

PEBBLE BEACH, MONTEREY COUNTY, CALIFORNIA



20) THE LOCATION, HEIGHT AND THE FLATE HEIGHTS OF THE NEW STRUCTURE MUST BE CERTIFIED BY A SURVEYOR TO BE IN CONFORMANCE WITH THE APPROVED PLANS.

- 2) IF DEFINITE OF THE OFFICE OFFICE OFFICE OF THE OFFICE O
- 22) PUR TO STE SOR COMPITIONS, DURSE MARINE TERRACE DEPOSITS, STORMHATER PUBLICATION IS MEASURE. THERE M. ALL STORM MATER SHALL BE MITGHED ON-SITE TO PRESENT ANY POTENTIAL PROGRAMMENT OF MEASURE AND PUBLICATION OF MEASURE AND PUBLICATION

GRADING & EXCAVATION NEAR TREES:

- ALL TRENCHING, GRADING OR ANY OTHER DIGCING OR SUL REMOVAL THAT IS EXPECTED TO ENCOUNTER TREE ROOTS MUST BE MONITORED BY A GUALIFIED ARROWEST OR FORESTER TO ENSURE AGAINST DEGLING OR EUTODIE MITO ON THROUGH MUST BE ROOTS.
- OR EUROPE HAT ON PROBLEM LIKE OF MOSTS.

 ON THE STATE OF THE SHARE WE SHARE OF STEE DITHING EXCANATION ACTIVITIES TO DIRECT ANY MODEL PROBLEM STATE OF THE SHARE WE SHARE AND ACTIVITIES TO ANY TREE SHARED AND ACTIVITIES OF THE SHARED WE SHARED WE

- ADDITIONALLY OF ANY CONTROL WITH, DEPOCHAGE WITHOUT MANAGES OF TOWNSHIP OF BUILDINGS.

 AT SCHOOL FOR OWN ARE DEPOCHAGE THAT WITH BE REPORTED THAT WILL DESTRUCT OR RECONSTRUCT
 ATZECTS THE CARRIER THAN, THE PROPERTY OWNER WILL BE ADDITED INVESTIGATION AS DETERMINATION
 WILL HOT ROSE BETWEEN CONTROL OF MERCHAGE TO THE THAT CONSISTENT WITH THE WITHOUT ADMINISTRATION OF APPROPRIATE CONSTRUCTION DESIGN APPROACHES TO UNIVESTIGATION OF THE PROPERTY OF

LEGEND:

EXUSTING: SEE SHEET CZ

	NEW:
Riv., Riv.	MAJOR CONTOUR LINE (S' INTERVAL) MINOR CONTOUR LINE (S' INTERVAL) DRAINAGE SWALS FLOREINE STORM DRAIN PIPE RAIN-WATER LEAGER SUBGRAIN PIPE LUBER-SLAS DRAIN
	SPOT ELEVATION ROSE DOWNSPOUT ASPHALT CEMENT PAVEMENT

PORTLAND GEMENT CONCRETE STONE PAVER SURFACE

MOTEL PIEUR TO THAN HERPETION, THE OWNER/APPROXICE STALL PROVIDE CONFESCION FROM THE PROJECT BEDTECHNOON, ENGINEER THAT ALL

	OTECITATO		ONSCIDED	<u>OLE</u>
kapacijan Part	Who will conduct the inspection:	inter the terpecton is to be completed:	Inspection completed by:	Date complesed
She differing one playing	LaveSal Engineers, inc.	Beginning of Impact		_
Superposition. fill placement, and composition	Lonaffet Engineers, iss.	Trimughaul growing operations		
Foundation Eactor (2014	LendSat Engineers, ist,	Prior to pitotenent of loome ord prioriusky plant		
Sucious are subsurious History Propinsion tests	Londflet Engineers, Inc.	Prior to trench societie		
Udity trenck consection	Loud Sal Orginears, Jac.	During lateletti operations		
Anthising wall backers composition	joutful projects, int.	Daving Insulting operations		
Berweck Ribytude composition	LoretSét Engineers, inc.	fiver to advantable relation		

INDEX :	DEX TO SHEETS	
SHEET CI	COVER SHEET	
SHEET CZ	TOPOGRAPHIC MAY / EXISTING CONDITIO	
SHEET C3	GRADING, DRAINAGE & UTILITY PLAN	
SHEET C4	LOWER FLOOR PLAN - UNDERSLAR DRAIN	
ZHEET C5	GRADING SECTIONS	
CHARGE CE CIV	COURT OF THE CONTROL BY THE	

SHEET CTUEC EROSION & SEDIMENT CONTROL PLAN

1) ALL ERUSION CONTROL MEASURES SHALL CONFORM WITH THE COUNTY OF MONTEREY EROSION CONTROL DROWNINGS. 2) EROSTON AND SEDIMENT CONTROL MEASURES SHALL BE IN EFFECT FOR ANY CONSTRUCTION DURING THE BAINY SEASON, APPROX. OCTOBER 15 TO APRIL 15. EROSTON CONTROL PLAN SHALL BE PREPARED AND SUBJECTED FOR APPROXIA, UP SEPT, 15 OF ANY OR JOIN CLAYDIAN YEAR THAT CONSTRUCTION WAY EXTEND SEVING SOTTOBER 15. ALL SLOPES SHALL BE PROTECTED WITH STRAW MULCH OR SIMILAR MEASURES TO PROTECT AGAINST EROSION UNTIL SUCH SLOPES ARE PERMANENTLY STABILIZED.

EROSION & SEDIMENT CONTROL NOTES:

4) RUNOFF SHALL BE DETAINED OR FILTERED BY BERMS. VERETATED FILTER STRIPS, AND/OR CATCH BASINS TO PREVENT THE ESCAPE OF SEDIMENT FROM THE STIF.

S) ERGSION AND SEDIMENT CONTROL MEASURES SHALL BE IN PLACE AT THE END OF EACH DAY'S WORK.

6) EROSION CONTROL PLANTINGS AND MULCH SHALL BE CLOSELY MONITORED THROUGHOUT THE WHITEN AND ANY RUNGHE PROBLESS CORRECTED PROMPTLY. SEE LANISHAPE ARCHITECTS PLAN FOR PERMANENT PLANTINGS AND TREE SCHOOLIES.

7) DISTURBED STREAGES NOT INVOLVED IN THE IMMEDIATE GRACING OPERATIONS MUST BE PROTECTED BY MULCHING AND/OR OTHER EFFECTIVE MEANS OF SOIL PROTECTION. 8) ALL ROADS AND DRIVEWAYS SHALL HAVE DRAINABLE FACILITIES SUFFICIENT TO PREVENY ENOSION ON OR ADJACENT TO THE ROADWAY OR ON THE DOWNHELL PROPERTIES.

9) DRAINAGE CONTROL MEASURES SHALL BE MAINTAINED AND IN PLACE AT THE EXD OF EACH DAY AND CONTINUOUSLY THROUGHOUT THE LIFE OF THE PROJECT DURING WINTER OPERATIONS.

10) REFERENCE SHALL CONSIST OF A MECHANICALY APPLIE HISDORICUS SLUBY OF HAVE SEEDED BYTH A SHAW MULLER CONTROLLED SHAW SHALL BY AND ADDRESS AS PROPOVED GETTOR SCHOOL THAN CONTROL, DACHMAL ON THE USE OF JUTE NETTING, AS DELECT NECESSARY FOR THE SITE CONDITIONS TO ALLOW FOR GENERATION AND DAMAGE ADDRESS TO SHAND TO BE ESTABLISHED.

TO THE AMERICAN CONTINUES OF THE STANDARD BETWEEN STANDARD TO CASE ANY STANDARD TO CASE ANY STANDARD TO CASE ANY STANDARD THE ANY STANDARD AND A STANDARD THE STANDARD THE ASSOCIATION STANDARD TO CASE AND A STANDARD THE ASSOCIATION STANDARD AND ANY STANDARD ASSOCIATION STANDARD AND ANY STANDARD THE STAND

12) THE GRASS SEED SHALL BE PROPERLY REPORTED UNITE ABEQUATE GROWN IS ESTABLISHED AND MARITAMED TO PROTECT THE SITE FARM FITHER ERGOND DAMAGE, ALL NEWLY EXPOSED (DISTUMBED) AREAS SMALL BE SECOLD WITH THE TRULOWING ERGOND CONTROL MOS BROWNS CHRAINEST (CAUPDRIM MARINE), VURPA MARINESTACHTS (MITTALES RESCUE), EVANS GALGESS (BLEE WILD KYC), HOROZIAN BRACHMATHRUM (MEADON MARILET), FESTULA RURRA MUNITE RULL AND AUTURE OF LOCALLY ANTIVE WILDERDAMS.

13) THE DIRECTOR OF BUILDING INSPECTION (BUILDING OFFICIAL) SHALL STOP OPERATIONS DURING PERIODS OF INCLEMENT WEATHER IF HE OR SHE DITERMINES THAT EROSION PROBLEMS ARE NOT PENIG CONTROLLED ADEQUATELY.

14) GENERAL CONTRACTOR SHALL BE RESPONSIBLE FOR EROSION AND SEDIMENT CONTROL BMP INSTALLATION AND MAINTENANCE AND SHALL PROVIDE FULL PARTICINARS TO COUNTY RMA-ENVIRONMENTAL SERVICES PRIOR TO BEG. WORK.

CONTACT INFORMATION

			Ų
0/27/17	AMS	DAIFLUAC	J
6/02/17	AMS	ARCH'S HEW STIE PLAN	г
6/30/14	AHS	ARCH'S NEW SITE PLAK	Ş
5/23/19	AM\$	RULEASED TO CLIENT	
5/10/16	AMS	CONCEPTUAL G.O. & TWIC PLAN	١,
DATE.	TY	REVISION	٦
			_

8 SHEETS

25

SET

AINAGE, EROSION CONTROL WATER CONTROL PLANS RAVEN RESIDENCE APN. 008-401-010 BRACH, MONTERY, CALLEDRIA BRACH, MONTERY, CALLEDRIA

STORM)

