### Attachment C

This page intentionally left blank.

### Before the Zoning Administrator in and for the County of Monterey, State of California

### In the matter of the application of: STRAINE KERRY K & MCLEOD OLIVIA DEE (PLN140910-AMD1) RESOLUTION NO. 17-008

Resolution by the Monterey County Zoning Administrator:

- Finding the project Categorically Exempt per Section 15303; and
- Approving an Amendment to a previously approved Coastal Administrative Permit and Design Approval (PLN140910) to allow an 803 square foot attached accessory dwelling unit.

[PLN140910-AMD1, Straine Kerry K & McLeod Olivia Dee, 1145 Spyglass Road, Pebble Beach, Del Monte Forest Land Use Plan (APN: 008-012-005-000)]

The STRAINE application (PLN140910-AMD1) came on for public hearing before the Monterey County Zoning Administrator on February 9, 2017. Having considered all the written and documentary evidence, the administrative record, the staff report, oral testimony, and other evidence presented, the Zoning Administrator finds and decides as follows:

### FINDINGS

- 1. **FINDING: CONSISTENCY/SITE SUITABILITY** The Project, as conditioned, is consistent with the applicable plans and policies which designate this area as appropriate for development.
  - **EVIDENCE:** a) The application for an Accessory Dwelling Unit (ADU) was submitted on October 18, 2016, and deemed complete by all departments on November 18, 2016. During the course of review of this application, the project has been reviewed for consistency with the text, policies, and regulations in:
    - the 1982 Monterey County General Plan;
    - Del Monte Forest Land Use Plan;
    - Monterey County Coastal Implementation Plan Part 5;
    - Monterey County Zoning Ordinance (Title 20);

No conflicts were found to exist. No communications were received during the course of review of the project indicating any inconsistencies with the text, policies, and regulations in these documents.

b) The property is located at 1145 Spyglass Road, Pebble Beach (Assessor's Parcel Number 008-012-005-000), Del Monte Forest Land Use Plan. The parcel is zoned Low Density Residential ["LDR/1.5-D(CZ)"] which allows residential development. The amendment proposes the construction of an attached 803 square foot accessory dwelling unit (ADU), which will be constructed to match the existing main structure. The project is consistent with the uses allowed (Section 20.14.040.F,

Zoning Ordinance) and site development standards (Section 20.14.060, Zoning Ordinance) of the "LDR" Zoning District. Therefore, the project is an allowed land use for this site.

- c) <u>Tree Removal</u>: Pursuant to the Coastal Implemental Plan, Section 20.147.050.A. removal of the 10 inch diameter Monterey Cypress tree does not require a Coastal Development Permit because the tree is "planted" and not native, and does not provide a visual buffer or habitat to an environmentally sensitive area. The Tree Resource Assessment report identified this tree as "planted" based on its location and size. The tree does not provide habitat to the historic dune system and is not connected to the forest system. Pursuant to the Arborist recommendation, tree replanting/replacement will be on a 3:1 basis (Condition 6).
- d) <u>ESHA:</u> The amendment does not significantly change the dune restoration plan approved as part of the original permit (PLN140910). The original project included 24,269 square feet of restoration to an historic dune system. The biological memorandum prepared by Zander Associates (dated October 17, 2016) concludes that the ADU addition and driveway modifications do not substantially change the nature and extent of impacts to the dune system on property, and would actually result in a beneficial increase of restoration area by approximately 296 square feet in total (161 sq ft-Coastal Scrub; 135 sq ft-dune habitat) by reconfiguring the driveway, removing one parking pullout and reducing paved parking areas along the northern boundary of the property.
- e) <u>Viewshed:</u> The addition of the ADU does not conflict with the visual sensitivity polices of the Del Monte Forest Land Us Plan and Coastal Implementation Plan, Figure No. 3, which identifies the property as "viewshed from 17-Mile Drive and vista points". Development standards for visually sensitive areas require structures to maintain a setback of 50 feet from 17-Mile Drive and be designed not to distract from the scenic values of the forest, stream courses, ridgelines, or shoreline (Section 20.147.B.1 and 3, Coastal Implementation Plan). The proposed ADU addition is located to the rear of the property (away from 17-Mile Drive) and will be screened from view by the existing residence. Furthermore, the ADU location exceeds the required 20 foot rear setback and maintains a distance of 31 feet from the views of the forest, any stream courses, ridgelines, or shoreline(s).
- f) The following reports have been prepared:
  - "Tree Resource Assessment 1145 Spyglass Hill Road, Pebble Beach" (LIB160358) prepared by Frank Ono, Urban Forester, Pacific Grove, California, October 14, 2016.
  - "Dune/Coastal Scrub Memorandum" (LIB160359) prepared by Zander Associates (Michael Zander), Berkeley, California, October 17, 2016.

The reports stated above indicate that there are no physical or environmental constraints that would make the site unsuitable for the use proposed. County staff has independently reviewed these reports and concurs with their conclusions.

g) The project was referred to the Del Monte Forest Land Use Advisory

Committee (LUAC) for review. Based on the LUAC Procedure guidelines adopted by the Monterey County Board of Supervisors, this application warranted referral to the LUAC because the project requires a public hearing before the Zoning Administrator. On November 17, 2016, the LUAC recommended approval of the project as proposed based on a 6-0 vote (2 members absent).

- h) The project has been reviewed for site suitability by the following departments and agencies: RMA- Planning, Pebble Beach Community Fire Protection District, RMA-Public Works, RMA-Environmental Services, Environmental Health Bureau, and Water Resources Agency. There has been no indication from these departments/agencies that the site is not suitable for the proposed development. Conditions recommended have been incorporated.
- i) The project planner verified that the project on the subject parcel conforms to the plans listed above.
- j) The application, project plans, and related support materials submitted by the project applicant to Monterey County RMA-Planning for the proposed development found in Project File PLN140910-AMD1.
- 2. **FINDING: HEALTH AND SAFETY -** The establishment, maintenance, or operation of the project applied for will not under the circumstances of this particular case be detrimental to the health, safety, peace, morals, comfort, and general welfare of persons residing or working in the neighborhood of such proposed use, or be detrimental or injurious to property and improvements in the neighborhood or to the general welfare of the County.
  - **EVIDENCE:** a) The project was reviewed by the RMA Planning, RMA Environmental Services, Pebble Beach Community Fire Protection District, Public Works, Environmental Health Bureau, and Water Resources Agency. The respective agencies have recommended conditions, where appropriate, to ensure that the project will not have an adverse effect on the health, safety, and welfare of persons either residing or working in the neighborhood.
    - b) Necessary public facilities are on-site. Wastewater services are provided by the Pebble Beach Community Services District. Water services are provided by Cal-Am Water through Pebble Beach Company water entitlements.
    - c) See preceding and following Findings and Evidence.
- 3. **FINDING: NO VIOLATIONS -** The subject property is in compliance with all rules and regulations pertaining to zoning uses, subdivision, and any other applicable provisions of the County's zoning ordinance. No violations exist on the property.
  - **EVIDENCE:** a) Staff reviewed Monterey County RMA Planning and Building Services Department records and is not aware of any violations existing on subject property.
    - b) See preceding and following Findings and Evidence.

- **FINDING: CEQA (Exempt):** The project is categorically exempt from environmental review and no unusual circumstances were identified to exist for the proposed project.
- **EVIDENCE:** a) California Environmental Quality Act (CEQA) Guidelines Section 15303(a) categorically exempts a second dwelling unit in a residential zone. The proposed project involves the construction of an Accessory Dwelling Unit (ADU) within a residential zoned area/property.
  - b) None of the exceptions under CEQA Guidelines Section 15300.2 apply to this project. The project does not involve a designated historical resource, a hazardous waste site, development located near or within view of a scenic highway, unusual circumstances that would result in a significant effect or development that would result in a cumulative significant impact.
  - c) The application, project plans, and related support materials submitted by the project applicant to Monterey County RMA-Planning for the proposed development found in Project File PLN140910-AMD1.
- FINDING:APPEALABILITY The decision on this project may be appealed to the<br/>Board of Supervisors and the California Coastal CommissionEVIDENCE:a)Section 20.86.030.A of the Monterey County Zoning Ordinance states
  - a) Section 20.86.030.A of the Monterey County Zoning Ordinance states that the proposed project is appealable to the Board of Supervisors.
  - b) Section 20.86.080.A.1 of the Monterey County Zoning Ordinance states that the proposed project is subject to appeal by/to the Coastal Commission because the project site is located between the sea and the first public road paralleling the sea.

### DECISION

**NOW, THEREFORE**, based on the above findings and evidence, the Zoning Administrator does hereby:

- 1. Find the project Categorically Exempt per Section 15303;
- 2. Approve an Amendment to a previously approved Coastal Administrative Permit and Design Approval (PLN140910) to allow an 803 square foot attached accessory dwelling unit, in general conformance with the attached sketch and subject to the attached 12 conditions of approval, all being attached hereto and incorporated herein by reference.

Mike Novo, Zoning Administrator

COPY OF THIS DECISION MAILED TO APPLICANT ON FEB 0 9 2017

THIS APPLICATION IS APPEALABLE TO THE BOARD OF SUPERVISORS.

IF ANYONE WISHES TO APPEAL THIS DECISION, AN APPEAL FORM MUST BE COMPLETED AND SUBMITTED TO THE CLERK TO THE BOARD ALONG WITH THE APPROPRIATE FILING FEE ON OR BEFORE \_\_\_\_\_\_.

THIS PROJECT IS LOCATED IN THE COASTAL ZONE AND IS / IS NOT APPEALABLE TO THE COASTAL COMMISSION. UPON RECEIPT OF NOTIFICATION OF THE FINAL LOCAL ACTION

STRAINE (PLN140910-AMD1)

4.

5.

NOTICE (FLAN) STATING THE DECISION BY THE FINAL DECISION MAKING BODY, THE COMMISSION ESTABLISHES A 10 WORKING DAY APPEAL PERIOD. AN APPEAL FORM MUST BE FILED WITH THE COASTAL COMMISSION. FOR FURTHER INFORMATION, CONTACT THE COASTAL COMMISSION AT (831) 427-4863 OR AT 725 FRONT STREET, SUITE 300, SANTA CRUZ, CA

This decision, if this is the final administrative decision, is subject to judicial review pursuant to California Code of Civil Procedure Sections 1094.5 and 1094.6. Any Petition for Writ of Mandate must be filed with the Court no later than the 90th day following the date on which this decision becomes final.

### <u>NOTES</u>

1. You will need a building permit and must comply with the Monterey County Building Ordinance in every respect.

Additionally, the Zoning Ordinance provides that no building permit shall be issued, nor any use conducted, otherwise than in accordance with the conditions and terms of the permit granted or until ten days after the mailing of notice of the granting of the permit by the appropriate authority, or after granting of the permit by the Board of Supervisors in the event of appeal.

Do not start any construction or occupy any building until you have obtained the necessary permits and use clearances from Monterey County RMA-Planning and RMA-Building Services Department office in Salinas.

2. This permit expires 3 years after the above date of granting thereof unless construction or use is started within this period.

### Monterey County RMA Planning

### Conditions of Approval/Implementation Plan/Mitigation Monitoring and Reporting Plan

### PLN140910-AMD1

### 1. PD001 - SPECIFIC USES ONLY

Responsible Department: RMA-Planning

**Condition/Mitigation** This Permit Amendment (PLN140910-AMD1 allows the construction of a 803 square **Monitoring Measure:** foot Accessory Dwelling Unit (ADU) and associated site grading. The property is located at 1145 Spyglass Hill Road, Pebble Beach (Assessor's Parcel Number 008-012-005-000), Del Monte Forest Land Use Plan. This permit was approved in accordance with County ordinances and land use regulations subject to the terms and conditions described in the project file. Neither the uses nor the construction allowed by this permit shall commence unless and until all of the conditions of this permit are met to the satisfaction of the Director of RMA - Planning. Any use or construction not in substantial conformance with the terms and conditions of this permit is a violation of County regulations and may result in modification or revocation of this permit and subsequent legal action. No use or construction other than that specified by this permit is allowed unless additional permits are approved by the appropriate To the extent that the County has delegated any condition compliance or authorities. mitigation monitoring to the Monterey County Water Resources Agency, the Water Resources Agency shall provide all information requested by the County and the County shall bear ultimate responsibility to ensure that conditions and mitigation measures are properly fulfilled. (RMA - Planning)

Compliance or Monitoring Action to be Performed: Compliance or Monitoring Action to be Performed:

### 2. PD002 - NOTICE PERMIT APPROVAL

Responsible Department: RMA-Planning

Condition/Mitigation The applicant shall record a Permit Approval Notice. This notice shall state:

"A Permit Amendment (PLN140910-AMD1) (Resolution Number 17-009) was approved by the Monterey County Zoning Administrator for Assessor's Parcel Number 008-012-005-000 on February 9, 2017. The permit was granted subject to 11 conditions of approval which run with the land. A copy of the permit is on file with Monterey County RMA - Planning."

Proof of recordation of this notice shall be furnished to the Director of RMA - Planning prior to issuance of grading and building permits, Certificates of Compliance, or commencement of use, whichever occurs first and as applicable. (RMA - Planning)

Compliance or Monitoring Action to be Performed: Prior to the issuance of grading and building permits, certificates of compliance, or commencement of use, whichever occurs first and as applicable, the Owner/Applicant shall provide proof of recordation of this notice to the RMA - Planning.

### 3. PD006(A) - CONDITION COMPLIANCE FEE

Responsible Department: RMA-Planning

**Condition/Mitigation Monitoring Measure:** The Owner/Applicant shall pay the Condition Compliance fee, as set forth in the fee schedule adopted by the Board of Supervisors, for the staff time required to satisfy conditions of approval. The fee in effect at the time of payment shall be paid prior to clearing any conditions of approval.

Compliance or Prior to clearance of conditions, the Owner/Applicant shall pay the Condition Monitoring Compliance fee, as set forth in the fee schedule adopted by the Board of Supervisors.

### 4. PD011 - TREE AND ROOT PROTECTION

Responsible Department: RMA-Planning

Condition/Mitigation Trees which are located close to construction site(s) shall be protected from Monitoring Measure: inadvertent damage from construction equipment by fencing off the canopy driplines and/or critical root zones (whichever is greater) with protective materials, wrapping trunks with protective materials, avoiding fill of any type against the base of the trunks and avoiding an increase in soil depth at the feeding zone or drip-line of the retained Said protection, approved by certified arborist, shall be demonstrated prior to trees. issuance of building permits subject to the approval of RMA - Director of Planning. lf there is any potential for damage, all work must stop in the area and a report, with mitigation measures, shall be submitted by certified arborist. Should any additional trees not included in this permit be harmed, during grading or construction activities, in such a way where removal is required, the owner/applicant shall obtain required permits. (RMA - Planning)

Compliance or Monitoring Action to be Performed: Prior to issuance of grading and/or building permits, the Owner/Applicant shall submit evidence of tree protection to RMA - Planning for review and approval.

During construction, the Owner/Applicant/Arborist shall submit on-going evidence that tree protection measures are in place through out grading and construction phases. If damage is possible, submit an interim report prepared by a certified arborist.

Prior to final inspection, the Owner/Applicant shall submit photos of the trees on the property to RMA-Planning after construction to document that tree protection has been successful or if follow-up remediation or additional permits are required.

### 5. PD014(A) - LIGHTING - EXTERIOR LIGHTING PLAN

Responsible Department: RMA-Planning

Condition/Mitigation Monitoring Measure: All exterior lighting shall be unobtrusive, down-lit, harmonious with the local area, and constructed or located so that only the intended area is illuminated and off-site glare is fully controlled. The lighting source shall be shielded and recessed into the fixture. The applicant shall submit three (3) copies of an exterior lighting plan which shall indicate the location, type, and wattage of all light fixtures and include catalog sheets for each fixture. The lighting shall comply with the requirements of the California Energy Code set forth in California Code of Regulations Title 24 Part 6. The exterior lighting plan shall be subject to approval by the Director of RMA - Planning, prior to the issuance of building permits.

(RMA - Planning)

Compliance or<br/>Monitoring<br/>Action to be Performed:Prior to the issuance of building permits, the Owner/Applicant shall submit three<br/>copies of the lighting plans to RMA - Planning for review and approval. Approved<br/>lighting plans shall be incorporated into final building plans.

Prior to final/occupancy, the Owner/Applicant/Contractor shall submit written and photographic evidence demonstrating that the lighting has been installed according to the approved plan.

On an on-going basis, the Owner/Applicant shall ensure that the lighting is installed and maintained in accordance with the approved plan.

### 6. PD048 - TREE REPLACEMENT/RELOCATION

Responsible Department: RMA-Planning

**Condition/Mitigation Monitoring Measure:** Within 60 days of construction permit final, the applicant shall replace each tree approved for removal as follows:

- Replacement ratio: 3:1 (Total replacement of 3 Monterey Cypress Trees)

- Replacement ratio recommended by arborist:3:1

Replacement tree(s) shall be located within the same general location as the tree being removed, or in another suitable area as determined by a certified Arborist/Forester. (RMA - Planning)

Compliance or The Owner/Applicant shall submit evidence of tree replacement to RMA-Planning

Action to be Performed: Action to be Performed: for review and approval. Evidence shall be a receipt for the purchase of the replacement tree(s) being planted.

Six months after the planting of the replacement tree(s), the Owner/Applicant shall submit evidence demonstrating that the replacement tree(s) are in a healthy, growing condition.

One year after the planting of the replacement tree(s), the Owner/Applicant shall submit a letter prepared by a County-approved tree consultant reporting on the health of the replacement tree(s) and whether or not the tree replacement was successful or if follow-up remediation measures or additional permits are required.

### 7. PD032(A) - PERMIT EXPIRATION

Responsible Department:	RMA-Planning
Condition/Mitigation Monitoring Measure:	The permit shall be granted for a time period of 3 years, to expire on February 9, 2020, unless use of the property or actual construction has begun within this period. (RMA-Planning)
Compliance or Monitoring Action to be Performed:	Prior to the expiration date stated in the condition, the Owner/Applicant shall obtain a valid grading or building permit and/or commence the authorized use to the satisfaction of the RMA-Director of Planning. Any request for extension must be received by RMA-Planning at least 30 days prior to the expiration date.

### 8. PDSP01 - RESTORATION PLAN (NON-STANDARD)

\_...

Responsible Department: RMA-Planning

Condition/Mitigation The Revised Restoration Plan, as shown on Attachment A.2, Page A7 of the February Monitoring Measure: 9, 2017 Zoning Administrator, and discussed in the memo submitted by Zander Associates, dated October 17, 2016 (LIB160359), shall be implemented. As part of the implementation, the Owner/Applicant shall hire a qualified coastal biologist to monitor all restoration activities, including three-years of monitoring after restoration work is complete, and ensure the restoration plan is completely implemented. To ensure protection of the restoration in perpetuity, a Conservation and Scenic Easement shall be conveyed to the Del Monte Forest Foundation over the defined restoration area. The easement shall be developed in consultation with a certified professional and the Del Monte Forest Foundation. These instruments shall be subject to approval by the County as to form and content, shall provide for enforcement, if need be, by the County or other appropriate agency, and name the County as beneficiary in event the Foundation is unable to adequately manage these easements for the intended purpose of scenic and visual resource protection. An easement deed shall be submitted to the Director of the RMA - Planning Department for review and approval. (RMA - Planning)

Compliance or<br/>Monitoringa)Prior to issuance of grading and building permits, the Owner/Applicant shall submit<br/>evidence that a qualified coastal biologist has been contracted to monitor all<br/>restoration activities.

b) Prior to final of the building permit, the Owner/Applicant shall submit the conservation and scenic easement deed and corresponding map, showing the exact location of the easement on the property along with the metes and bound description developed in consultation with a certified professional, to the Del Monte Forest Foundation for review and approval. After the deed is approved by the Del Monte Forest Foundation, the deed shall be submitted to the RMA- Planning Department for review and approval. Once approved, the deed and map showing the approved conservation and scenic easement shall be recorded. Submit a copy of the recorded deed and map to the RMA – Planning Department.

c) After three years of restoration monitoring, the qualified coastal biologist shall submit a monitoring report documenting that the restoration has been complete successfully, or if additional monitoring is required.

### 9. GEOTECHINAL CERTIFICATION

Responsible Department: Environmental Services

Condition/Mitigation Monitoring Measure: The applicant shall provide certification from a licensed practitioner that all development has been constructed in accordance with the recommendations in the project geotechnical investigation. (RMA-Environmental Services)

Compliance or Prior to final inspection, the owner/applicant shall provide RMA-Environmental Monitoring Services a letter from a licensed practitioner.

### **10. INSPECTION - FOLLOWING ACTIVE CONSTRUCTION**

**Responsible Department:** Environmental Services

Condition/Mitigation Monitoring Measure: The applicant shall schedule an inspection with RMA-Environmental Services to ensure all disturbed areas have been stabilized and all temporary erosion and sediment control measures that are no longer needed have been removed. This inspection requirement shall be noted on the erosion control plan. (RMA – Environmental Services)

Compliance or Prior to final inspection, the owner/applicant shall schedule an inspection with Monitoring Action to be Performed:

### 11. WR049 - WATER AVAILABILITY CERTIFICATION

Responsible Department: Water Resources Agency

Condition/Mitigation Monitoring Measure: The applicant shall provide the Monterey County Water Resources Agency proof of water availability in the form of a complete Monterey Peninsula Water Management District Water Release Form. (Water Resources Agency)

Compliance or Monitoring Action to be Performed: Prior to issuance of any construction permit, the owner/applicant shall submit a Water Release Form to the Water Resources Agency for review and approval.

A copy of the Water Release Form can be obtained at the Monterey Peninsula Water Management District, the Water Resources Agency, or online at: www.mcwra.co.monterey.ca.us.

	PROJECT DATA	PLN130187	-AMD1
	OWNER	Kerry and Olivia Straine c/o Studio Schicketanz	
	ARCHITECT	Studio Schicketanz P.O. Box 2704 Carmel, California 93921 Phone: 831-822-9000 Fax: 831-309-9932 e-mail: jay@studioschicketanz.com Contact: Jay Auburn	
	GEOTECHNICAL	Pacific Crest Engineers Inc. 444 Airport Blvd. Suite 106 Watsonville, CA 95076 Phone: 831-722-9446 e-mail: elizabeth@pacengineering.net Contact: Elizabeth Mitchell	
Ē	CIVIL	Landset Engineers Inc. P520-B Crazy Horse Canyon Road Salinas, CA 93907 Phone: 831-443-6970 email: ggiraudo@landseteng.com Contact: Guy Giraudo	
	STRUCTURAL	Duckbrew Inc. PO Box 831 Carmel Valley, CA 93924 Phone: 831-659-3825 email: duckcfc@yahoo.com Contact: Derek Bonsper	
=12° 4600° R= 520.00° L= 115.87°	MECHANICAL/ PLUMBING	Monterey Energy Group 26465 Carmel Rancho Blvd. #8 Carmel, CA 93923 Phone: 831-372-8328 e-mail: dave@meg4.com Contact: David Knicht	
	ELECTRICAL	Ray E. Slaughter & Associates 3820 Cypress Drive, Suite 1 Petaluma, CA94954 Phone: 707-762-3310 e-mail: ray@resaengineers.com Contact: Ray Slaughter	
	LIGHTING	Ohm Lighting LLC 660 4th Street #355 San Francisco, CA 94107 Phone: 415-442-4702 e-mail: terry@ohmlight.com Contact: Terry Ohm	
	PROPERTY ADDRESS	1145 SPYGLASS HILL ROAD PEBBLE BEACH, CA 93953	
	APN LOT SIZE	008-012-005 1.013 AC (44,126 SQ.FT.)	
	LAND USE ZONING	LOW DENSITY RESIDENTIAL LDR1.5-D (CZ)	
N 80° 45'00"	WATER SOURCE SEWER PROVIDER	CAL-AM PEBBLE BEACH COMMUNITY SERVICES DIS	TRICT
ENCLOSURE	DR LOT COVERAGE CALCULATIONS Allowable (15%) (E) Existing (10%) (N) Proposed (12%)	6,619 square feet 4,440 square feet 5,461 square feet	
EXISTING DRIVEWAY	SITE COVERAGE Permeable materials Impermeable materials	3,858 square feet 3,013 square feet	
	FLOOR AREA RATIO Allowable (17.5%) Proposed (15%)	7,722 square feet 6,893 square feet	
	FLOOR AREA CALCULATIONS (E) Level 1: Utility area/ guest suite Garage Lower Level Subtotal	1,139 square feet 731 square feet 1,870 square feet	
	(E) Level 2: Main Level (E) Total w/ Garage	4.219 square feet 6,089 square feet	
	(N) Studio addition (N) Total	803 square feet 6,893 square feet	
	BUILDING HEIGHT Maximum building height	30'-0" ABOVE AVERAGE NATURAL GRADE	
	Residence Average Natural Grade Maximum Height Allowed Height	42.50' ELEV. 72.50' ELEV. (30'-0" ABOVE AVERAGE NATUF 65.00' ELEV. (20'-4" ABOVE AVERAGE NATUF	AL GRADE) AL GRADE)
	PARKING		
	Required Provided	2 SPACES / UNIT X 2 = 4 SPACES 3 GARAGE SPACES 2 OUTSIDE SPACES 5 TOTAL	
	ABBREVIATIONS (E) EXISTING (N) NEW		
	DA	АТЕ 10/17/16	SHEET
	S	CALE As indicated	۲V
ZNATANZ	a i	awn by LA	ζ
	mel, CA, 93921 831.622.9000	B NUMBER 1421	10/17/16

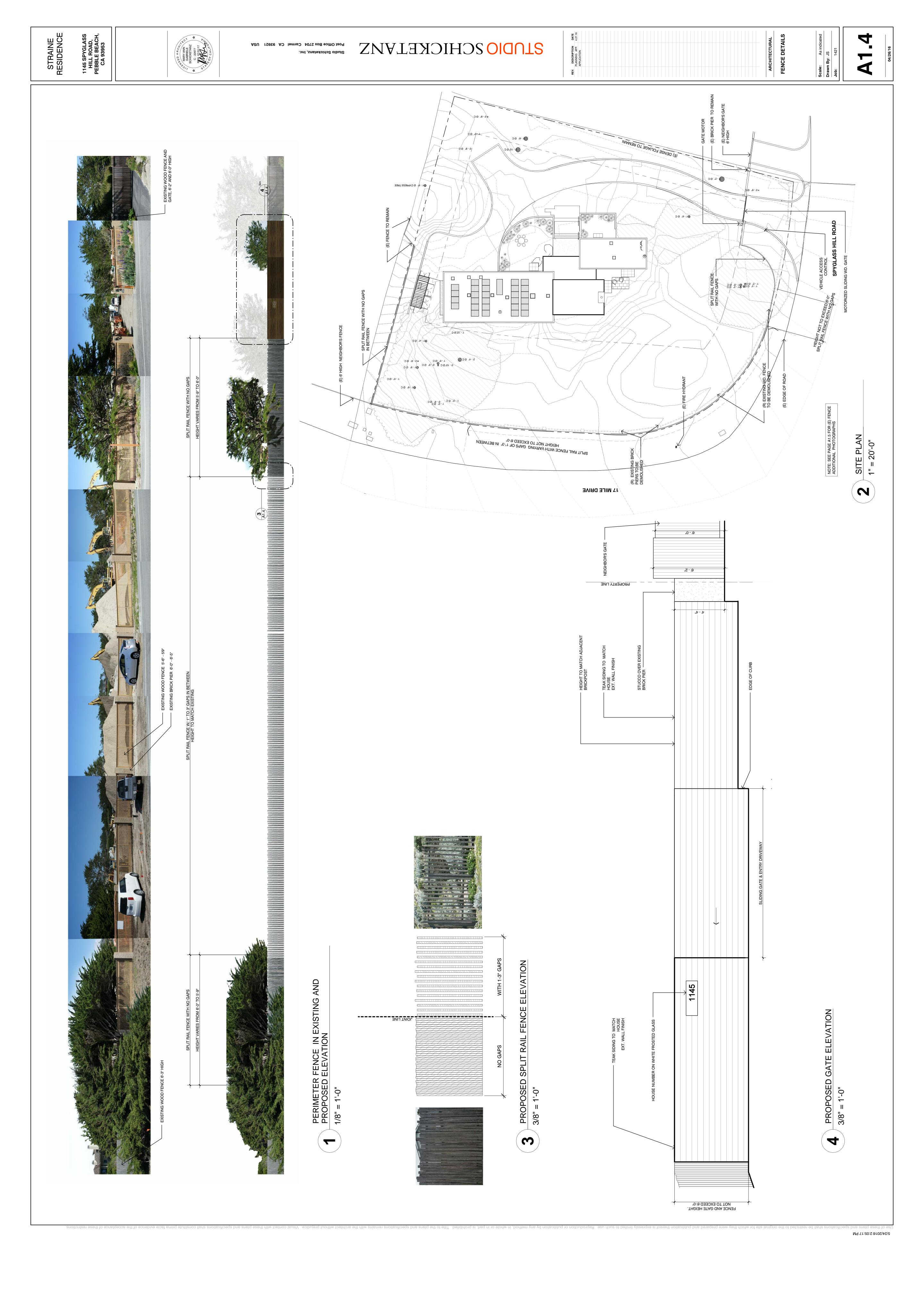
Ð

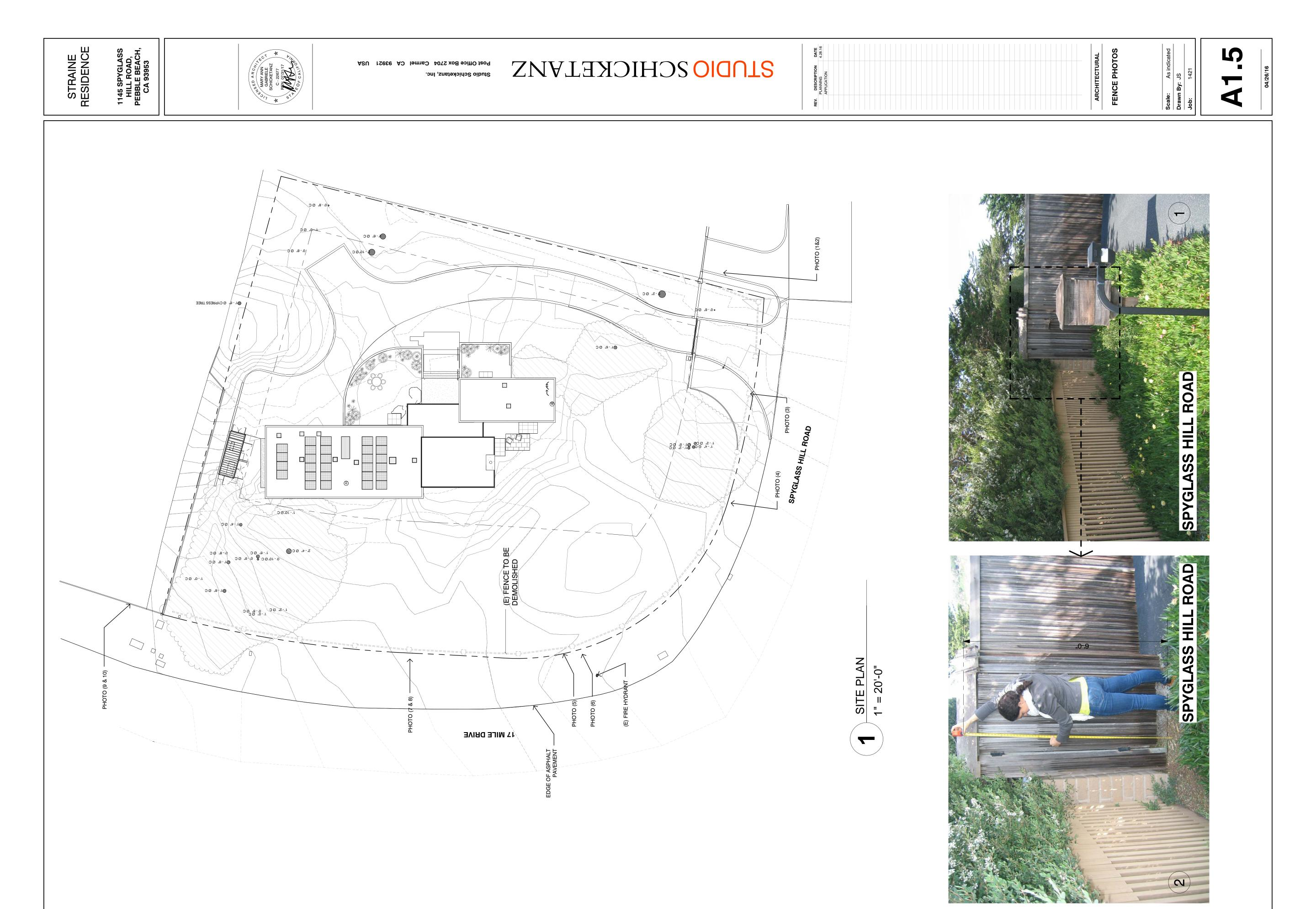




be restricted to the original site for which they were prepared and publications thereof is expliced to the acceptance of the acceptance of the secontact with these plans and specifications or publication or publication or publication or propiled. Visual constitute the exchined to the plans and specification or publication by any method, is prohibited.

10/19/2016 1:30:41 PM











Ithese plans and specifications shall be restricted to the original site for which the actination thereof and publication by any methods of the architections of the actination by any methods of



"0<sup>-</sup>,9

A CONTRACTOR OF A CONTRACT OF

CALLER AND THE PARTY OF A

An




ROAD

HLL

SPYGLASS

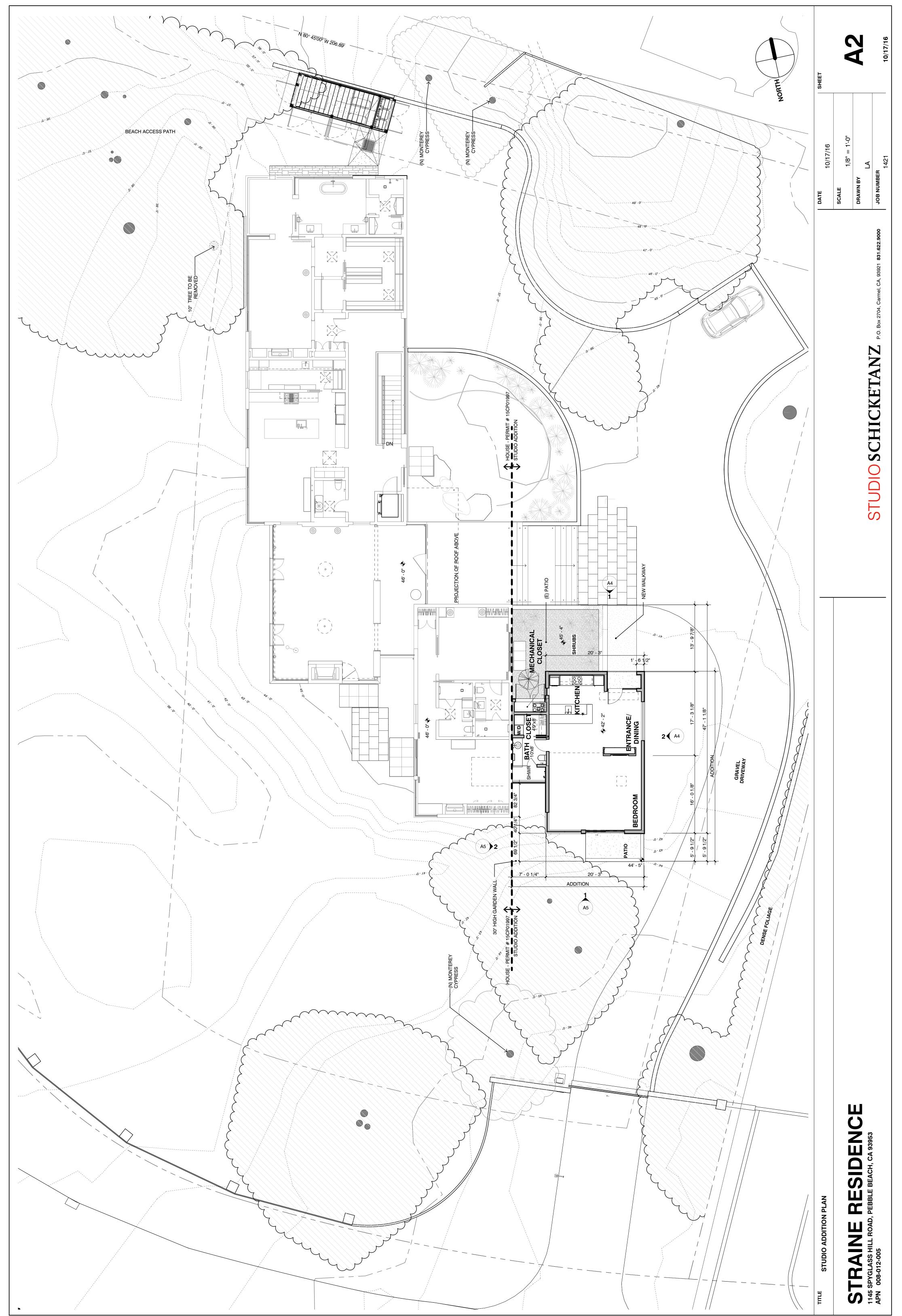
the Barris



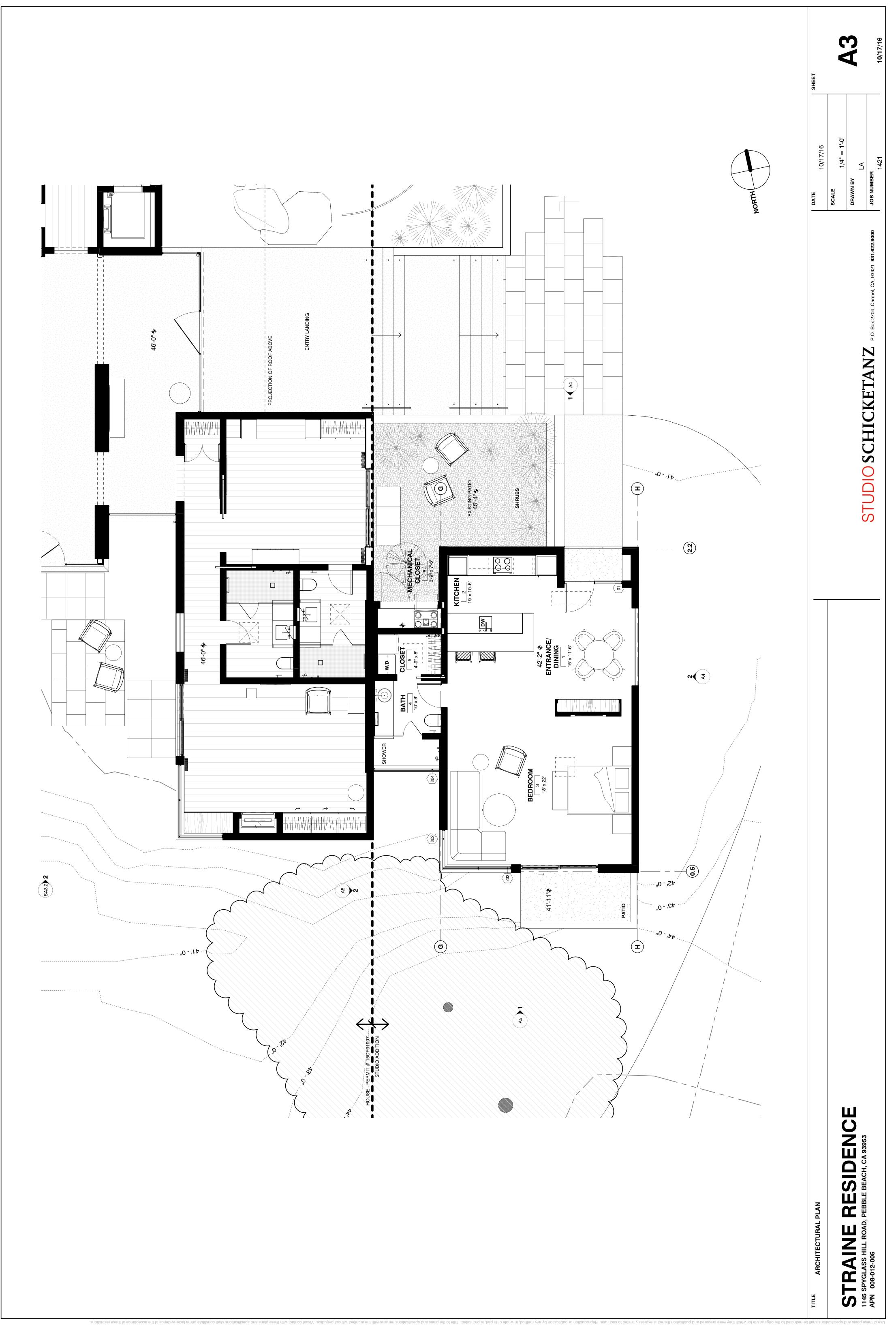


 $\checkmark$ 

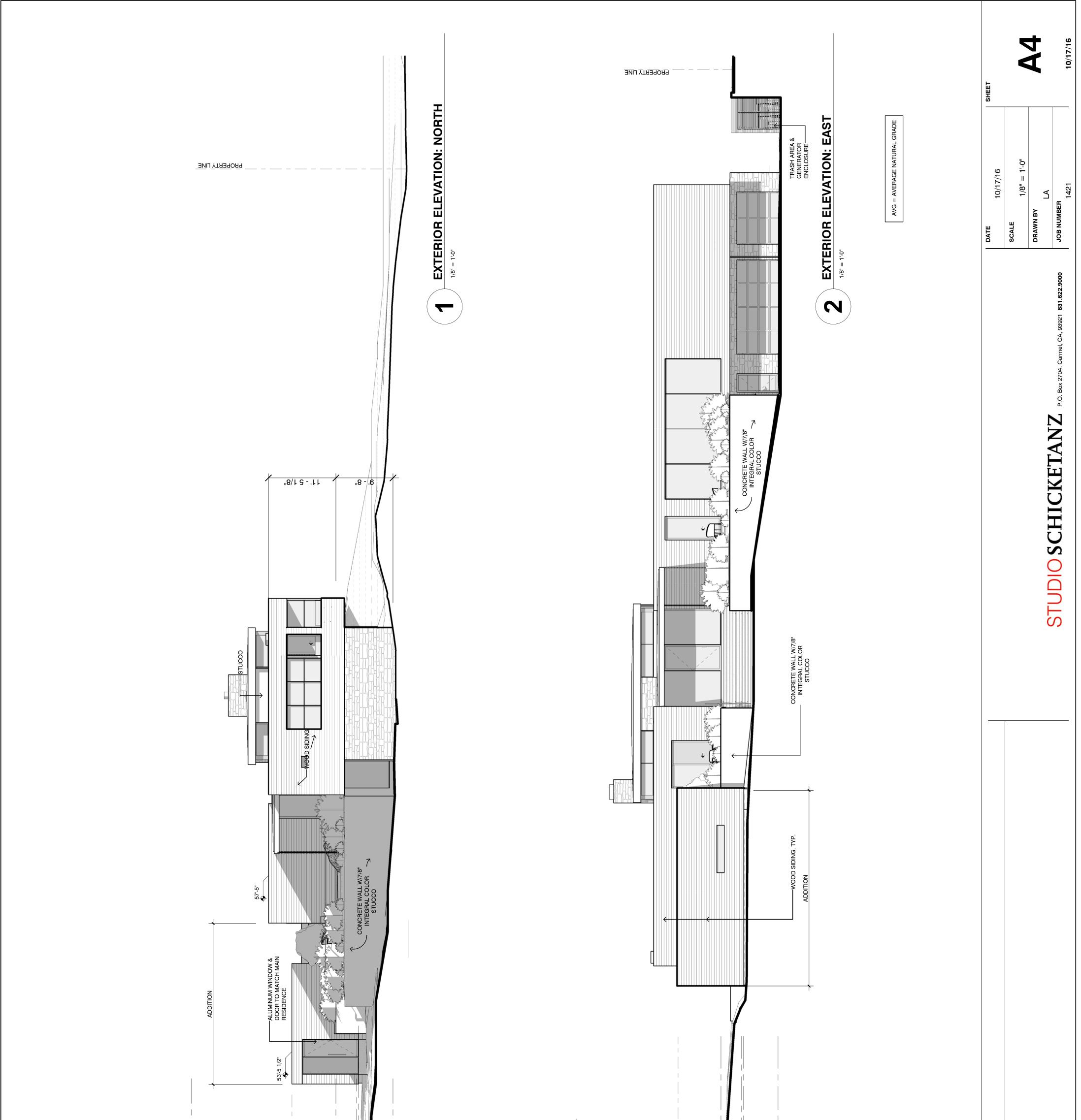
5/24/2016 2:05:45 PM

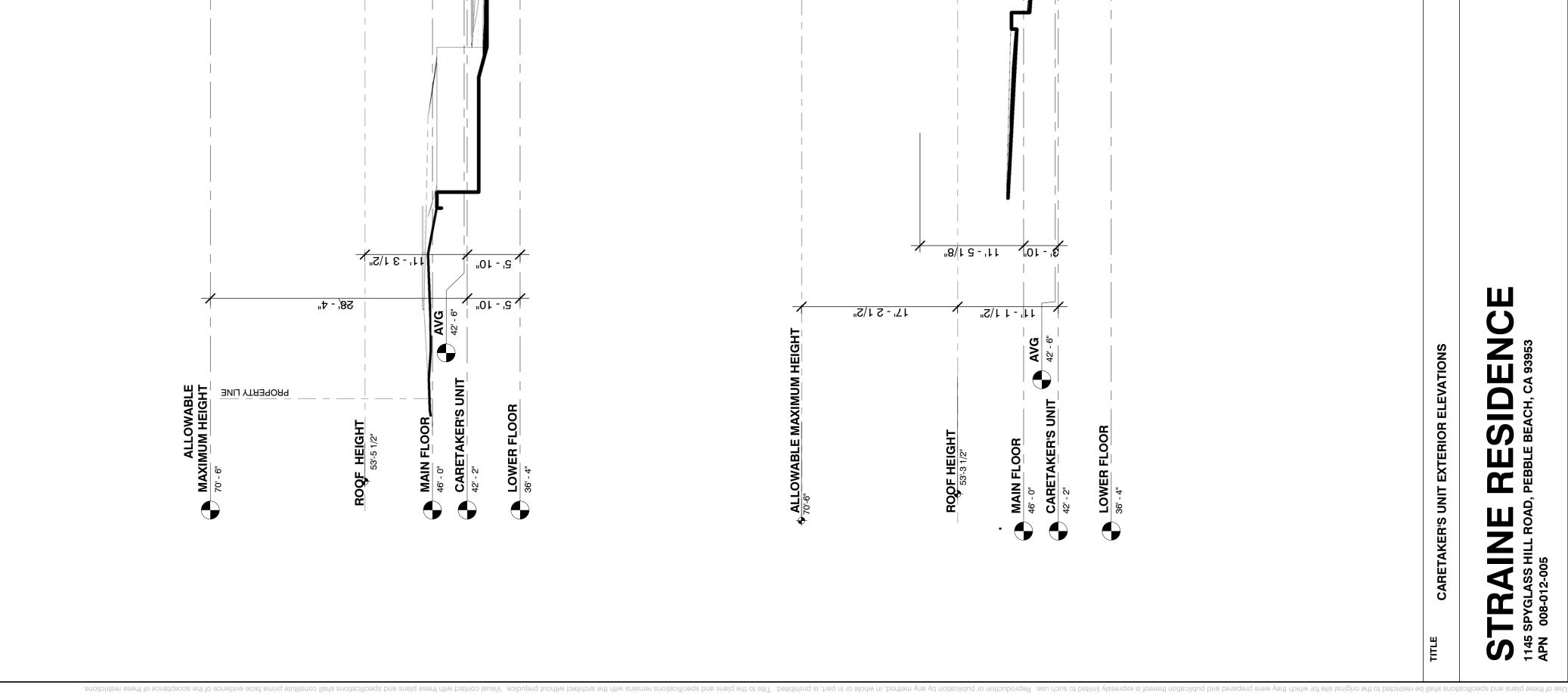


10/19/20161:31:00 PM solications shall be restricted to the original site for which they were prepared and publication thereof is expressly limited to such use. Reproduction or publications thereof is expressly limited to such use. Feproduction by any method, in whole or in part, is prohibited. Title to the original site for which they were prepared and publications thereof is expressly limited to such use. Reproduction or publications shall constricted to the original site for which they were prepared and publication thereof is expressly limited to such use. Reproduction or publications of the architect with the architect with these plans and specifications shall constribute prima facie evidence of the acceptance of these restrictions.

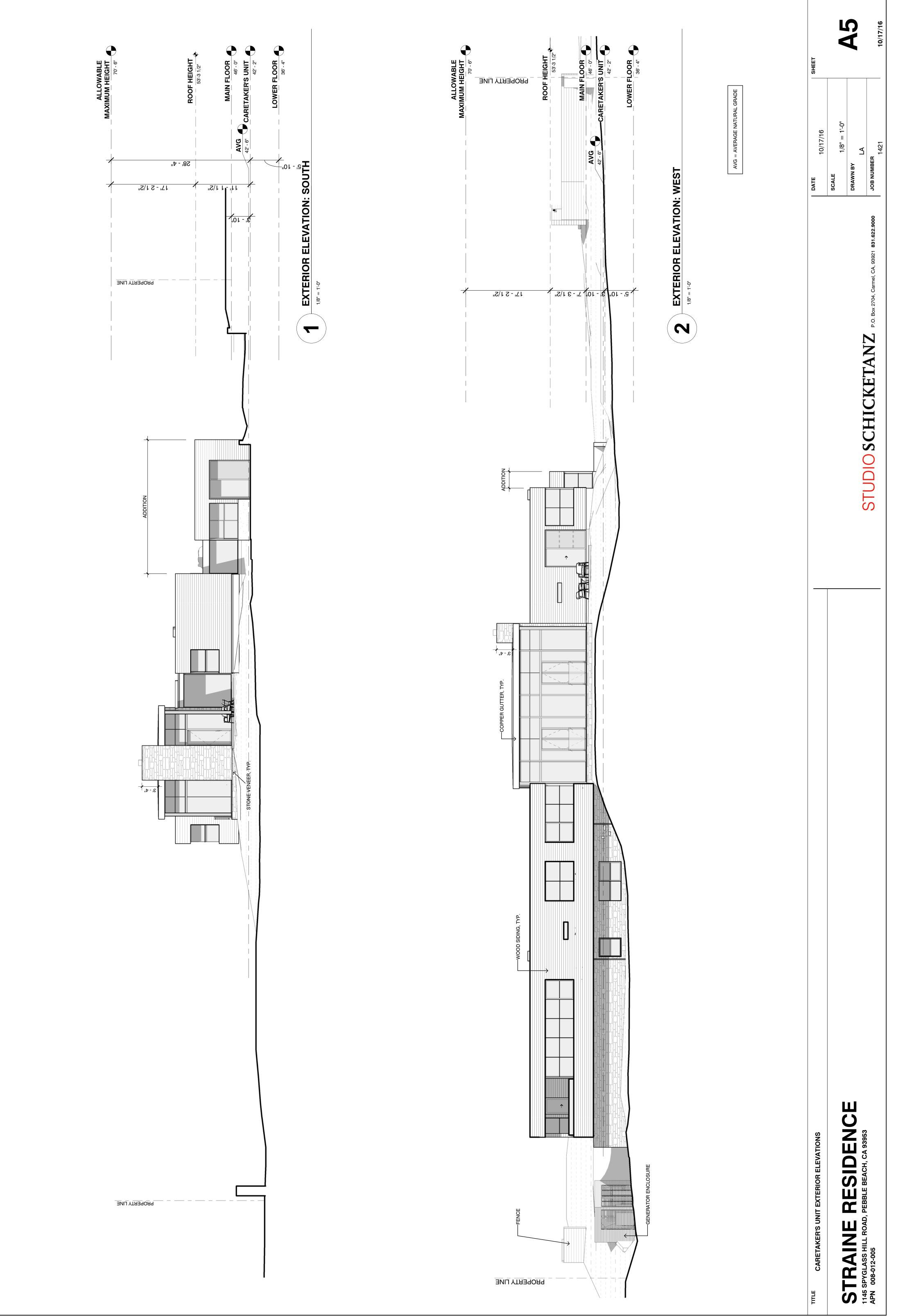


10/19/2016 1:32:30 PM





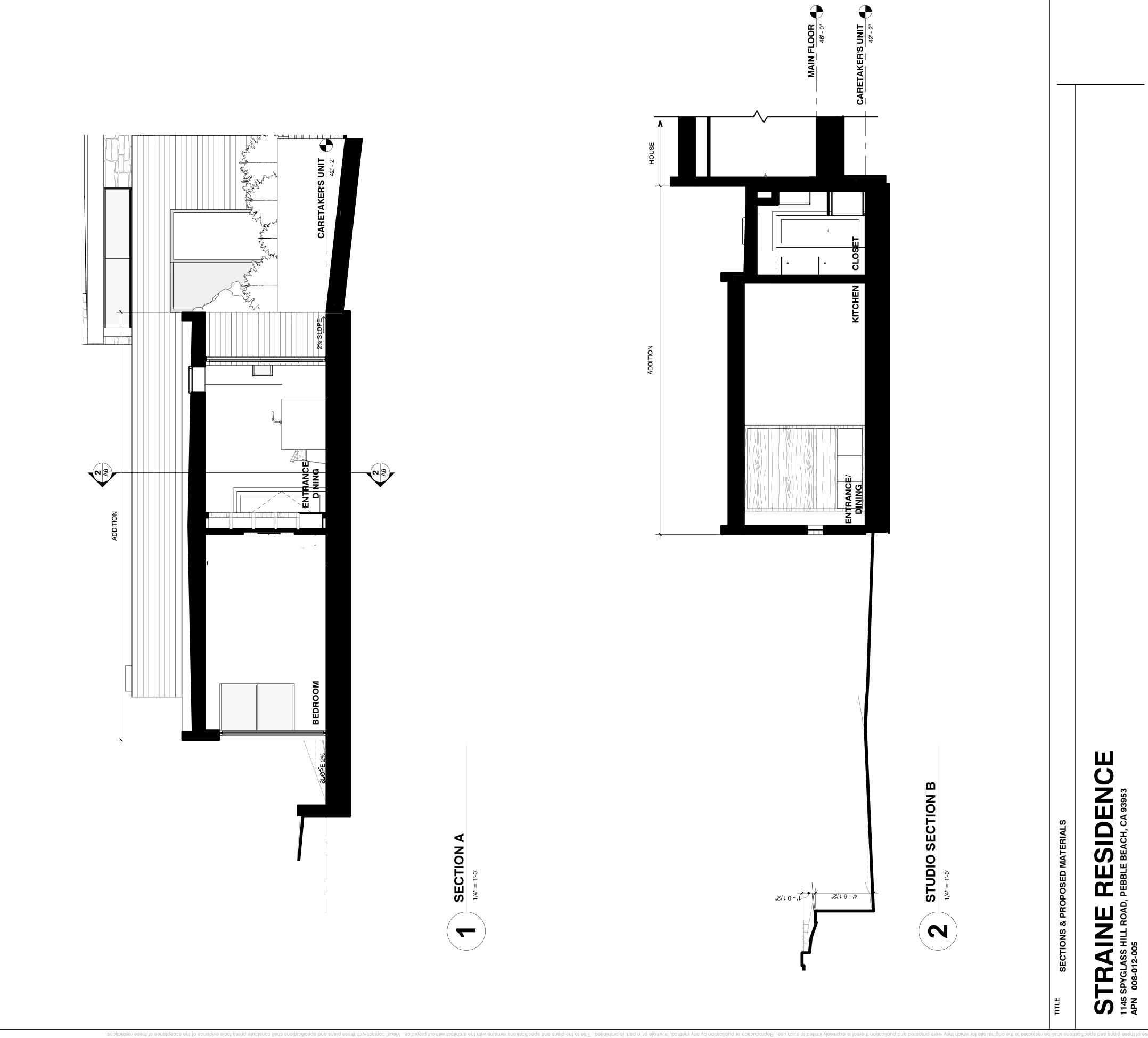
10/17/2016 7:14:44 PM

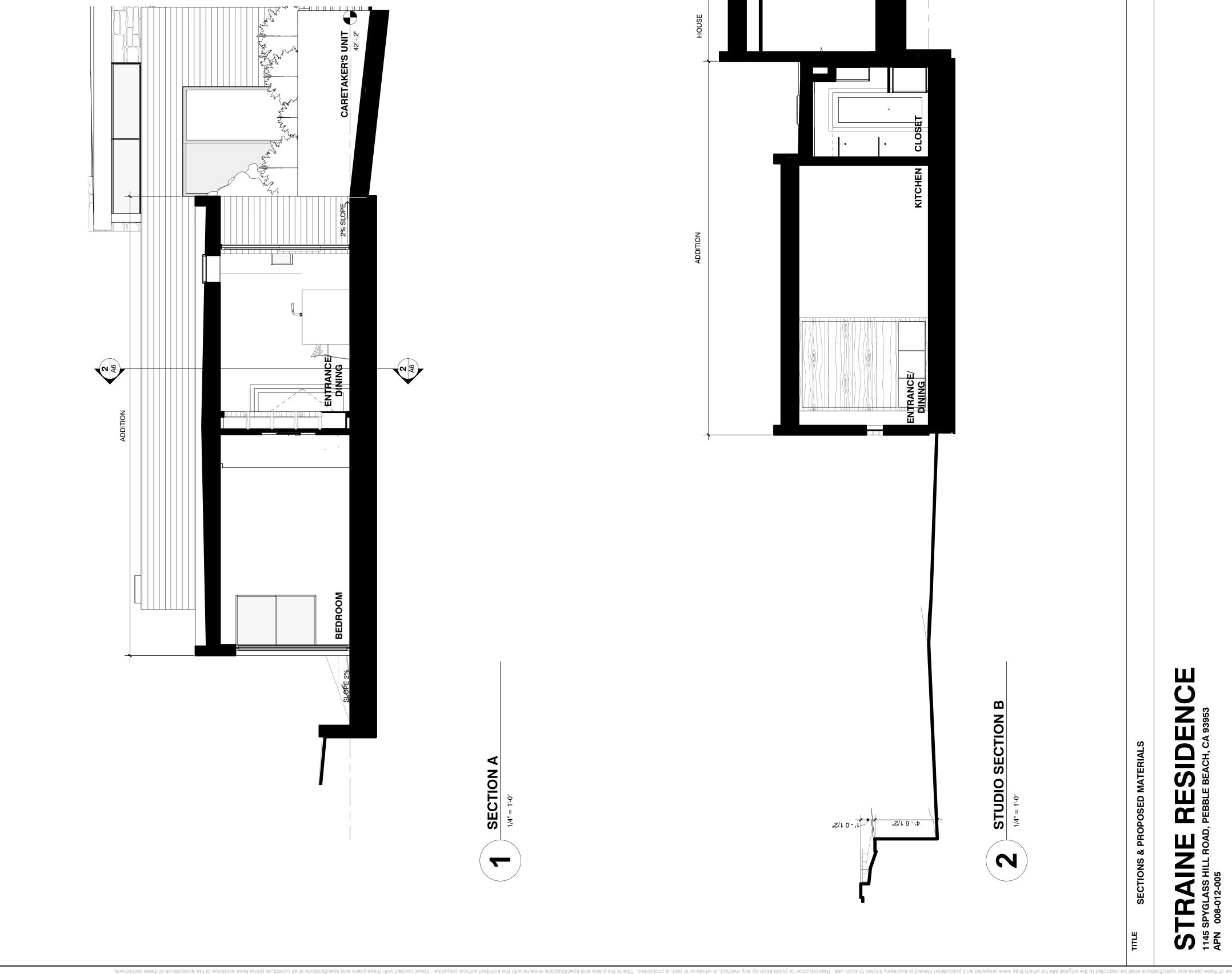


hall be restricted to the original site for which they were prepared and publication thereof is experiented to such use. The acchitect with these plans and specifications shall contact with the acchitect with the explance of the acchitect with these plans and specification or publication or publication or publication by any method, is prohibited. 10/17/2016 7:14:58 PM









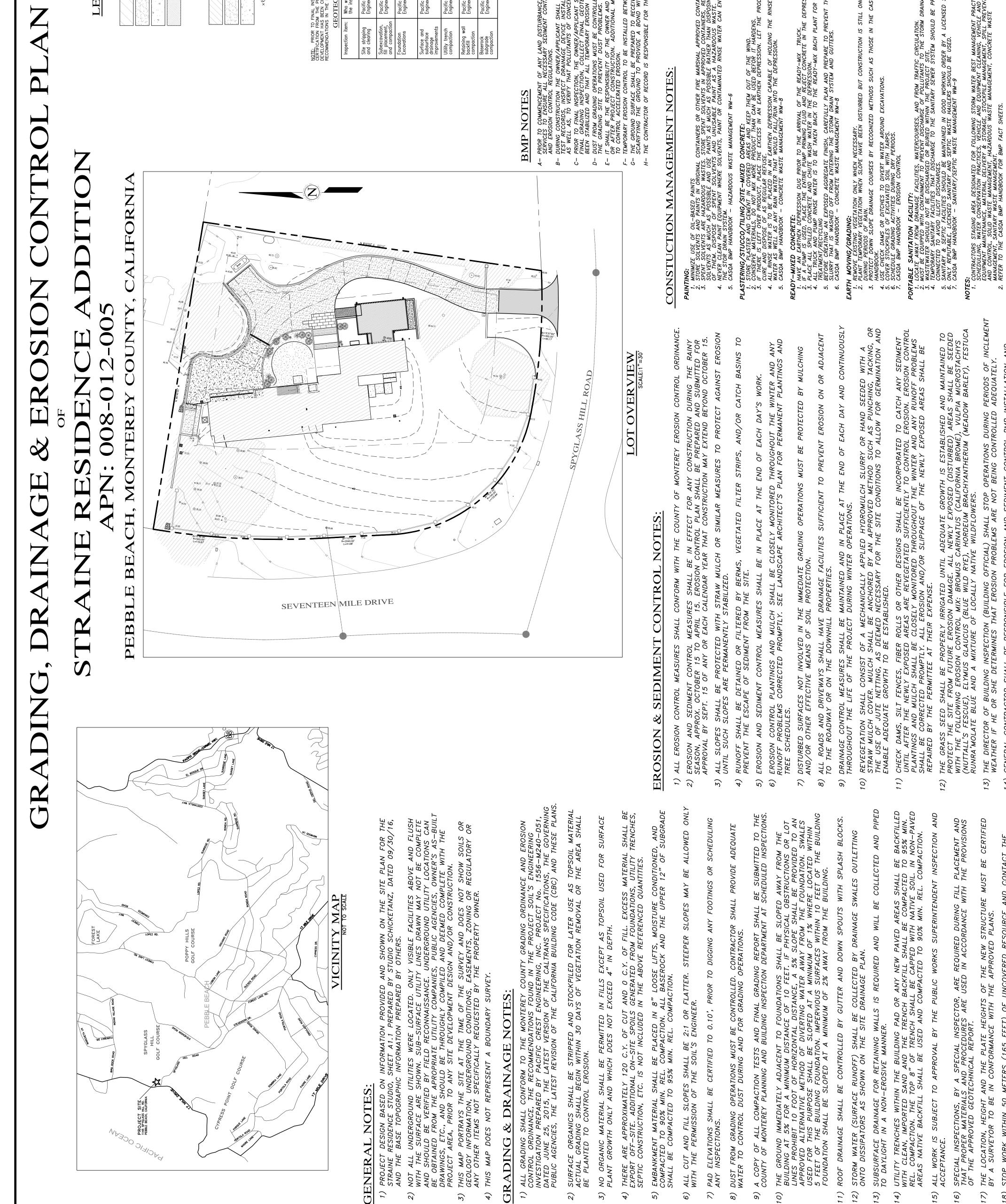
10/17/2016 7:40:55 PM







M9 81:75:1 8102\91\01



UEC DEC	

<u>CEGEND:</u>	EXISTING:	MAIN FLOOR HOUSE FOU	BASE ROCK SURFACE	CONCRETE SURFACE	ASPHALT SURFACE	NEW.
LE						

NEW:	STUDIO FOOTP	BASE ROCK SI	CONCRETE SU
			7 A 4

RINT

Ы

BASE ROCK SURFAC	CONCRETE SURFACE	SPOT ELEVATION	
	a 4	80. L	

## NOTE: PRIOR TO FINAL INSPECTION, THE OWNER/APPLICANT SHALL P CERTIFICATION FROM THE PROJECT GEOTECHNICAL ENGINEER THAT ALL DEVELOPMENT HAS BEEN CONSTRUCTED IN ACCORDANCE WITH THE BECOMMENDATIONS IN THE PROJECT SOIL, ENGINEERING INVESTIGATION.

ECUMMENDATIONS IN THE PROJECT SUL ENGINEERING INVESTIGATION. GEOTECHNICAL INSPECTION SCHEDULE	Date completed:								
	Inspection completed by:								
	When the Inspection is to be completed:	Beginning of Project	Throughout grading operations	Prior to placement of forms and reinforcing steel	Prior to trench backfill	During backfill operations	During backfill operations	Prior to pavement installation	
	Who will conduct the inspection:	Pacific Crest Engineering	Pacific Crest Engineering	Pacific Crest Engineering	Pacific Crest Engineering	Pacific Crest Engineering	Pacific Crest Engineering	Pacific Crest Engineering	
	Inspection item:	Site stripping and clearing	Subexcavation, fill placement, and compaction	Foundation Excavations	Surface and subsurface drainage improvements	Utility trench compaction	Retaining wall backfill compaction	Baserock subgrade compaction	

SHALL SCHEDULE AN INSPECTION WITH RMA-ENVIRONMENTAL THE PROJECT IS COMPLIANT WITH MONTEREY COUNTY GRADII OF ANY LAND DISTURBANCE, THE OWNER/APPLICANT NECESSARY SEDIMENT CONTROLS ARE IN PLACE AND

ENVIRONMENTAL SERVICES TO UPDATE COMPACTIO. AND EFFECTIVENESS OF BMP'S INSTALLED, THE

O CONDUCT A D AREAS HAVE E BEEN REMOVEL EQUIPMENT ON NTAL SERVICES TO T ALL DISTURBED GER NEEDED HAVE I KEEP ADEQUATE EI Η

' THE OWNER AND THE PERMITEE TO ENSURE THAT EROSION DOES NOT OCCUR FROM AN ACTIVITY DURING N. ADDITIONAL MEASURES, BEYOND THOSE SPECIFIED, MAY BE REQUIRED AS DEEMED NECESSARY

**..COAEB SHEET..** AND 115. MATER UNSUITABLE OTHER AND TOPSOIL KIL 15. GETATION,

GRADING, DRAINAGE & EROSION CONTROI GRADING SECTIONS, STANDARD PLANS AND CONSTRUCTION DETAILS

COVER SHEET EXISTING CONDITIONS/STUD

SHEET C1 SHEET C2 SHEET C3 SHEET C4

INDEX

DRAINAGE

SECONDARY: ARCHITECT STUDIO SCHICKETANZ ATTN: MR. ALEM DERMICEK P.O. BOX 2704 CARMEL, CA 93921 PH (831)622-9000

CONTACT INFORMATION

PRIMARY: OWNER KERRY AND OLIVIA STRAIN C/O STUDIO SCHICKETANZ

TED FOR FOLLOWING STORM WATER BEST MANAGEMENT PRACTICES PRACTICES, VEHICLE AND EQUIPMENT CLEANING, VEHICLE AND IELIVERY & STORAGE, STOCKPILE MANAGEMENT, SPILL PREVENTION MENT, HAZARDOUS WASTE MANAGEMENT, CONCRETE WASTE

SHEETS.

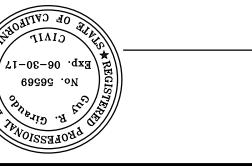
EROSION AND SEDIMENT CONTROL BMP INSTALLATION AND TO COUNTY RMA-ENVIRONMENTAL SERVICES PRIOR TO BEG. WORK.

GENERAL CONTRACTOR SHALL BE RESPONSIBLE FOR MAINTENANCE AND SHALL PROVIDE FULL PARTICULARS


14)

SHEET DATE Р SITE LOCATION: 1145 SPYGLASS HILL PEBBLE BEACH, CA | P RELEASED AMS

SHEETS











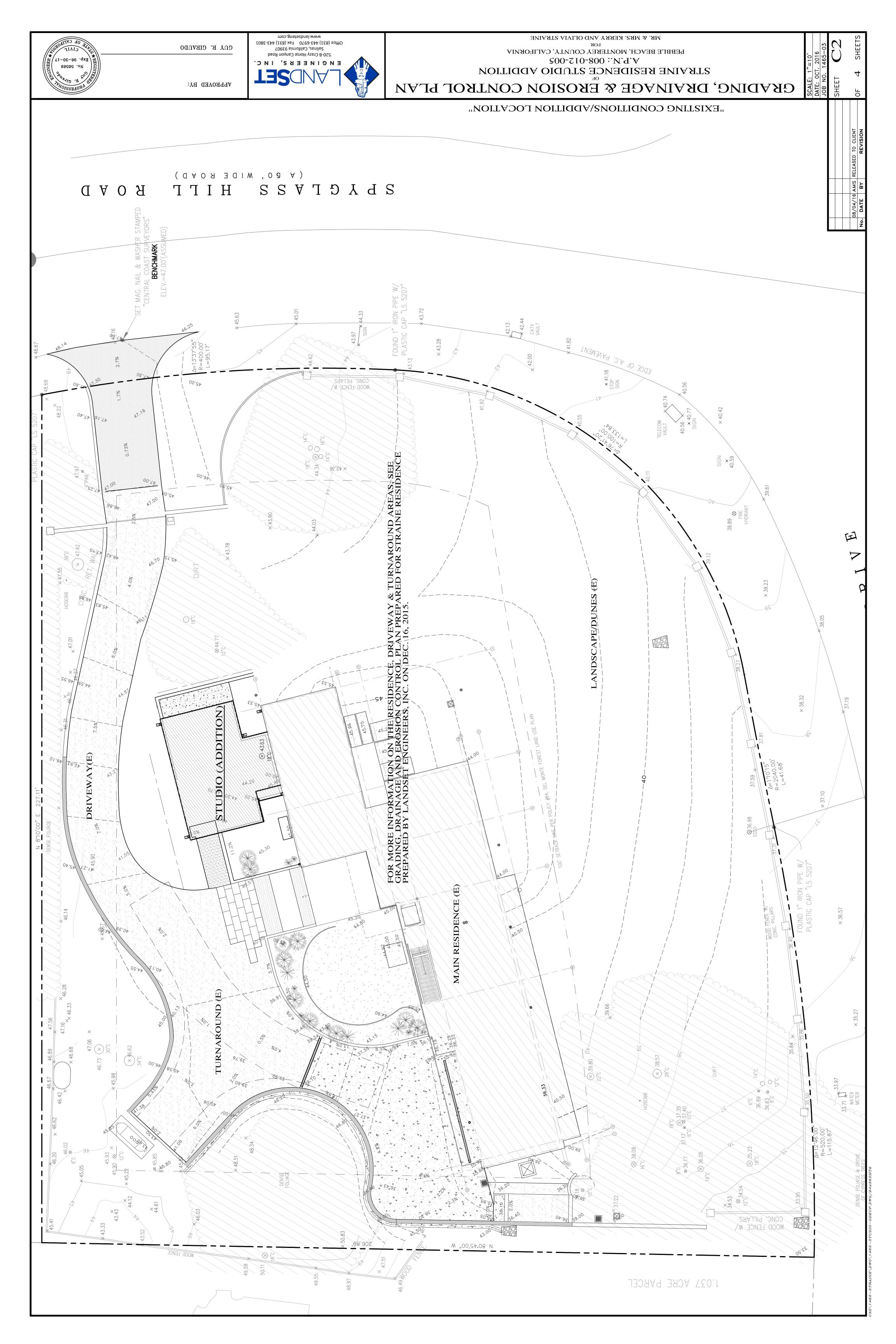
### GENERAL

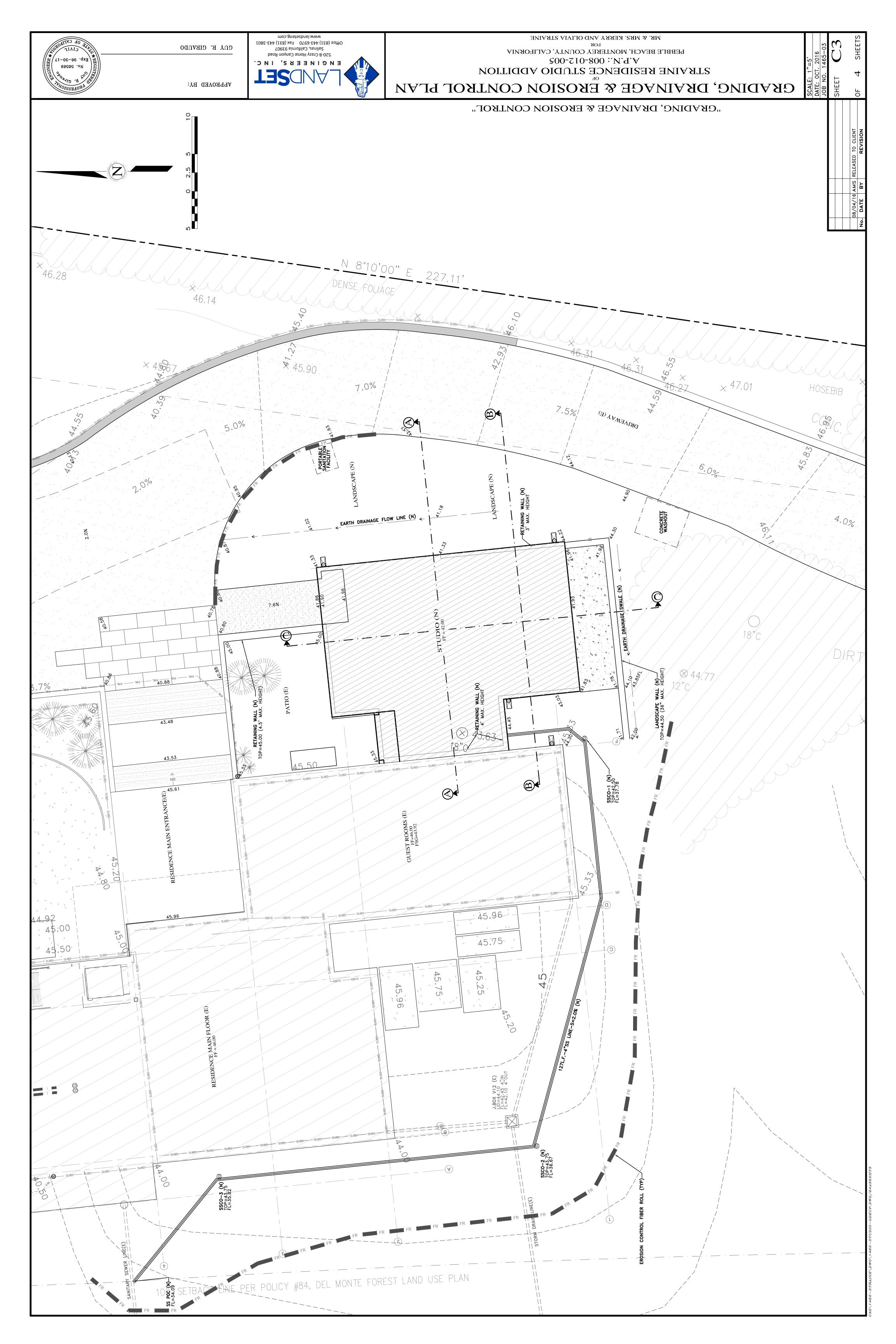
- い
- $\widehat{\mathcal{S}}$ 
  - 3


# **GRADING &**

- 7
- 5
- 4
- 5)

- 9)
- THE GROUND IMMEDIATELY ADJACENT TO FOUNDATIONS SHALL BE SLOPED AWAY FROM THE BUILDING AT 5% FOR A MINIMUM DISTANCE OF 10 FEET. IF PHYSICAL OBSTRUCTIONS OR LOT LINES PROHIBIT 10 FOOT OF HORIZONTAL DISTANCE, A 5% SLOPE SHALL BE PROVIDED TO AN APPROVED ALTERNATIVE METHOD OF DIVERTING WATER AWAY FROM THE FOUNDATION. SWALES USED FOR THIS PURPOSE SHALL BE SLOPED AT A MINIMUM OF 1% WHERE LOCATED WITHIN 5 FEET OF THE BUILDING FOUNDATION. IMPERVIOUS SURFACES WITHIN 10 FEET OF THE BUILDING FOUNDATION SHALL BE SLOPED AT A MINIMUM OF 1% WHERE LOCATED WITHIN FOUNDATION SHALL BE SLOPED AT A MINIMUM OF 1% WHERE LOCATED WITHIN 10)
  - - 12)
- 13)
- 14) UTILITY TRENCHES WITHIN THE BUILDING PAD OR ANY NEW PAVED AREAS SHALL BE BACKFILLED WITH CLEAN, IMPORTED SAND AND THE TRENCH BACKFILL SHALL BE COMPACTED TO 95% MIN. REL. COMPACTION. THE TOP 8" OF TRENCH SHALL BE CAPPED WITH NATIVE SOIL. IN NON-PAVED AREAS NATIVE BACKFILL SHALL BE USED AND COMPACTED TO 90% MIN. REL. COMPACTION.
  - 15)
- 16)
- 17)
- THE LOCATION, HEIGHT AND THE PLATE HEIGHTS OF THE NEW STRUCTURE MUST BE CERTIFIED BY A SURVEYOR TO BE IN CONFORMANCE WITH THE APPROVED PLANS. STOP WORK WITHIN 50 METERS (165 FEET) OF UNCOVERED RESOURCE AND CONTACT THE MONTEREY COUNTY RMA PLANNING DEPARTMENT AND A QUALIFIED ARCHAEOLOGIST IMMEDIATELY IF CULTURAL, ARCHAEOLOGICAL, HISTORICAL, OR PALEONTOLOGICAL RESOURCES ARE UNCOVERED. -STRAINE\DWG\1465-STUDIO-GDECP.DWG/24386SHT1 18)







This page intentionally left blank