Attachment F

This page intentionally left blank.

MICHAEL D. CLING

Attorney at Law 313 Main Street, Suite D Salinas, California 93901 Telephone (831) 771-2040 Fax (831) 771-2050 Email: mdc@michaelcling.com



October 1, 2019

Nadia Garcia Resource Management Agency County of Monterey 1441 Schilling Place South 2nd floor Salinas, CA 93901

Re: Farmland Security Zone Application (Jensen) <u>A.P. No. 207-031-003</u>

Dear Nadia:

The justification for allowing the 70.95 acre parcel to be the subject of a Farmland Security Zone Contract is as follows. The subject property is a parcel located on Hitchcock Road in the midst of the Blanco Area of the Salinas Valley which comprises the most productive and valuable vegetable row crop farmland in the Salinas Valley. A substantial number of the agricultural parcels in the immediate vicinity of the subject property are less than 100 acres in size, including those that immediately surround the subject property. Assessor parcel maps and sizes are included with this submittal to demonstrate a pattern of parcelization of agricultural parcels less than 100 acres in size.

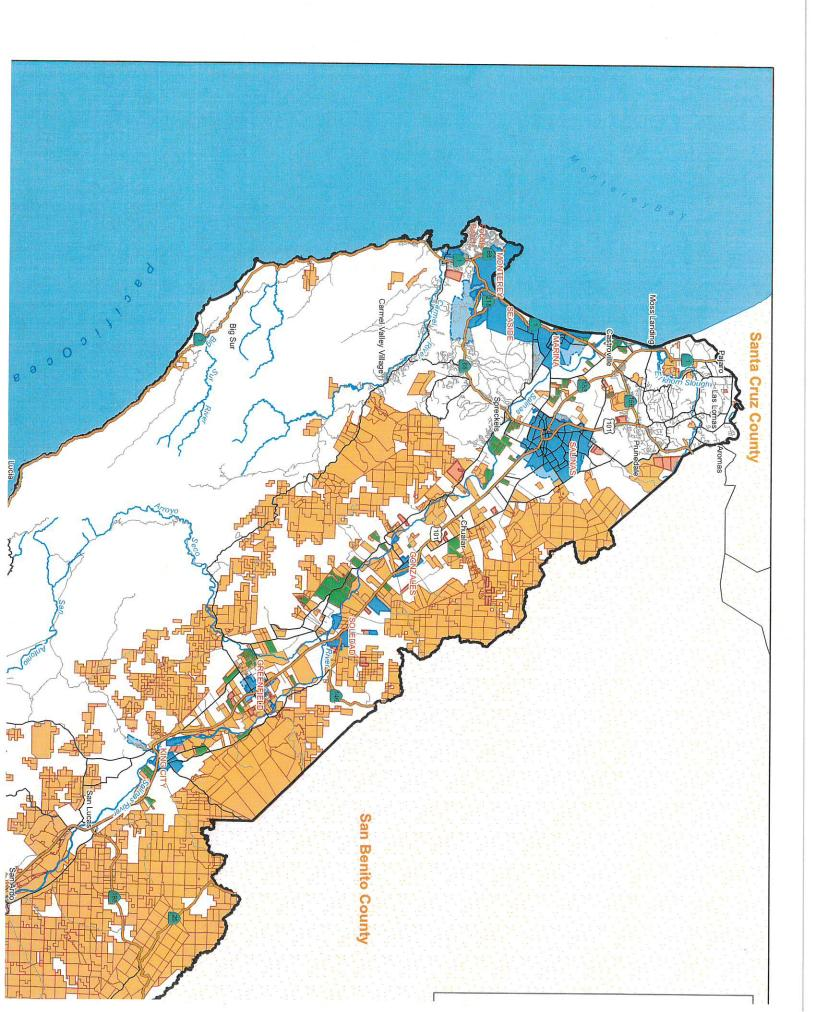
In addition, we include a excerpt from Monterey County General Plan Figure No. AWCP4 which shows the parcels in the Blanco Area which have been included in Williamson Act or Farmland Security Zone Contracts, many of which are less than 100 acres in size. Those parcels are listed in an enclosed attachment.

Accordingly, the unique character of the Blanco Area in terms of its value as productive farmland, its pattern of parcelization less than 100 acres, and the prior approval of Williamson Acts/Farmland Security Zones Contracts for other parcels of less than 100 acres in the area warrant approval for the Jensen parcel.

Very truly yours. Michael D. Cling

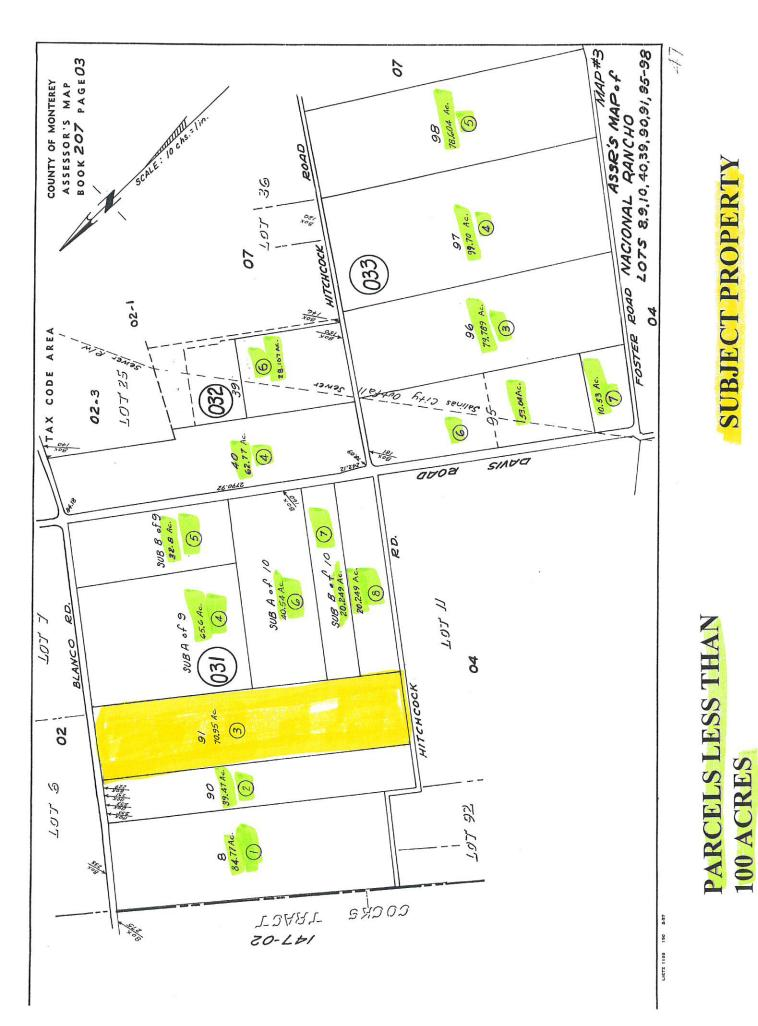
MDC/mmb

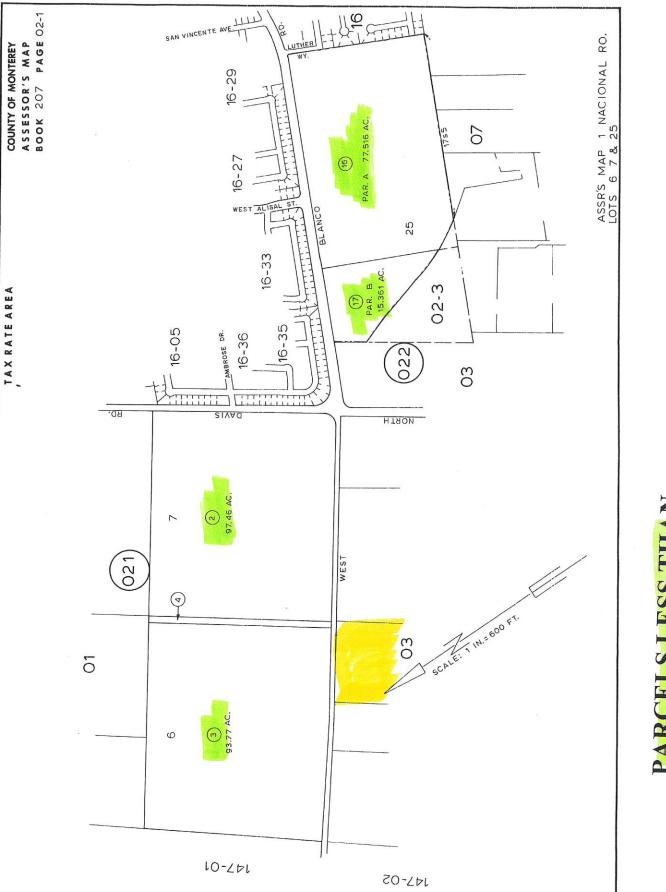
cc:	Steve Jensen
	Allan Jensen
	Daryl Jensen



Assessor Parcel No.	FSZ No.	Acreage
147-011-017	09-008	. 94.8
147-011-029	09-008	·
414-041-005	2007-006	55.40
414 010 001	05.000	00.05
414-012-001	05-008	92.87
414-012-005	00-013	29.46
414-013-006	00-013	24.34
414-013-007	00-013	· · · · · · · · · · · · · · · · · · ·
414-013-026	00-013	85.23
414-013-027	00-013	
414-013-028	00-013	
414-013-029	00-013	
414 012 000		~~~~~
414-013-009		95.23

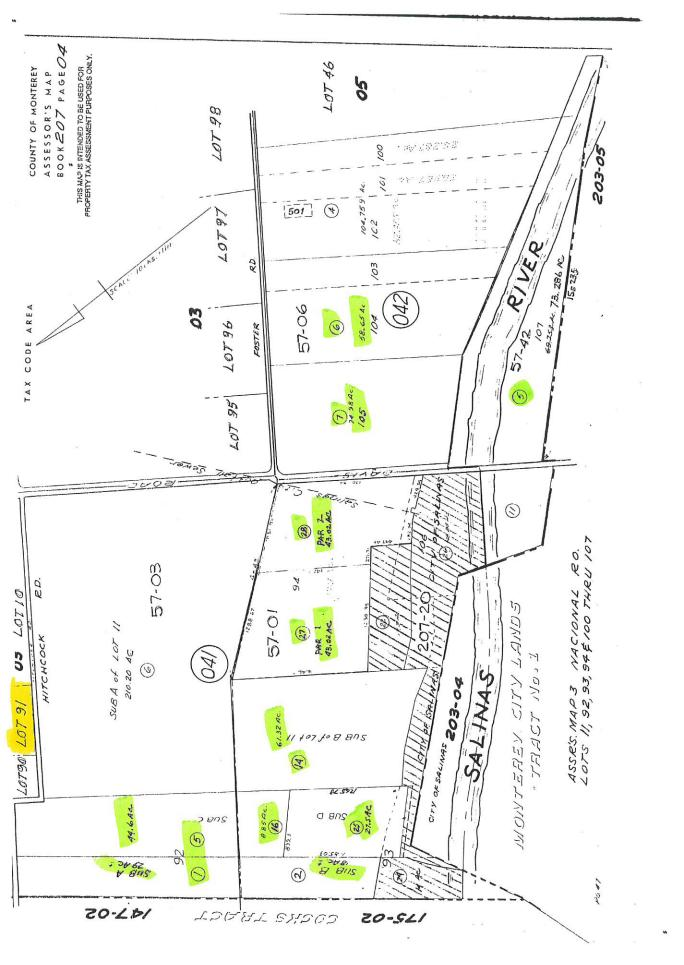
•





SUBJECT PROPERTY

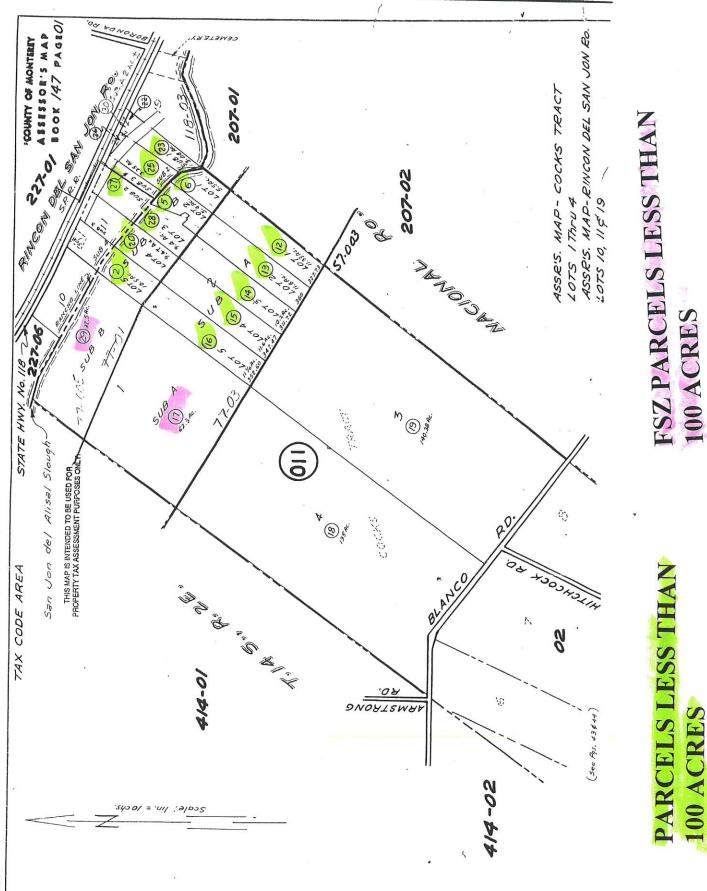
PARCELS LESS THAN 100 ACRES



*

PARCELS LESS THAN 100 ACRES

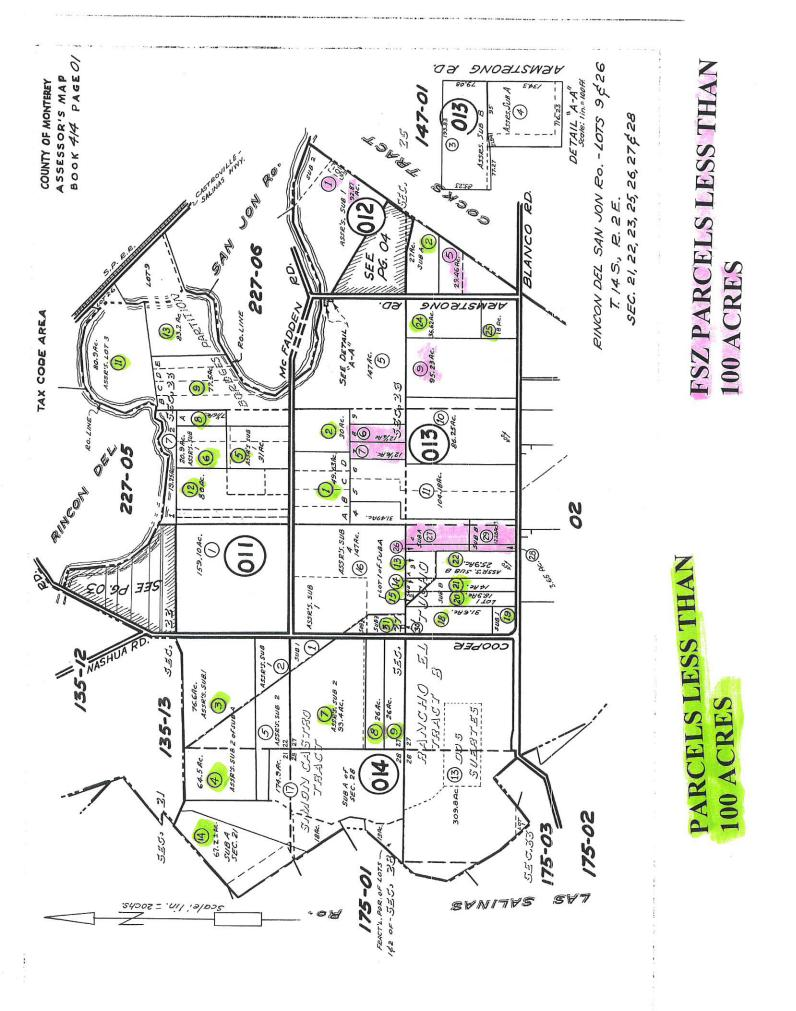


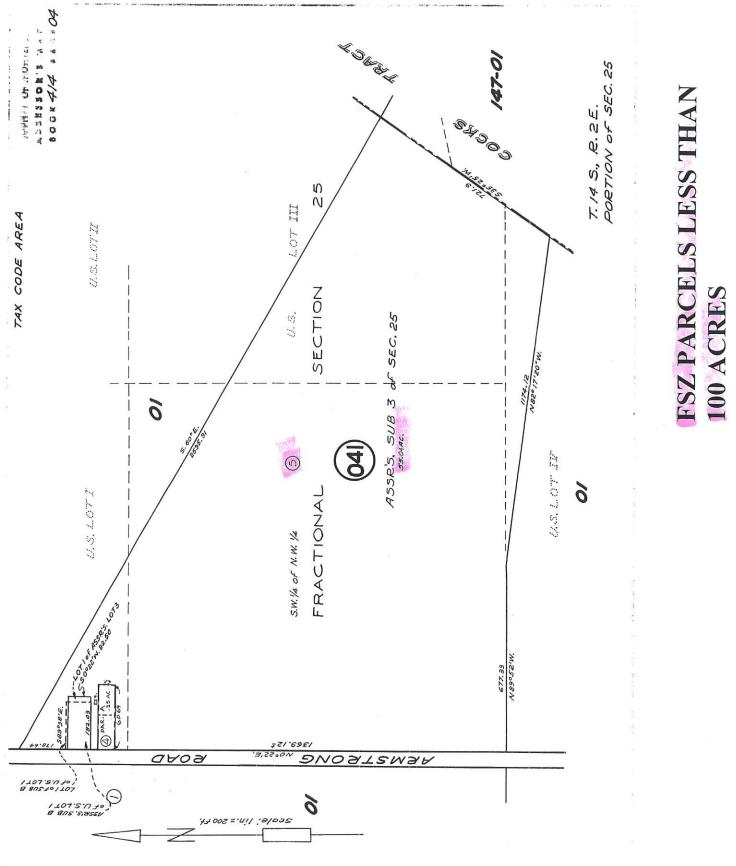


Ide HIDITIG

**

100 ACRES





This page intentionally left blank