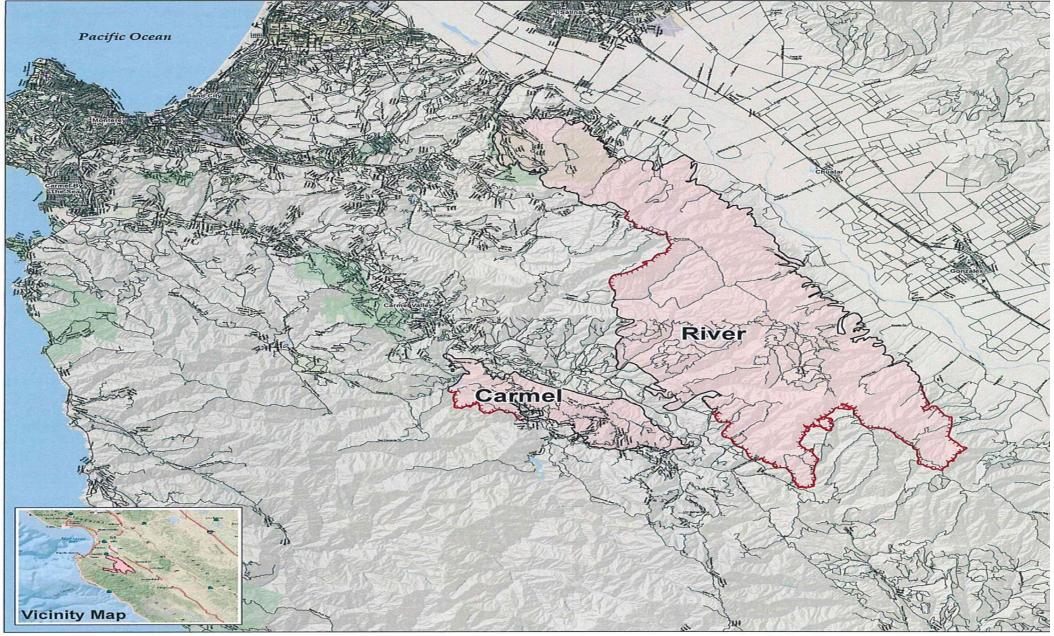
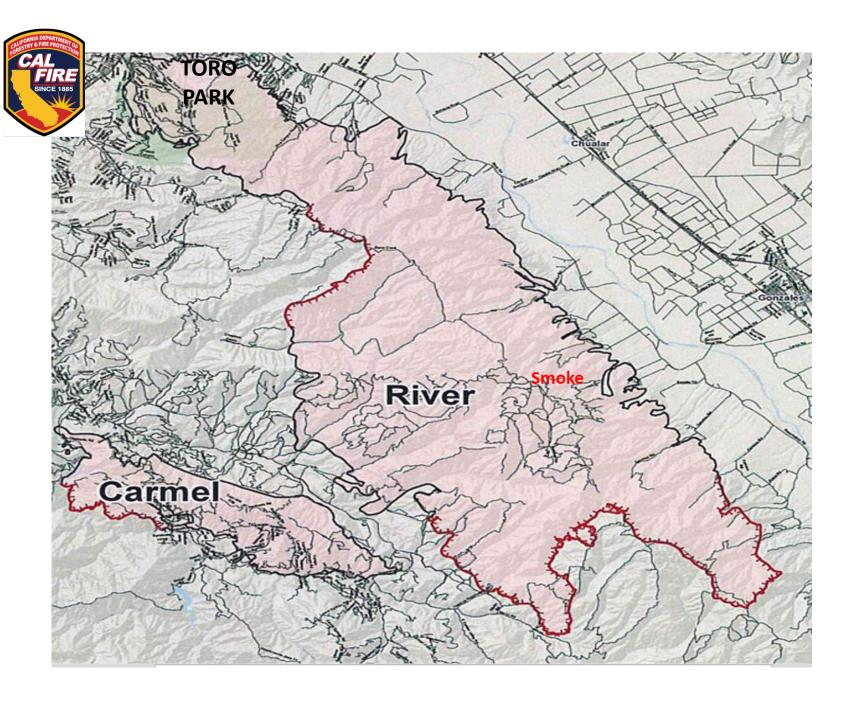




## RIVER & CARMEL FIRE MAP





## **RIVER FIRE**

• Acreage: **48,088 Acres** 

• Containment: **96**%

Structures Damaged:13

- Structures Destroyed:30
- Keep fire within Perimeter
- Reinforce Contingency Lines
- Tactical Patrol
- Mop up



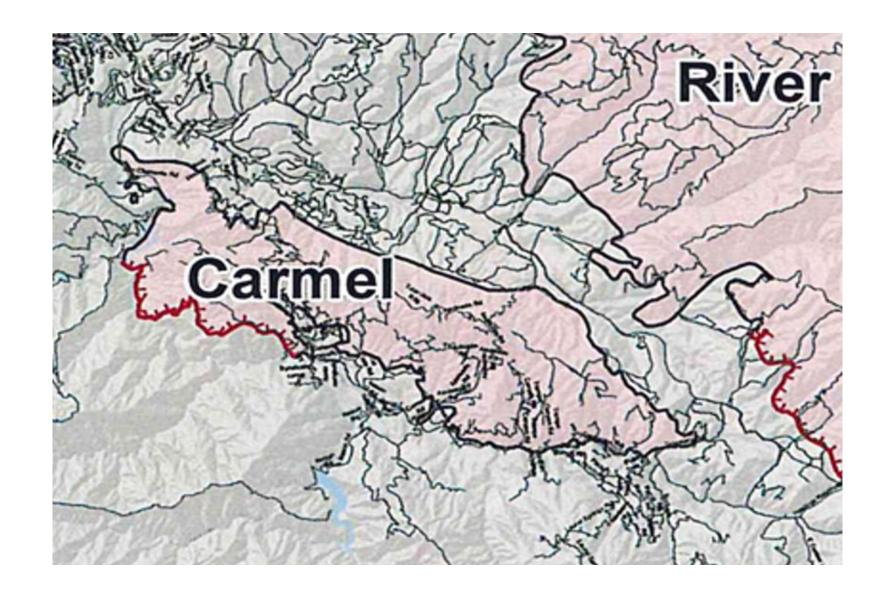
## CARMEL FIRE

• Acreage: **6,905 Acres** 

• Containment: 98%

• Structures Damaged: 7

- Structures Destroyed:73
- Keep fire within Perimeter
- Reinforce Contingency Lines
- Tactical Patrol
- Mop up





## RIVER & CARMEL FIRE OBJECTIVES

- Transition the incident from CAL FIRE Team 1 to CAL FIRE BEU (8/31/20)
- Continue:
  - 24 hour Shifts
  - Reinforce & improve Containment Lines
  - Tactical Patrol
  - Mop up

- Fire Suppression Repair
  - Private Property
  - Lands
- Backhaul Hose & Equipment
- Demobilization of resources
- Allow for Property Utility repairs
- Updates:Facebook/Twitter.
  https://www.facebook.com/CALFIREBEU/
  https://twitter.com/calfirebeu
  - formation Line (831) 647-625.