Attachment C



MINUTES Spreckels Neighborhood Design Review Committee Wednesday, August 21, 2019


 Meeting calle Roll Call 	d to order by Riley	at /53 pm
Members Pro	esent: Ruley Scott Her	mmyser, Jana Heer Glowar
Members Ab	sent:	RECEIVED
Approval of I	Minutes: 17, 2019 minutes	AUG: 2 2 2019 MONTEREY COUNTY RESOURCE MANAGEMENT AGENCY LAND USE DIVISION
Motion:	Scott Hennings en	(LUAC Member's Name)
Second:	Jana Noon- Morris	(LUAC Member's Name)
Ayes:	3 Chiley, Henning	sen, Heer Glowacki)
Noes:	Ó	
Absent:	0	
Abstain:		
Public Com purview of th	ments: The Committee will receive public Committee at this time. The length of i	lic comment on non-agenda items that are within the individual presentations may be limited by the Chair.
	nom	

5. Scheduled Item(s)




6. Other Items:

A)	Preliminary	Courtesy	Presentations	by.	Applicants	Regarding	Potential	Projects
----	-------------	----------	---------------	-----	------------	-----------	-----------	-----------------



B) Announcements





Minutes taken by:

Action by Land Use Advisory Committee Project Referral Sheet

Monterey County RMA Planning 1441 Schilling Place 2nd Floor Salinas CA 93901 (831) 755-5025



			AU6 2 2 2019	
Advisory Committee: Sp	oreckels		MONTEREY COUNTY RESOURCE MANAGEMENT AGENCY LAND USE DIVISION	
1. Project	Name: SMIT	TH MICHAEL ANTHONY & I	RADER ROSANA	
File Nu	ımber: PLN	190255		
Assessor's Parcel Nu	umber: 177-0	061-003-000		
Project Lo	cation: 99 SI	ECOND ST SPRECKELS		
Project Pl	anner: ELIZ	ABETH GONZALES		
Area	a Plan: GRE	ATER SALINAS AREA PLAN		
Project Descr	Project Description: Design Approval to allow a solId wood fence along the property, from 3 feet in height to 4 feet.			
Recommendati	ion To: DIRE	ECTOR OF RMA PLANNING		
(Please include the names of	of the those pr	,		
- Car jura co	2300 300 2	(30)		
Was a County Staff/Repre	sentative pres	sent at meeting?	(Name)	
PUBLIC COMMENT:				
Name		Site Neighbor?	Issues / Concerns (suggested changes)	

The state of the s	Name	Site Nei	ghbor?	Issues / Concerns (suggested changes)		
- Company of the Control of the Cont		YES	NO			
Thromas of the formand of the format of the first of the	Ed Talishemer			Safety concern, too high		

Name	Ye,	no	Usue
Cheayl Camany			saflety, to tall
Row Entwood			too tall
Chuck Loss			needs to be removed and red-taged

LUAC AREAS OF CONCERN

Concerns / Issues (e.g. site layout, neighborhood compatibility; visual impact, etc)	Policy/Ordinance Reference (If Known)	Suggested Changes - to address concerns (e.g. relocate; reduce height; move road access, etc)
not an open pattern	Dorga Gendeline Book 52, 1	And the state of t
too tall	S2. I	needs to be no talk than 4 feet 6' fence needs to
Set bach of 6' fine	e 53.1	6' fence needs to be in back yard all the way to the st

ADDITIONAL LUAC COMMENTS

-we du	I not receive of	slans of project, therefore
we did -	not know what the	applicants wanted. The
Existini	fence is not acc	eptable and should be
removed	immedialets (not a	open pattern and too tall), Plans
need to	le sent to us	for review and to HRRB,
I fence RECOMMENDAT	in not removed it	
Motion by:	Scott Jenninga	(LUAC Member's Name)
Second by:	Jana-Heer Glowaki	(LUAC Member's Name) RECEIVED
Suppo	ort Project as proposed	AUG 2 2 2019
4		MONTEREY COUNTY RESOURCE MANAGEMENT AGENCY LAND USE DIVISION

Suppor	t Project with changes
Contin	ue the Item
Reason	for Continuance: no plans, code violation not
Conti	nue to what date: Next meeting acceptable design
Ayes:	3 (Filey, Henningson, Heer-Glowacki)
Noes:	0
Absent:	0
Abstain:	0




PLN190255

AUG 2 2 2019

NONTELLED AGENCY
LAND USE DIVISION

Submitted by Neighbor, Takishima 8/21/19 order east side of property between 39 Llano and 99 2nd Ave front yard and

Proposed fence to border east side of property between 39 Llano and 99 2nd Ave front yard and wrapping around along 2nd St. yard to edge of property line (existing fence) APN 177-061-033-000



Intersection of Llano and 2nd Ave, facing down each street, Corner property is 99 2nd Ave. proposing fence.



Proposed fence to border east side of property between 39 Llano Ave. and 99 $2^{\rm nd}$ St. front yard




Property line between 39 Llano Ave. and 99 2nd St. approximated using water meter boxes on sidewalk.



Traveling North on Llano Ave, one block south of 2nd Ave, noting stepped down fencing on 27 Llano Ave. (setback for taper is approx. 23' from sidewalk post, starting at height of 32")



Approach to intersection of Llano and 2nd Ave, noting stepped down fencing on 36 and 39 Llano Ave. (fence height of 32" at sidewalk. Also note the alleyway right next to 39 Llano driveway.



AUG 2 2 2019

REF LACE MA TAGENCY
AND TO

We are concerned for traffic safety as our view from 39 Llano driveway will be impaired looking down Llano and 2nd Ave intersection. This SUV traveling southbound on Llano would not be seen from our driveway with the fence in the way. Note there is an alleyway parallel to our driveway that will also experience visual impairment with a 6' fence blocking view down Llano.



AUG 2 2 2019

RESOURCE
L STATESTON

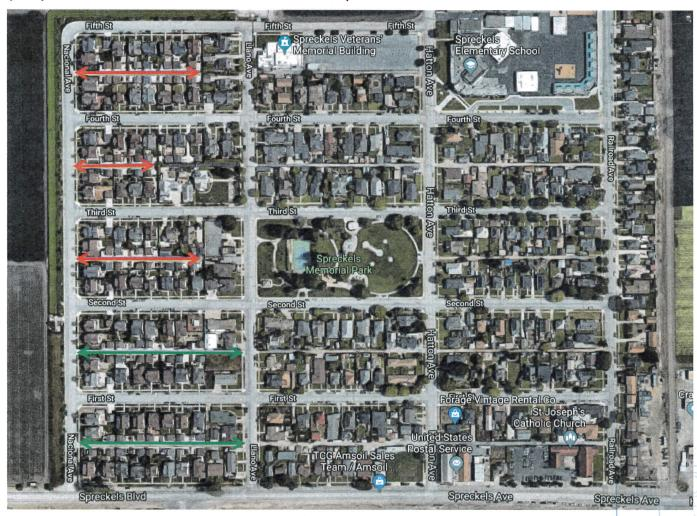
Ongoing construction of the fence shows the final height of the fence (6') and transition to sidewalk (4') within an 8' distance, which to my understanding was supposed to be further back closer to the third post from the sidewalk, approx. 16'. Note fence was finished despite being notified to hold all construction until final plan was reviewed and approved by the County. This was prior to the permit submitted to the Spreckels LUAC for further review.







Note that there are only two blocks between Llano Ave and Nacional Ave. that have through alleyways. These are the blocks between and Spreckels Blvd and Second St.



AUG 2 2 2019

RESOURCE MARALEMENT AGENC

View from across the adjacent alleyway from our neighbors on 27 Llano Ave. showing similar fence line heights which are consistent along Llano's two blocks which feature through alleyways between Llano and Nacional Ave. Fence height at sidewalk post is approx. 32"







AUG 2 2 2019


MC RESOURCE

CY



Fence between 28 Nacional (corner house) and 128 First St. at height of 36" sidewalk, running the entire distance of approx. 31.5' at the same height. The adjoining fence for the gate is 6' tall for reference.

Below is pg. 67 from design guidelines used for Standard Pacific Subdivision. Note fence height not to exceed 4' and with open work design.




AUG 2 2 2019

RESOURCE MARRAGEMENT AGENCY
LAND USE DIVISION



AUG 2 2 2019

RESOURCE MANAGEMENT AGENCY
LAND USE DIVISION



AUG 2 2 2019

RESOURCE MARRIAGEMENT ASS LAND LAST WAYESTO



Fence between 67 and 73 First Ave. homes with low profile fence line transitioning to taper.



AUG 2 2 2019

MONTEREY OF A VITE
RESOURCE MANAGEMENT AGENCY
ILAND HISE CHARSTON