Attachment C



Before the Planning Commission in and for the County of Monterey, State of California

In the matter of the application of:

VIRNIG SHARENE HAMROCK TR & VIRNIG KENNETH JOHN II (PLN160144) RESOLUTION NO. 17-048

Resolution by the Planning Commission to:

- 1) Find the project is an addition to an existing structure that will not result in the increase of more than 50% of existing floor area before the remodel which qualifies as a Class 1 Categorical Exemption pursuant to Section 15301(e)(1) of the CEQA guidelines, and there are no exceptions pursuant to Section 15300.2 of the CEQA guidelines;
- 2) Find the project is a small habitat restoration project of less than five acres which qualifies as a Class 33 Categorical Exemption pursuant to Section 15333 of the CEQA guidelines and there are no exceptions pursuant to Section 15300.2 of the CEQA guidelines; and
- 3) Approve Combined Development Permit consisting of:a) Coastal Administrative Permit and Design Approval to:
 - i. Demolish 240 square feet and 1,334 linear feet of walls of an existing 5,866 square foot single family residence
 - ii. Add 1,604 square feet of living area
 - iii. Demolish existing garage and hallway of 960 square feet total
 - iv. Add 1,005 square feet to existing 845 square foot garage
 - v. Add 3,715 square feet of storage and patios
 - vi. Add 196 linear feet to existing retaining walls and planter
 - vii. Replace 6,438 square foot existing asphalt driveway with pervious pavers
 - viii. Grade approximately 810 cubic yards of cut and 440 cubic yards of fill with approximately 370 cubic yards of off haul
 - ix. Restore 4,858 square feet of dune habitat
 - x. Rehabilitate 13,178 square feet of fill slope with non-invasive native plant species

which results in a 7,470 square foot single family residence and 1,850 square foot attached garage.

- b) Coastal Development Permit to allow development within 100 feet of environmentally sensitive habitat (ESHA); and c) Coastal Development Permit to allow development within 750 feet of a known archaeological resource
- 4) Approve Restoration Plan to:

- a) Restore 4,380 square feet of iceplant to coastal sand dune habitat
- b) Rehabilitate 13,178 square feet of fill slope with non-invasive native vegetation
- c) Dedicate 26,346 square foot conservation easement to Del Monte Forest Conservancy
- d) Restore 478 square feet of area across the property line into Spyglass Hill Golf Course to coastal sand dune habitat

[PLN160144, VIRNIG SHARENE HAMROCK TR & VIRNIG KENNETH JOHN II, 1154 The Dunes, Pebble Beach, Del Monte Forest Land Use Plan (APN: 008-012-013-000)]

The Virnig application (PLN160144) for a Combined Development Permit to allow the partial demolition and expansion of a single family dwelling came on for public hearing before the Monterey County Planning Commission on December 13, 2017. Having considered all the written and documentary evidence, the administrative record, the staff report, and other evidence presented, the Planning Commission finds and decides as follows:

FINDINGS

1. **FINDING: CONSISTENCY** – The project, as conditioned, is consistent with

the applicable plans and policies which designate this area as appropriate for development.

appropriate for development

EVIDENCE: a) During the course of review of this application, the project has been reviewed for consistency with the text, policies, and regulations in the:

- 1982 Monterey County General Plan;
- Del Monte Forest Land Use Plan (LUP);
- Coastal Implementation Plan (CIP) Part 5; and
- Monterey County Zoning Ordinance (Title 20)

No conflicts were found to exist. No communications were received during the course of review of the project indicating any inconsistencies with the text, policies, and regulations in these documents.

- b) The property is located at 1154 The Dunes, Pebble Beach (Assessor's Parcel Number 008-012-013-000), Del Monte Forest LUP. The parcel is zoned "LDR" (Low Density Residential). A single-family residence is a principal use allowed within this zone and there is no change to this residential use.
- c) The existing residence is built within 100 feet of environmentally sensitive habitat (ESHA). Pursuant to Chapter 20.17.030.E of Monterey County Zoning ordinance (Title 20), development within 100 feet of identified ESHA is nonexempt development that requires a Coastal Development Permit (CST). The biological assessment (File No. LIB170394) prepared by Jeffrey Froke identified ESHA species outside the development envelope but within 100 feet of the development area (See Finding 3).
- d) The parcel is located in a zone with a maximum gross density of 1.5 acres per dwelling unit. The subject property is 1.26 acres within a neighborhood with either the same or similar zoning that limits

- intensification of use and growth inducement. Therefore, the proposed project would not establish a precedent for continued land development which, on a cumulative basis, could degrade adjoining ESHA
- e) The project was referred to the Del Monte Forest Land Use Advisory Committee (LUAC) for review. Based on LUAC Procedure guidelines adopted by the Monterey County Board of Supervisors (Resolution No. 15-103), this application warranted referral to the LUAC because the project has a design control (D) overlay subject to a public hearing. The Del Monte Forest LUAC recommended approval of the project in a 7-0 vote.
- f) Pursuant to the CIP Part 5, Section 20.147.040.C.8, deed restrictions or conservation easement dedication to the Del Monte Forest (DMF) Foundation shall be required as a Condition of Approval. The dedication or restriction shall comprise ESHA on the subject parcel. Therefore, Condition No. 9 requires submittal of a Conservation and Scenic Easement Deed (CSED) to RMA-Planning for review and approval prior to issuance of construction permits and recordation of the CSED to DMF Conservancy prior to final.
- g) The application, project plans, and related support materials submitted by the project applicant to Monterey County RMA-Planning for the proposed development are found in Project File PLN160144.

2. **FINDING:** SITE S

SITE SUITABILITY – The site is physically suitable for the use proposed.

EVIDENCE:

- a) The project has been reviewed for site suitability by the following departments and agencies: RMA-Planning, RMA-Environmental Services, Pebble Beach Community Services District (PBCSD), RMA-Public Works, Environmental Health Bureau, and Water Resources Agency. There has been no indication from these departments/agencies that the site is not suitable for the proposed development. Conditions recommended have been incorporated.
- b) The subject parcel comprises a State Responsibility Area (SRA) ranked as high risk for fire damage. However, during review of the proposed project, PBCSD gave no indication the site would be unsuitable for implementation of the project.
- c) The existing access to the parcel is via Silver Trail, a private road that is the access easement to the subject property, from 17 Mile Drive. This will remain as access to the residence on the subject parcel and the existing driveway will be improved with pervious pavers that accommodate the weight of a fire truck.
- d) The existing structure is to be partially demolished and remodeled with additional grading of approximately 810 cubic yards of cut and 370 cubic yards of fill for the attached garage foundation and asphalt driveway excavation. Pursuant to DMF LUP Policy 3.14, the amount of excavation proposed for development is the least amount necessary for implementation of the proposed project.
- e) The subject parcel is not within the Pescadero Watershed nor does it drain into the Carmel Bay Area of Special Biological Significance (ASBS) or those of Seal Rock Creek and Sawmill Gulch. Therefore,

- the project is not subject to Del Monte Forest LUP Policy 77 of Chapter 3 that limits site coverage of impervious surfaces to 9,000 square feet. Nevertheless, the project will result in impervious area site coverage of approximately 8,230 square feet.
- f) The application, project plans, and related support materials submitted by the project applicant to Monterey County RMA-Planning for the proposed development are found in Project File PLN160144.

3. **FINDING:**

CONSISTENCY – ESHA: The existing structure on the subject parcel is within environmentally sensitive habitat pursuant to Chapter 2 of the Del Monte Forest (DMF) LUP due to the parcel location within coastal sand dunes.

EVIDENCE: a)

- Project-related development is within the previously disturbed development envelope on the property. There is no direct disturbance of ESHA proposed for the project. Approximately 8,800 square feet of Native dune habitat on the property exists adjacent to 4,380 square feet of dune habitat restoration area and 13,178 square feet of ruderal fill-slope that will be revegetated with non-dune native plant materials. Therefore, the project proposal is consistent with DMF LUP Policy 3.8 that requires protection of ESHA against significant disruption of habitat values caused by land use and development.
- b) The opportunity exists to enlarge and support long-term maintenance of coastal dune habitat in Pebble Beach. The southern edge of the proposed conservation and scenic easement is contiguous with a previously conveyed easement of coastal dune habitat. The western edge of the proposed easement is contiguous with an area of coastal dune habitat that has not been conveyed. The eastern boundary of the existing native dune habitat on the subject property is adjacent to the ruderal fill-slope which may be planted with appropriate plant materials that serve as a buffer between the residential use and the native coastal dune habitat. Therefore, the restoration and conservation project is consistent with DMF LUP Policy 3.11 that requires low intensity development immediately adjacent to ESHA as much as possible while maintaining consistency with other planning criteria.
- c) A biological report (File No. LIB170394) that includes field surveys and impact analysis was prepared by Jeffrey Froke pursuant to DMF LUP Policy 3.12.
- d) Along with conveyance of a recorded conservation and scenic easement to the Del Monte Forest Conservancy prior to final, Condition 9 requires that Monterey County be named beneficiary in the event the Conservancy is unable to adequately manage these easements for the intended purpose of natural habitat preservation. Therefore, the proposed project is consistent with DMF LUP Policy 3.13.
- e) Although ESHA is exclusively outside the development for the proposed project, the restoration and conservation of coastal dune habitat on the subject property is proposed to enhance and be compatible with ESHA. The fill-slope nearest to development is

- proposed for re-vegetation with native plant materials and will serve as a buffer between the project development and native dune habitat. This is consistent with DMF LUP Policy 3.14 that requires development be sited and designed to prevent impacts that would significantly degrade nearby ESHA.
- f) An integral aspect of the dune habitat restoration proposed in the biological report (LIB170394) is removal of the invasive ice plant that currently covers an area of dune habitat and revegetation with species that are native to coastal Pebble Beach. The fill-slope will be replanted with non-invasive native plant species that are expected not to encroach on adjacent dune species. Therefore, implementation of the project is consistent with DMF LUP Policy 3.15 that requires use of non-invasive Del Monte Forest-appropriate native plant species and prohibits the use of invasive plant species.
- g) Pursuant to the DMF LUP Policy 3.17, approval of any development adjacent to 17-Mile Drive in the Spyglass Cypress planning area requires preservation of the remnant native sand dune habitat through open space conservation and scenic easements conveyed to the Del Monte Forest Conservancy. Condition No. 9 requires conveyance of a conservation and scenic easement to the Del Monte Forest Conservancy over those portions of the property where environmentally sensitive habitats, remnant native sand dune habitats, habitats of rare, endangered, and sensitive plants and animals either exist or are restored. The project includes 0.60 of an acre easement, approximately 48% of the subject parcel.
- h) Pursuant to DMF LUP Policy 3.18, the proposed use of the remnant native sand dune habitat is a conservation easement that is resource dependent.

4. **FINDING:**

HEALTH AND SAFETY - The establishment, maintenance, or operation of the project applied for will not under the circumstances of this particular case be detrimental to the health, safety, peace, morals, comfort, and general welfare of persons residing or working in the neighborhood of such proposed use, or be detrimental or injurious to property and improvements in the neighborhood or to the general welfare of the County.

EVIDENCE: a)

- The project was reviewed by the RMA-Planning, Pebble Beach Community Services District, RMA-Public Works, RMA-Environmental Services, Environmental Health Bureau, and Water Resources Agency. The respective agencies have recommended conditions, where appropriate, to ensure that the project will not have an adverse effect on the health, safety, and welfare of persons either residing or working in the neighborhood.
- b) Staff conducted a site inspection on 20 December 2016 to verify that the site is suitable for this use.
- c) The application, plans and supporting materials submitted by the project applicant to Monterey County RMA-Planning for the proposed development are found in Project File PLN160144.

5. **FINDING:**

NO VIOLATIONS - The subject property is in compliance with all rules and regulations pertaining to zoning uses, subdivision, and any

other applicable provisions of the County's zoning ordinance. No violations exist on the property.

EVIDENCE:

- a) Staff reviewed Monterey County RMA-Planning and RMA-Building Services records and is not aware of any violations existing on subject property.
- b) Staff conducted a site inspection on 20 December 2016 to verify that the site has no violations.
- c) The application, plans and supporting materials submitted by the project applicant to Monterey County RMA-Planning for the proposed development are found in Project File PLN160144.

6. **FINDING:**

CEQA (Exempt) – RESIDENTIAL REMODEL & SMALL HABITAT RESTORATION PROJECT: The Planning

Commission finds on the basis of the whole record before it that the proposed remodel, restoration and conservation project would assure the maintenance, enhancement, and protection of Pebble Beach dune habitat and that this reflects the County's independent judgment and analysis.

EVIDENCE:

- Pursuant to Section 15301(e)(1) of the CEQA guidelines, an addition to an existing structure that will not result in the increase of more than 50% (3,355.50 square feet) of total floor area before the remodel (6,711 square feet) qualifies as a Class 1 Categorical Exemption. Therefore, the proposed addition of approximately 2,694 square feet of floor area is less than 50%.
- b) Pursuant to California Environmental Quality Act (CEQA) Guidelines Section 15333, a small habitat restoration project that does not exceed five acres in size may qualify for Class 33 categorical exemption pursuant to the three provisions, as follows.
- c) First, the remodel and addition are proposed completely outside of dune habitat on the parcel. The proposal includes restoration of coastal dune habitat within native and ruderal areas on the property. Therefore, no significant adverse impact would result on endangered, rare or threatened species or their habitat pursuant to section 15065.
- d) Second, no hazardous materials exist at or around the project site that may be disturbed or removed.
- e) Third, the project will not result in adverse impacts that are significant when viewed cumulatively with past, current, or probable future projects. The project proposes enlargement and enhancement of dune habitat that is contiguous with an existing stand of largely natural sand dune on the subject property and could connect to a string of natural and ruderal dunes that stretch southward from the southernmost boundary of the property.
- f) There are no exceptions pursuant to Section 15300.2 of the CEQA guidelines. No significant adverse impact would result on endangered, rare or threatened species or their habitat pursuant to section 15065; no hazardous materials exist at or around the project site that may be disturbed or removed; and no adverse impacts will result that are significant when viewed cumulatively with past, current, or probable future projects.

- g) The custodian of documents and materials which constitute the record of proceedings upon which the decision is based is the County Resource Management Agency, 1441 Schilling Place South, 2nd floor, Salinas, California.
- h) The application, project plans, and related support materials submitted by the project applicant to Monterey County RMA-Planning for the proposed development are found in Project File PLN160144.

7. **FINDING:**

- **APPEALABILITY -** The decision on this project may be appealed to the Board of Supervisors. The decision on the appeal made by the Board of Supervisors may be appealed to the California Coastal Commission (CCC).
- a) The subject parcel is located within 300 feet of the inland extent of the beach. Therefore, in accordance with Section 20.86.080.A.1 of Title 20, a decision on this project may be appealed to the CCC.

DECISION

NOW, THEREFORE, based on the above findings and evidence, the Planning Commission does hereby:

- A. Find the project is an addition to an existing structure that will not result in the increase of more than 50% of existing floor area before the remodel which qualifies as a Class 1 Categorical Exemption pursuant to Section 15301(e)(1) of the CEQA guidelines, and there are no exceptions pursuant to Section 15300.2 of the CEQA guidelines;
- B. Find the project is a small habitat restoration project of less than five acres which qualifies as a Class 33 Categorical Exemption pursuant to Section 15333 of the CEQA guidelines, and there are no exceptions pursuant to Section 15300.2 of the CEQA guidelines;
- C. Approve Combined Development Permit consisting of:
 - 1) Coastal Administrative Permit and Design Approval to:
 - xi. Demolish 240 square feet and 1,334 linear feet of walls of an existing 5,866 square foot single family residence
 - xii. Add 1,604 square feet of living area
 - xiii. Demolish existing garage and hallway of 960 square feet total
 - xiv. Add 1,005 square feet to existing 845 square foot garage
 - xv. Add 3,715 square feet of storage and patios
 - xvi. Add 196 linear feet to existing retaining walls and planter
 - xvii. Replace 6,438 square foot existing asphalt driveway with pervious pavers
 - xviii. Grade approximately 810 cubic yards of cut and 440 cubic yards of fill with approximately 370 cubic yards of off haul
 - xix. Restore 4,858 square feet of dune habitat
 - xx. Rehabilitate 13,178 square feet of fill slope with non-invasive native plant species

which results in a 7,470 square foot single family residence and 1,850 square foot attached garage.

2) Coastal Development Permit to allow development within 750 feet of a known

archaeological resource; and

- 3) Coastal Development Permit to allow development within 100 feet of ESHA;
- D. Approve Restoration Plan to:
 - 1) Restore 4,380 square feet of iceplant to coastal sand dune habitat
 - 2) Rehabilitate 13,178 square feet of fill slope with non-invasive native vegetation
 - 3) Dedicate 26,346 square foot conservation easement to Del Monte Forest Conservancy
 - 4) Restore 478 square feet of area across the property line into Spyglass Hill Golf Course to coastal sand dune habitat

for Assessor's Parcel Number 008-012-013-000 (1.26 acres) in general conformance with the attached Plan set and subject to the nineteen (19) Conditions of Approval, all being attached hereto and incorporated herein by reference.

PASSED AND ADOPTED this 13th day of December 2017 upon motion of Commissioner Diehl, seconded by Commissioner Ambriz, by the following vote:

AYES:

Ambirz, Diehl, Getzelman, Mendez, Roberts, Vandevere, Wizard

NOES:

None

ABSENT:

Duflock, Padilla

ABSTAIN: 1

None

Jacqueline R. Onciano, Planning Commission Secretary

COPY OF THIS DECISION MAILED TO APPLICANT ON DEC 2 2 2017

THIS APPLICATION IS APPEALABLE TO THE BOARD OF SUPERVISORS.

IF ANYONE WISHES TO APPEAL THIS DECISION, AN APPEAL FORM MUST BE COMPLETED AND SUBMITTED TO THE SECRETARY OF THE PLANNING COMMISSION ALONG WITH THE APPROPRIATE FILING FEE ON OR BEFORE

[AN 0.2 2018]

This decision, if this is the final administrative decision, is subject to judicial review pursuant to California Code of Civil Procedure Sections 1094.5 and 1094.6. Any Petition for Writ of Mandate must be filed with the Court no later than the 90th day following the date on which this decision becomes final.

NOTES

1. You will need a building permit and must comply with the Monterey County Building Ordinance in every respect.

Additionally, the Zoning Ordinance provides that no building permit shall be issued, nor any use conducted, otherwise than in accordance with the conditions and terms of the permit granted or until ten days after the mailing of notice of the granting of the permit by the appropriate authority, or after granting of the permit by the Board of Supervisors in the event of appeal.

Do not start any construction or occupy any building until you have obtained the necessary permits and use clearances from Monterey County RMA-Planning and RMA-Building Services Department office in Salinas.

2.	This permit expires 3 years after the above date of granting thereof unless construction or use is started within this period.

Monterey County RMA Planning

Conditions of Approval/Implementation Plan/Mitigation Monitoring and Reporting Plan

PLN160144

1. PD001 - SPECIFIC USES ONLY

Responsible Department: RMA-Planning

Condition/Mitigation
Monitoring Measure:

This Combined Development permit (PLN160144) allows: 1) Coastal Administrative Permit and Design Approval to allow the remodel of and additions to an existing 5,700 square foot single family residence (600 square foot upper floor addition, 1,000 square foot lower floor addition, 1,000 square foot addition to existing garage, 85 square foot storage at lower floor, a 1,450 square foot upper front patio, a 1,050 square foot upper rear patio, 245 square foot fire pit at great room at upper floor, a 770 square foot master bedroom patio & deck, a 200 linear foot addition to the existing retaining walls and planter, re-pave existing 6,400 square foot asphalt driveway, and approximately 800 cubic yards total of grading including removal of a fire pit; 2) Coastal Development Permit to allow development within environmentally sensitive habitat (dune); and 3) Coastal Development Permit to allow development within 750 feet of a known archaeological resource. The property is located at 1154 The Dunes, Pebble Beach (Assessor's Parcel Number 008-012-013-000), Del Monte Forest Land Use Plan, Coastal Zone. This permit was approved in accordance with County ordinances and land use regulations subject to the terms and conditions Neither the uses nor the construction allowed by this described in the project file. permit shall commence unless and until all of the conditions of this permit are met to the satisfaction of the Director of RMA - Planning. Any use or construction not in substantial conformance with the terms and conditions of this permit is a violation of County regulations and may result in modification or revocation of this permit and subsequent legal action. No use or construction other than that specified by this allowed unless additional permits are approved the permit is bγ appropriate To the extent that the County has delegated any condition compliance or mitigation monitoring to the Monterey County Water Resources Agency, the Water Resources Agency shall provide all information requested by the County and the County shall bear ultimate responsibility to ensure that conditions and mitigation measures are properly fulfilled. (RMA - Planning)

Compliance or Monitoring Action to be Performed: The Owner/Applicant shall adhere to conditions and uses specified in the permit on an ongoing basis unless otherwise stated.

Print Date: 12/14/2017 2:15:43PM Page 1 of 10

2. PD002 - NOTICE PERMIT APPROVAL

Responsible Department: RMA-Planning

Condition/Mitigation Monitoring Measure:

The applicant shall record a Permit Approval Notice. This notice shall state:

"A Combined Development Permit (Resolution Number 17-048) was approved by Monterey County Planning Commission for Assessor's Parcel Number 008-012-013-000 on 13 December 2017. The permit was granted subject to 19 conditions of approval which run with the land. A copy of the permit is on file with Monterey County RMA - Planning."

Proof of recordation of this notice shall be furnished to the Director of RMA - Planning prior to issuance of grading and building permits, Certificates of Compliance, or commencement of use, whichever occurs first and as applicable. (RMA - Planning)

Compliance or Monitoring Action to be Performed: Prior to the issuance of grading and building permits, certificates of compliance, or commencement of use, whichever occurs first and as applicable, the Owner/Applicant shall provide proof of recordation of this notice to the RMA - Planning.

3. PD002(A) - ATTACH RESOLUTION TO CONSTRUCTION PLANS

Responsible Department: RMA-Planning

Condition/Mitigation Monitoring Measure: A copy of the Resolution of Approval (Resolution No. 17-0148) for the Combined Development Permit (Planning File No.: PLN160144) shall be incorporated onto the construction plans for the project prior to the issuance of a grading or building permit. The Contractor/Owner/Applicant shall be responsible for compliance with all conditions of approval. (RMA - Planning)

Compliance or Monitoring Action to be Performed: Prior to commencement of any grading or construction activities, the Owner/Applicant shall submit evidence to RMA-Planning for review and approval, that the Resolution of Approval, for the project, has been incorporated onto the construction plans for the project/approved development.

Ongoing throughout construction and until all Conditions of Approval and/or Mitigation Measures have been complied with, the Contractor/Owner/Applicant shall provide evidence of compliance with Conditions of Approval to the Responsible Land Use Department as specified in the "Condition of Approval Implementation Plan/Mitigation Monitoring Reporting Plan."

Print Date: 12/14/2017 2:15:43PM Page 2 of 10

4. PD003(A) - CULTURAL RESOURCES NEGATIVE ARCHAEOLOGICAL REPORT

Responsible Department:

RMA-Planning

Condition/Mitigation Monitoring Measure:

cultural, during course of construction, archaeological, historical paleontological resources are uncovered at the site (surface or subsurface resources) work shall be halted immediately within 50 meters (165 feet) of the find until a qualified Monterey County RMA - Planning and a professional archaeologist can evaluate it. archaeologist (i.e., an archaeologist registered with the Professional Archaeologists) shall be immediately contacted by the responsible individual present on-site. When contacted, the project planner and the archaeologist shall immediately visit the site to determine the extent of the resources and to develop proper mitigation measures required for recovery.

(RMA - Planning)

Compliance or Monitoring Action to be Performed: The Owner/Applicant shall adhere to this condition on an on-going basis.

Prior to the issuance of grading or building permits and/or prior to the recordation of the final/parcel map, whichever occurs first, the Owner/Applicant shall include requirements of this condition as a note on all grading and building plans. The note shall state "Stop work within 50 meters (165 feet) of uncovered resource and contact Monterey County RMA - Planning and a qualified archaeologist immediately if cultural, archaeological, historical or paleontological resources are uncovered."

When contacted, the project planner and the archaeologist shall immediately visit the site to determine the extent of the resources and to develop proper mitigation measures required for the discovery.

PLN160144

Print Date: 12/14/2017 2:15:43PM Page 3 of 10

5. PD004 - INDEMNIFICATION AGREEMENT

Responsible Department: R

RMA-Planning

Condition/Mitigation Monitoring Measure:

The property owner agrees as a condition and in consideration of approval of this discretionary development permit that it will, pursuant to agreement and/or statutory provisions as applicable, including but not limited to Government Code Section 66474.9, defend, indemnify and hold harmless the County of Monterey or its agents, officers and employees from any claim, action or proceeding against the County or its agents, officers or employees to attack, set aside, void or annul this approval, which action is brought within the time period provided for under law, including but not limited to, Government Code Section 66499.37, as applicable. The property owner will reimburse the County for any court costs and attorney's fees which the County may be required by a court to pay as a result of such action. The County may, at its sole discretion, participate in the defense of such action; but such participation shall not relieve applicant of his/her/its obligations under this condition. An agreement to this effect shall be recorded upon demand of County Counsel or concurrent with the issuance of building permits, use of property, filing of the final map, recordation of the certificates of compliance whichever occurs first and as applicable. The County shall promptly notify the property owner of any such claim, action or proceeding and the County shall cooperate fully in the defense thereof. If the County fails to promptly notify the property owner of any such claim, action or proceeding or fails to cooperate fully in the defense thereof, the property owner shall not thereafter be responsible to defend, indemnify or hold the County harmless. (RMA - Planning)

Compliance or Monitoring Action to be Performed: Upon demand of County Counsel or concurrent with the issuance of building permits, use of the property, recording of the final/parcel map, or recordation of Certificates of Compliance, whichever occurs first and as applicable, the Owner/Applicant shall submit a signed and notarized Indemnification Agreement to the Director of RMA-Planning for review and signature by the County.

Proof of recordation of the Indemnification Agreement, as outlined, shall be submitted to RMA-Planning .

6. PD005(A) - NOTICE OF EXEMPTION

Responsible Department:

RMA-Planning

Condition/Mitigation
Monitoring Measure:

Pursuant to CEQA Guidelines § 15062, a Notice of Exemption shall be filed for this project. The filing fee shall be submitted prior to filing the Notice of Exemption. (RMA-Planning)

Compliance or Monitoring Action to be Performed: After project approval, the Owner/Applicant shall submit a check, payable to the County of Monterey, to the Director of RMA - Planning.

Print Date: 12/14/2017 2:15:43PM Page 4 of 10

7. PD006(A) - CONDITION COMPLIANCE FEE

Responsible Department: RMA-Planning

Condition/Mitigation The Owner/Applicant shall pay the Condition Compliance fee, as set forth in the fee Monitoring Measure:

schedule adopted by the Board of Supervisors, for the staff time required to satisfy conditions of approval. The fee in effect at the time of payment shall be paid prior to

clearing any conditions of approval.

Compliance or Monitoring Action to be Performed: Prior to clearance of conditions, the Owner/Applicant shall pay the Condition

Compliance fee, as set forth in the fee schedule adopted by the Board of Supervisors.

8. PD007- GRADING WINTER RESTRICTION

Responsible Department: RMA-Planning

Condition/Mitigation No land clearing or grading shall occur on the subject parcel between October 15 and Monitoring Measure:

April 15 unless authorized by the Director of RMA - Building Services. (RMA -

Planning and RMA - Building Services)

Compliance or The Owner/Applicant, on an on-going basis, shall obtain authorization from the Monitoring Action to be Performed:

Director of RMA - Building Services Department to conduct land clearing or grading

between October 15 and April 15.

Print Date: 12/14/2017 2:15:43PM Page 5 of 10

9. PD022(B) - EASEMENT-CONSERVATION & SCENIC IN THE DEL MONTE FOREST

Responsible Department:

RMA-Planning

Condition/Mitigation Monitoring Measure:

A conservation and scenic easement shall be conveyed to the Del Monte Forest Conservancy over those portions of the property where environmentally sensitive habitats, remnant native sand dune habitats, habitats of rare, endangered and sensitive native plants and animals exist, and are restored, in accordance with the procedures in Monterey County Code § 20.64.280.A. The easement conveyance shall include funding adequate to ensure the management and protection of the easement area over time. The easement shall be developed in consultation with a certified professional and the Del Monte Forest Conservancy Inc. A Subordination Agreement shall be required, where necessary. These instruments shall be subject to approval by the County as to form and content, shall provide for enforcement, if need be, by the County or other appropriate agency, and name the County as beneficiary in event the Conservancy is unable to adequately manage these easements for the intended purpose of scenic and visual resource protection. An easement deed shall be submitted to, reviewed, and approved by the Director of RMA - Planning and the Executive Director of the California Coastal Commission, and accepted by the Board of Supervisors prior to recording the parcel/final map or prior to issuance of grading and building permits. (RMA - Planning)

Compliance or Monitoring Action to be Performed:

Prior to the issuance of grading and building permits, the Owner/Applicant/Certified Professional shall submit the conservation and scenic easement deed and corresponding map, showing the exact location of the easement on the property along with the metes and bound description developed in consultation with a certified professional, to the to the Del Monte Forest Conservancy for review and approval.

Prior to recording the parcel/final map or prior to the issuance of grading and building permits, the Owner/Applicant/Certified Professional shall submit the conservation and scenic easement deed and corresponding map, showing the exact location of the easement on the property along with the metes and bound description developed in consultation with a certified professional, to RMA - Planning for review and approval.

Prior to the issuance of grading and building permits, the Owner/Applicant, shall submit a signed and notarized Subordination Agreement, if required, to RMA - Planning for review and approval

Prior to the issuance of grading and building permits, or commencement of use, the Owner/Applicant shall record the deed and map showing the approved conservation and scenic easement. Submit a copy of the recorded deed and map to RMA-Planning.

Print Date: 12/14/2017 2:15:43PM Page 6 of 10

10. PD047 - DEMOLITION/DECONSTRUCTION (MBUAPCD RULE 439)

Responsible Department: RMA-Planning

Condition/Mitigation Monitoring Measure:

In accordance with Monterey Bay Unified Air Pollution Control District Rule 439, construction plans shall include "Demolition and Deconstruction" notes that incorporate the following work practice standards:

- 1. Sufficiently wet the structure prior to deconstruction or demolition. Continue wetting as necessary during active deconstruction or demolition and the debris reduction process;
- 2. Demolish the structure inward toward the building pad. Lay down roof and walls so that they fall inward and not away from the building;
- 3. Commencement of deconstruction or demolition activities shall be prohibited when the peak wind speed exceeds 15 miles per hour.

 All Air District standards shall be enforced by the Air District.

 (RMA Planning)

Compliance or Monitoring Action to be Performed:

Prior to the issuance of a demolition permit, if applicable, the Owner/Applicant/Contractor shall incorporate a "Demolition/Deconstruction" note on the demolition site plan that includes, but is not limited to, the standards set forth in this condition.

During demolition, the Owner/Applicant/Contractor shall obtain any required Air District permits and the Air District shall conduct all deconstruction or demolition inspection activities as required by the Air District.

11. WR049 - WATER AVAILABILITY CERTIFICATION

Responsible Department: Water Resources Agency

Condition/Mitigation Monitoring Measure: The applicant shall provide the Monterey County Water Resources Agency proof of water availability in the form of a complete Monterey Peninsula Water Management District Water Release Form. (Water Resources Agency)

Compliance or Monitoring Action to be Performed: Prior to issuance of any construction permit, the owner/applicant shall submit a Water Release Form to the Water Resources Agency for review and approval.

A copy of the Water Release Form can be obtained at the Monterey Peninsula Water Management District, the Water Resources Agency, or online at: www.mcwra.co.monterey.ca.us.

12. WR001 - DRAINAGE PLAN

Responsible Department: Water Resources Agency

Condition/Mitigation Monitoring Measure:

The applicant shall provide a drainage plan, prepared by a registered civil engineer or licensed architect, to mitigate on-site and off-site impacts from impervious surface stormwater runoff. Drainage improvements shall be constructed in accordance with plans approved by the Water Resources Agency. (Water Resources Agency)

Compliance or Monitoring Action to be Performed: Prior to issuance of any construction permit, the owner/applicant shall submit a drainage plan with the construction permit application.

The Building Services Department will route a plan set to the Water Resources Agency for review and approval.

Print Date: 12/14/2017 2:15:43PM Page 7 of 10

13. PW0044 - CONSTRUCTION MANAGEMENT PLAN

Responsible Department:

RMA-Public Works

Condition/Mitigation Monitoring Measure:

The applicant shall submit a Construction Management Plan (CMP) to the RMA-Planning

Department and the Department of Public Works for review and approval. The CMP shall include

measures to minimize traffic impacts during the construction/grading phase of the project and

shall provide the following information:

Duration of the construction, hours of operation, an estimate of the number of truck trips that will

be generated, truck routes, number of construction workers, parking areas for both equipment and

workers, and locations of truck staging areas. Approved measures included in the CMP shall be

implemented by the applicant during the construction/grading phase of the project.

Compliance or Monitoring Action to be Performed:

1. Prior to issuance of the Grading Permit or Building Permit Owner/Applicant/ Contractor shall prepare a CMP and shall submit the CMP to the RMA-Planning Department and the

Department of Public Works for review and approval.

2. On-going through construction phases Owner/Applicant/Contractor shall implement the approved measures during the construction/grading phase of the project.

14. GRADING PLAN

Responsible Department:

Environmental Services

Condition/Mitigation Monitoring Measure:

The applicant shall submit a grading plan incorporating the recommendations from the project Soil Engineering Investigation prepared by Landset Engineers Inc. The grading plan shall include contour intervals and cross-sections that identify the existing grade, proposed grade, and the extent of any proposed excavation and/or fill. The grading plan shall include the geotechnical inspection schedule that identifies when the inspections will be completed, who will conduct the inspection (i.e., PG, PE, and/or Special Inspector), a description of the required inspection, inspector name, and the completion date. The applicant shall also provide certification from the licensed practitioner that the grading plan incorporates their geotechnical recommendations. (RMA-Environmental Services)

Compliance or Monitoring Action to be Performed:

Prior to issuance of any grading or building permits, the applicant shall submit a grading plan and geotechnical report to RMA-Environmental Services for review and approval.

Prior to issuance of any grading or building permits, the applicant shall submit certification from a licensed practitioner that they have reviewed the grading plan for conformance with the geotechnical recommendations.

Print Date: 12/14/2017 2:15:43PM Page 8 of 10

15. EROSION CONTROL PLAN

Responsible Department: Environmental Services

Condition/Mitigation Monitoring Measure:

The applicant shall submit an erosion control plan in conformance with the requirements of Monterey County Code Chapter 16.12. The erosion control plan shall include a construction entrance, concrete washout, stockpile area(s), material storage area(s), portable sanitation facilities and waste collection area(s), as applicable. (RMA-Environmental Services)

Compliance or Monitoring Action to be Performed: Prior to issuance of any grading or building permits, the applicant shall submit an erosion control plan to RMA-Environmental Services for review and approval.

16. INSPECTION-PRIOR TO LAND DISTURBANCE

Responsible Department: Environmental Services

Condition/Mitigation Monitoring Measure: The applicant shall schedule an inspection with RMA-Environmental Services to ensure all necessary sediment controls are in place and the project is compliant with Monterey County regulations. This inspection requirement shall be noted on the Erosion Control Plan. (RMA – Environmental Services)

Compliance or Monitoring Action to be Performed: Prior to commencement of any land disturbance, the owner/applicant shall schedule an inspection with RMA-Environmental Services.

17. INSPECTION-DURING ACTIVE CONSTRUCTION

Responsible Department: Environmental Services

Condition/Mitigation Monitoring Measure: The applicant shall schedule an inspection with RMA-Environmental Services to inspect drainage device installation, review the maintenance and effectiveness of BMPs installed, and to verify that pollutants of concern are not discharged from the site. At the time of the inspection, the applicant shall provide certification that all necessary geotechnical inspections have been completed to that point. This inspection requirement shall be noted on the Erosion Control Plan. (RMA – Environmental Services)

Compliance or Monitoring Action to be Performed:

During construction, the applicant shall schedule an inspection with RMA-Environmental Services.

18. INSPECTION-FOLLOWING ACTIVE CONSTRUCTION

Responsible Department: Environmental Services

Condition/Mitigation Monitoring Measure:

The applicant shall schedule an inspection with RMA-Environmental Services to ensure all disturbed areas have been stabilized and all temporary erosion and sediment control measures that are no longer needed have been removed. This inspection requirement shall be noted on the Erosion Control Plan. (RMA – Environmental Services)

Compliance or Monitoring Action to be Performed: Prior to final inspection, the owner/applicant shall schedule an inspection with RMA-Environmental Services.

Print Date: 12/14/2017 2:15:43PM Page 9 of 10

19. GEOTECHNICAL CERTIFICATION

Responsible Department: Environmental Services

Condition/Mitigation The applicant shall provide certification from a licensed practitioner that all development has been constructed in accordance with the recommendations in the

project Soil Engineering Investigation. (RMA- Environmental Services)

Compliance or Monitoring Action to be Performed: Prior to final inspection, the owner/applicant shall provide RMA-Environmental

Services a letter from a licensed practitioner.

PLN160144

Print Date: 12/14/2017 2:15:43PM Page 10 of 10

VIRNIG RESIDENCE

1154 SILVER TRAIL PEBBLE BEACH, California

PROJECT DATA CONT. PROJECT DATA CONT. PROJECT DATA SHEET INDEX **GENERAL NOTES** FLOOR AREA RATIO CONTRACTOR LICENSE: THE CONTRACTOR(S) PERFORMING THE WORK DESCRIBED BY THESE PLANS AND SPECIFICATIONS SHALL BE PROPERLY AND CURRENTLY LICENSED DURING THE EXECUTION OF THE PROJECT AND SHALL NOT PERFORM WORK OUTSIDE THE LEGAL SCOPE OF ANY LICENSE. PROJECT ADDRESS: 1154 SILVER TRAIL, PEBBLE BEACH, CALIFORNIA ARCHITECTURAL: OWNER: A.K.A. 1154 THE DUNE, PEBBLE BEACH, CALIFORNIA VIRNIG SHARENE HAMROCI VIRNIG KENNETH JOHN II P.O. BOX 1554 PEBBLE BEACH, CA 93953 **EXISTING & PROPOSED FLOOR AREA** A-O.I TITLE SHEET A-I.0 TOPO SURVEY SCOPE: THE CONTRACTOR SHALL PROVIDE AND PAY FOR ALL LABOR, MATERIALS, TOOLS, EQUIPMENT AND MACHINERY, TRANSPORTATION, WATER, HEAT, ELECTRICAL, TELEPHONE, AND ANY OTHER RELATED ITEMS NECESSARY FOR THE PROPER EXECUTION AND TIMELY COMPLETION OF THE WORK. 1.26 ACRS. / 54,885 S.F NEW UPPER FLOOR ADDITION A-I.I EXISTING SITE PLAN ARCHITECT: ERIC MILLER ARCHITECTS, INC. 1,896 S.F (E) LOWER FLOOR LIVING SPACE A-I.2 PROPOSED LOWER LEVEL SITE PLAN 211 HOFFMAN AVENUE Ž MONTEREY, CA 93940 1004 SE A-I 2a RESTORATION AREA & EASEMENT BOUNDARIES PROPOSED MAIN LEVEL SITE PLAN (E) GARAGES (LOWER LEVEL) SITE SECTION ഗ്വ NEW GARAGES ADDITION 1.005 S.F. GENERAL PLAN LAND USE DESIGNATION; — DEL MONTE FOREST ADVISORY COMMITTEE LAND SURVEYOR: BASELINE CONSULTING 85 S.F ECT NEW STORAGE (LONER FLOOR) 13720 MONTE BELLO A-2.I EXISTING LOWER FLOOR PLAN OCCUPANCY GROUP: (R3) FOR HOUSE (U) FOR GARAGE CASTROVILLE, CA 95012 PH: 831-632-0956 A-2.2 EXISTING UPPER FLOOR PLAN 9.405 S.F. (17.14%) A-2.3 NOT USED CHI ARCHAEOLOGICAL CONSULTING ARCHAEOLOGIST: . MARRANTY: THE CONTRACTOR WARRANTS TO THE OWNER THAT ALL MATERIALS AND EQUIPMENT FURNISHED UNDER THIS CONTRACT WILL BE NEW UNLESS OTHERWISE SPECIFIED, AND THAT ALL WORK WILL BE OF GOOD QUALITY, FREE FROM FAULTS AND DEFECTS, AND IN CONFORMANCE WITH THE CONTRACT DRAWINGS AND SPECIFICATIONS. FLOOR AREA RATIO ALLOWED: -MAX. BUILDING HEIGHT: ----A-2.5 DEMOLITION PLAN (UPPER FLOOR) A-2.6 PROPOSED LOWER FLOOR PLAN A-2.7 PROPOSED UPPER FLOOR PLAN BUILDING COVERAGE \square A-2.8 PROPOSED ROOF PLAN WATER SERVICE PROVIDER: - CAL AM BIOLOGIST: ₹ 3158 BIRD ROCK ROAD PEBBLE BEACH, CA 93953 SEWER SERVICE PROVIDER — PEBBLE BEACH COM. SERVICE DIST PH: 831-224-8595 CONTACT: JEFFREY B. FROKE A-3.2 NORTH ELEVATIONS α NEW BUILDING COVERAGE ADDITION 1.405 S.F A-3.3 EAST ELEVATIONS ш LANDSET ENGINEERS, INC 520-B CRAZY HORSE CANYON ROAD SALINAS, CA 9390T PH: 831-443-6970 PROPOSED BUILDING COVERAGE CIVIL: A-3.4 SOUTH ELEVATIONS A-35 PROPOSED BUILDING SECTIONS LEGAL NOTICES/CODE COMPLIANCE: THE CONTRACTOR SHALL GIVE ALL NOTICES AND COMPLY WITH ALL LANS, ORDINANCES BUILDING CODES, RULES, REGULATIONS AND OTHER LAWFUL ORDERS OF ANY PUBLIC AUTHORITY BEARING ON THE PERFORMANCE OF THE WORK. THE CONTRACTOR SHALL PROMPT NOTIFY THE ARCHITECT IN NRITING IF THE DRAUNGS AND/OR SPECIFICATIONS ARE AT VARIANCE WITH ANY SUCH PERJURPENTS. SITE COVERAGE LANDSET ENGINEERS, INC 520-B CRAZY HORSE CANYON ROAD SALINAS, CA 93907 PH: 631-443-6970 GEOLOGIST: PROJECT DESCRIPTION: RIC 245 S.F PROPOSED REMODEL & ADDITION TO THE EXISTING TWO LEVEL SINGLE FAMILY RESIDENCE: MASTER BEDROOM PATIO & DECK 700 S.F ENTRY PORCH & STAIRS 185 S.F. CONSTRUCTION RESPONSIBILITY: THE CONTRACTOR SHALL BE SOLELY RESPONSIBLE FOR ALL CONSTRUCTION MEANS, METHODS, TECHNIQUES, SEQUENCES AND PROCEDURES SELECTED TO EXECUTE THE WORK, THE CONTRACTOR SHALL COORDINATE ALL PORTIONS OF WORK WITHIN THE SCOPE OF THE CONTRACT. 134 MCORNICK STREET SANTA CRUZ, CA 95062 PH: 831-4272289 CONTACT: ANTHONY KIRK EXISTING & ADDITION OF UPPER FLOOR LIVING SPACE - 4570 S.F EXISTING & ADDITION OF LOWER FLOOR LIVING SPACE EXISTING & ADDITION OF GARAGES & STORAGE (LOWER LEVEL) ____ 1,935 S.F. 6. JOB SITE SAFETY: THE CONTRACTOR SHALL BE RESPONSIBLE FOR INITIATING, MAINTAINING AND PROPERLY SUPERVISING ADEQUATE INDUSTRY STANDARD SAFETY PRECAUTIONS AND PROGRAMS IN CONNECTION WITH THIS WORK. MAX BUILDING SITE COVERAGE ALLOWED - 823275 SE (15.0%) INSURANCE: LIABILITY INSURANCE SHALL BE MAINTAINED BY THE CONTRACTOR TO PROTECT AGAINST ALL CLAIMS UNDER WORKMAN'S COMPENSATION ACTS, DAMAGES DUE TO BODILY NUJRY INCLUDING DEATH, AND FOR ANY PROPERTY DAMAGES ARISING OUT OF OR RESULTING FROM THE CONTRACTOR'S OPERATIONS UNDER THE CONTRACT. THIS INSURANCE SHALL BE FOR LIABILITY LIMITS SATISFACTORY TO THE ONNER. THE ONNER HAS THE RIGHT TO REQUIRED CONTRACTUAL LIABILITY INSURANCE APPLICABLE TO THE CONTRACTOR'S OBLIGATIONS, CERTIFICATES OF SUCH INSURANCE SHALL BE FILED WITH THE OWNER PRIOR TO THE COMMENCEMENT OF WORK. RETAINING WALLS / PLANTERS 600 S.F. ADDITION TO THE EXISTING 3,970 SQ. FT. UPPER FLOOR LIVING SPACE. (E) RETAINING WALLS TO REMAIN 1,004 SQ. FT. ADDITION TO THE EXISTING 1,896 SQ. FT. LOWER FLOOR LIVING SPACE. 543 L.F 1,005 SQ. FT. ADDITION TO THE EXISTING 845 SQ. FT. LOWER FLOOR 85 SQ. FT. NEW STORAGE AT LOWER FLOOR. idence DRIVEWAY 1,450 SQ. FT. NEW UPPER FLOOR FRONT PATIO. LOCATION MAP IO. <u>INDEMNIFICATIO</u>N: THE CONTRACTOR WHO AGREES TO PERFORM THIS WORK ALSO AGREES TO INDEMNIFY AND HOLD HARMLESS THE OWNER AND THE ARCHITECT FROM AND AGAINST ALL CLAIMS/ DAMAGES/LOSSES/AND EXPENSES, INCLUDING ATTORNEY'S FEES AND LITIGATION COSTS, ARISING OUT OF OR RESULTING FROM THE PERFORMANCE OF THE WORK. LOSO SO ET NEW LIPPER EL COR REAR PATIO 6.438 S.F. (II.73%) 245 SQ. FT. NEW SUNKEN PATIO AT GREAT ROOM UPPER FLOOR LOCATION 700 SQ. FT. NEW MASTER BEDROOM PATIO & DECK. OTHET OTHET CLEANING UP: THE CONTRACTOR SHALL KEEP THE PREMISES AND SITE FREE FROM ACCUMULATION OF WASTE MATERIALS DURING CONSTRUCTION BY PERIODIC CLEAN UP AND OFF-SITE DEBRIS REMOVAL. FINAL CLEANUP AND DEBRIS DISPOSITION SHALL BE TO THE SATISFACTION OF THE OWNER. MONTEREY BAY 185 SQ. FT. NEW ENTRY PORCH & STAIRS Yirnig II54 Silve Pebble II A.P.N. O 196 LINEAR FT, ADDITION TO THE EXISTING 347 LINEAR FT, RETAINING WALLS & PLANTERS. OWNERSHIP NOTES Ш $\it 6.436$ Sq. Ft. Existing driveway to be re-paved with Permeable Pavers OWNERSHIP AND USE OF THESE DRAWINGS AND SPECIFICATIONS: 12. EXISTING CONDITION: CONTRACTOR SHALL VISIT THE SITE AND VERIFY ALL EXISTING CONDITIONS PRIOR TO ANY WORK AND NOTIFY THE ARCHITECT OF ANY DISCREPANCIES BETWEEN THESE DRAWINGS CONDITION AND EXISTING AFFECTING THE I. TITLE AND ALL "COPYRIGHT" PRIVILEGES TO THESE DRAMINGS AND SPECIFICATIONS IS CLAIMED BY THE ARCHITECT, ERIC MILLER HEREINAFTER REFERRED TO AS "THE ARCHITECT" WITHOUT PREJUDICE. VISUAL CONTACT MITH THESE SUBJECT DRAMINGS AND SPECIFICATIONS SHALL CONSTITUTE FRUMA FACIE EVIDENCE OF THE ACCEPTANCE OF THESE OWNERSHIP RIGHTS AND THE FOLLOWING RELATED PEBBLE WORK OR NATURE OF SPECIFIED MATERIALS AND/OR SCOPE BEACH DATE: 2. THE USE OF THESE DRAWINGS AND SPECIFICATIONS SHALL BE SOLELY RESTRICTED TO THE ORIGINAL SITE FOR WHICH THEY WERE PREPARED AND THE ARCHITECT HEREBY STATES THAT THEY ARE NOT INTENDED FOR NOY SUITABLY ENGINEERED FOR ANY OTHER SITE. REPRODUCTION OF THESE DOCUMENTS IF THEREFORE EXPRESSLY LIMITED TO THIS INTENDED USE. SCALE: BUILDING CODES: BUILDING SHALL COMPLY WITH THE 2016 CALIFORNIA BUILDING, PLUMBING, MECHANICAL, ELECTRICAL, DRAWN THE ARCHITECT DISCLAIMS ALL RESPONSIBILITY IF THESE DRAWINGS AND SPECIFICATIONS ARE USED, IN WHOLE OR IN PART, WITHOUT PRIOR NRITTEN PERMISSION, WHETHER OR NOT MODIFIED BY OTHERS FOR ANOTHER SITE. FIRE AND ENERGY CODES. 14.17 JOB NUMBER: 4. IN THE EVENT OF UNAUTHORIZED USE BY ANY THIRD PARTY OF THESE

PROJECT

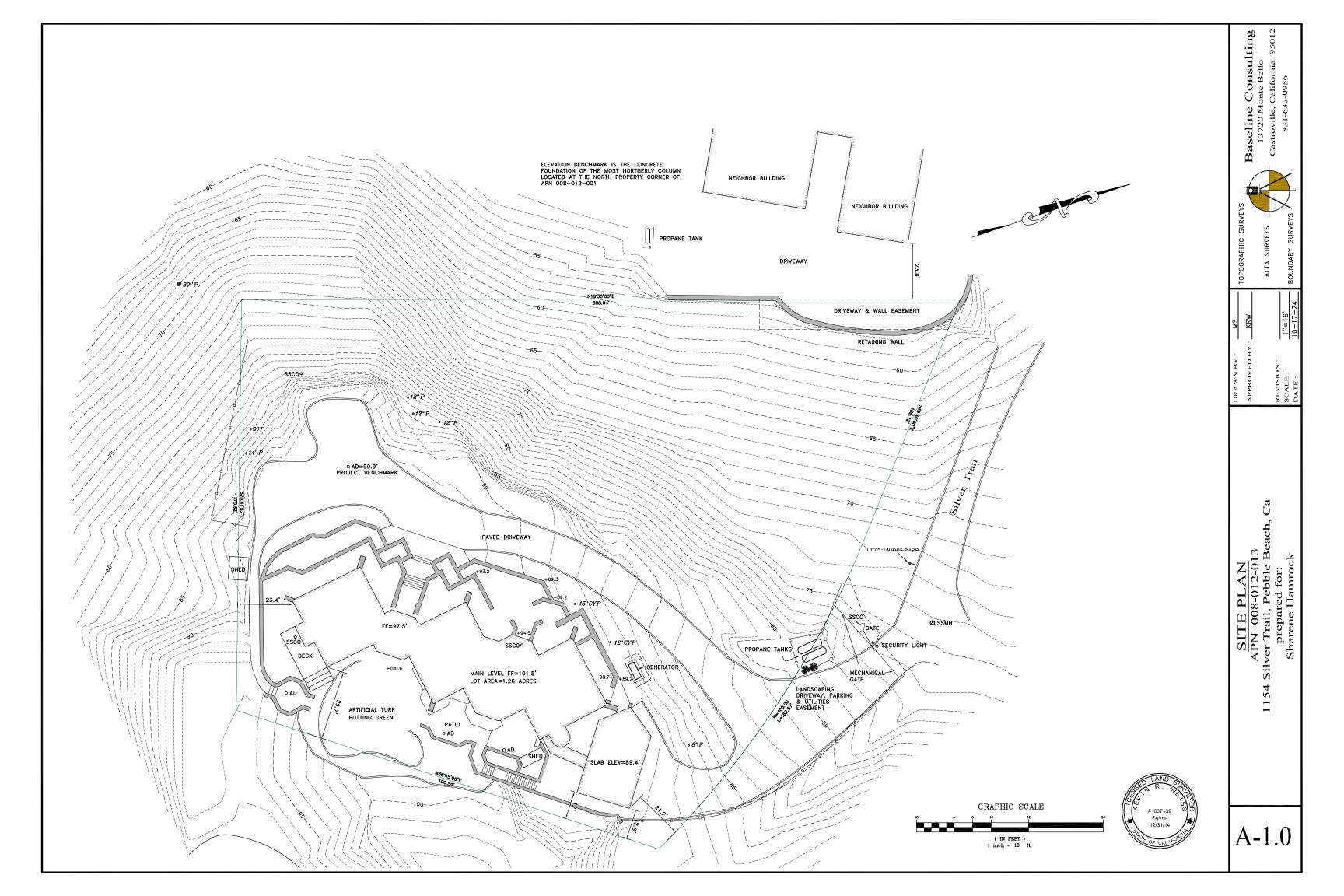
SHEET OF

SITE

TREE REMOVAL

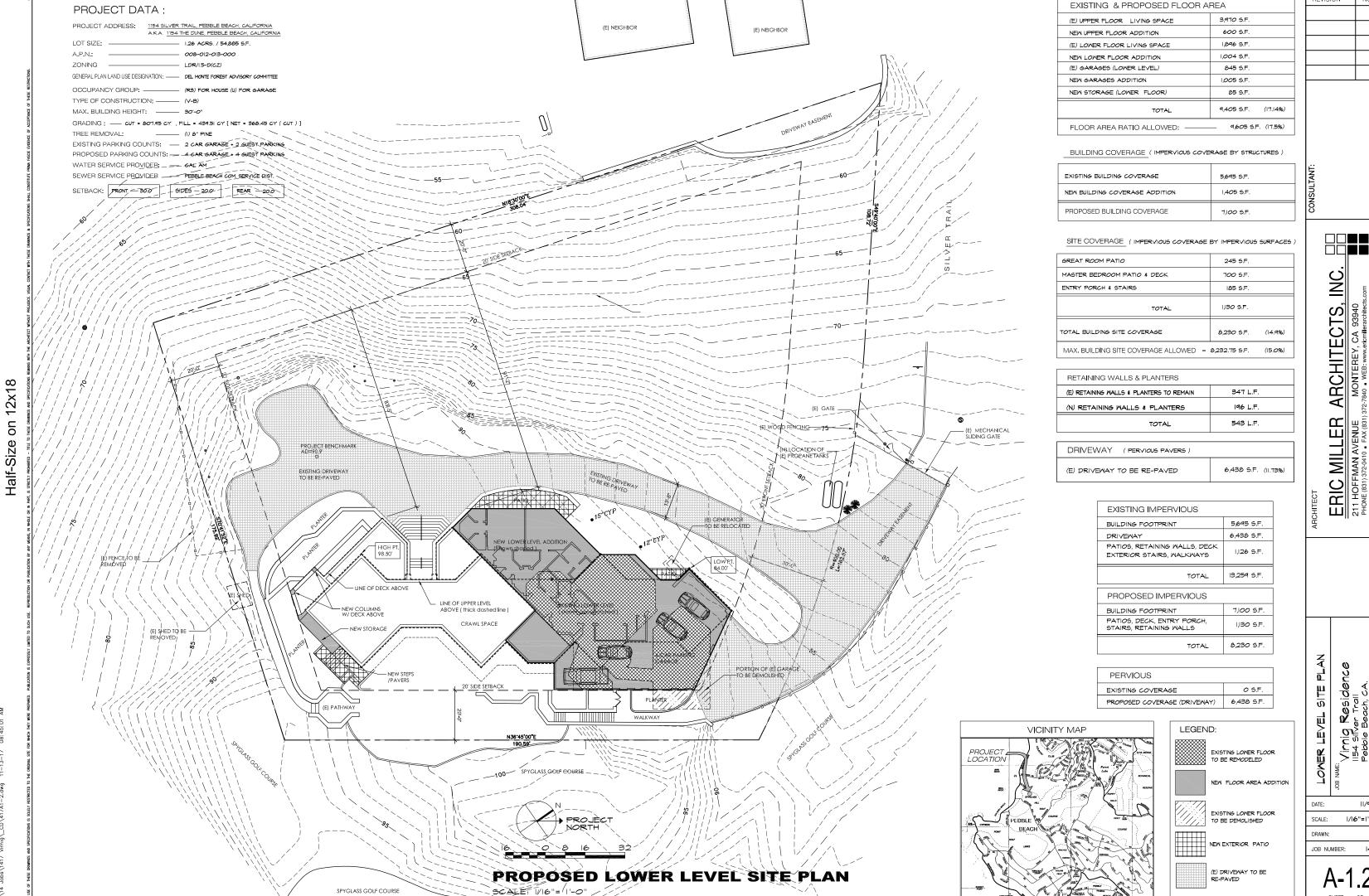
(I) 8" PINE TREE TO BE REMOVED

4. IN THE EYENT OF WASHINGKLED USE OF ANT THINK PART OF THESE DRAWINGS AND SPECIFICATIONS THE CLIENT FOR WHICH THIS WORK MAS ORIGINALLY PREPARED HEREBY AGREES TO HOLD HARMLESS, INDEMNIFY AND DEFEND THE ARCHITECT, ERIC MILLER, HIS STAFF/EMPLOYEES FROM ANY CLAIMS ARISING FROM SUCH UNAUTHORIZED USE.



hS 14.17

A-1.1



SPYGLASS GOLF COURSE

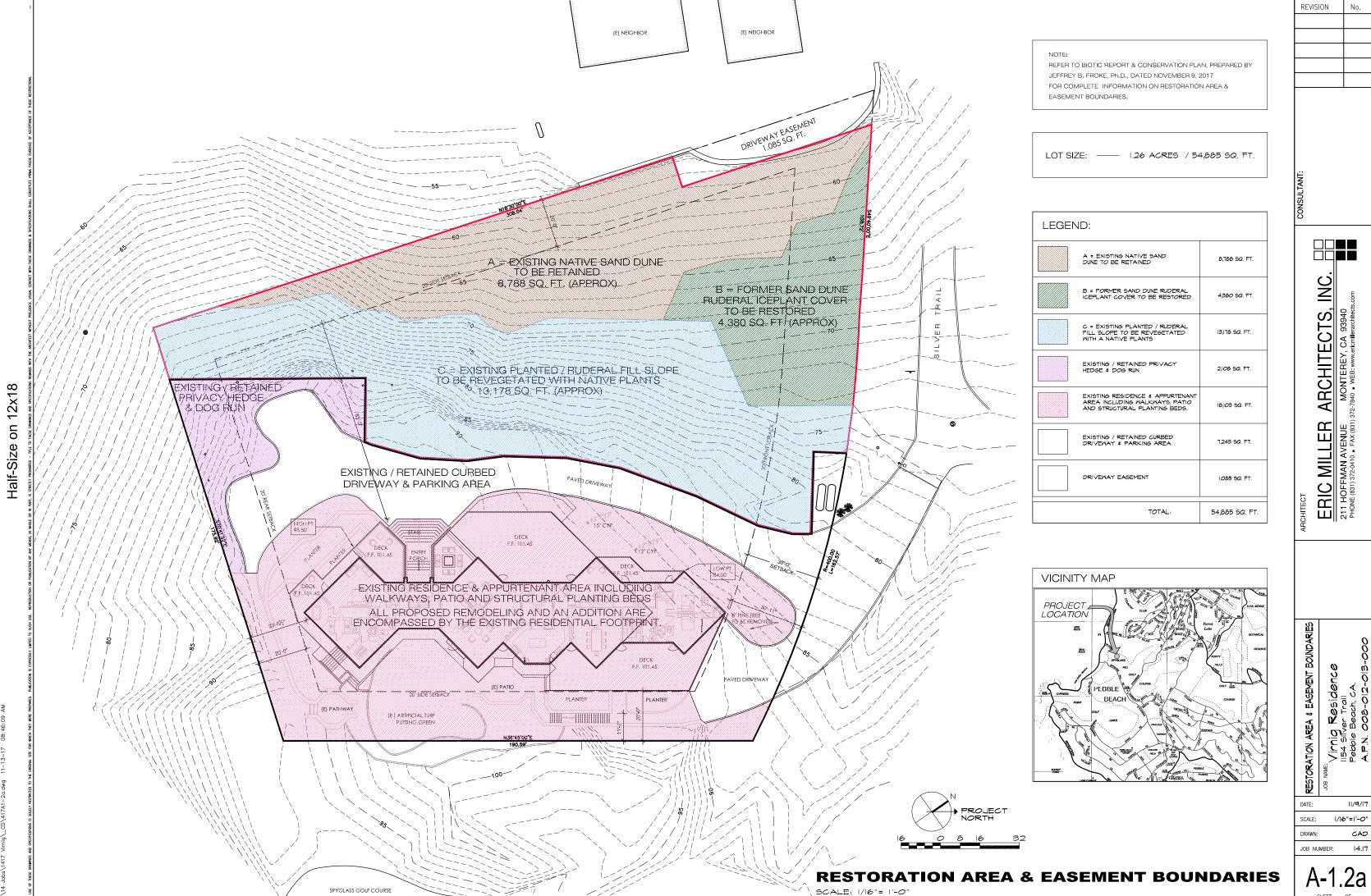
REVISION

Virnig IB4 Silve Pebble II A.P.N. O

1/16"=1'-0"

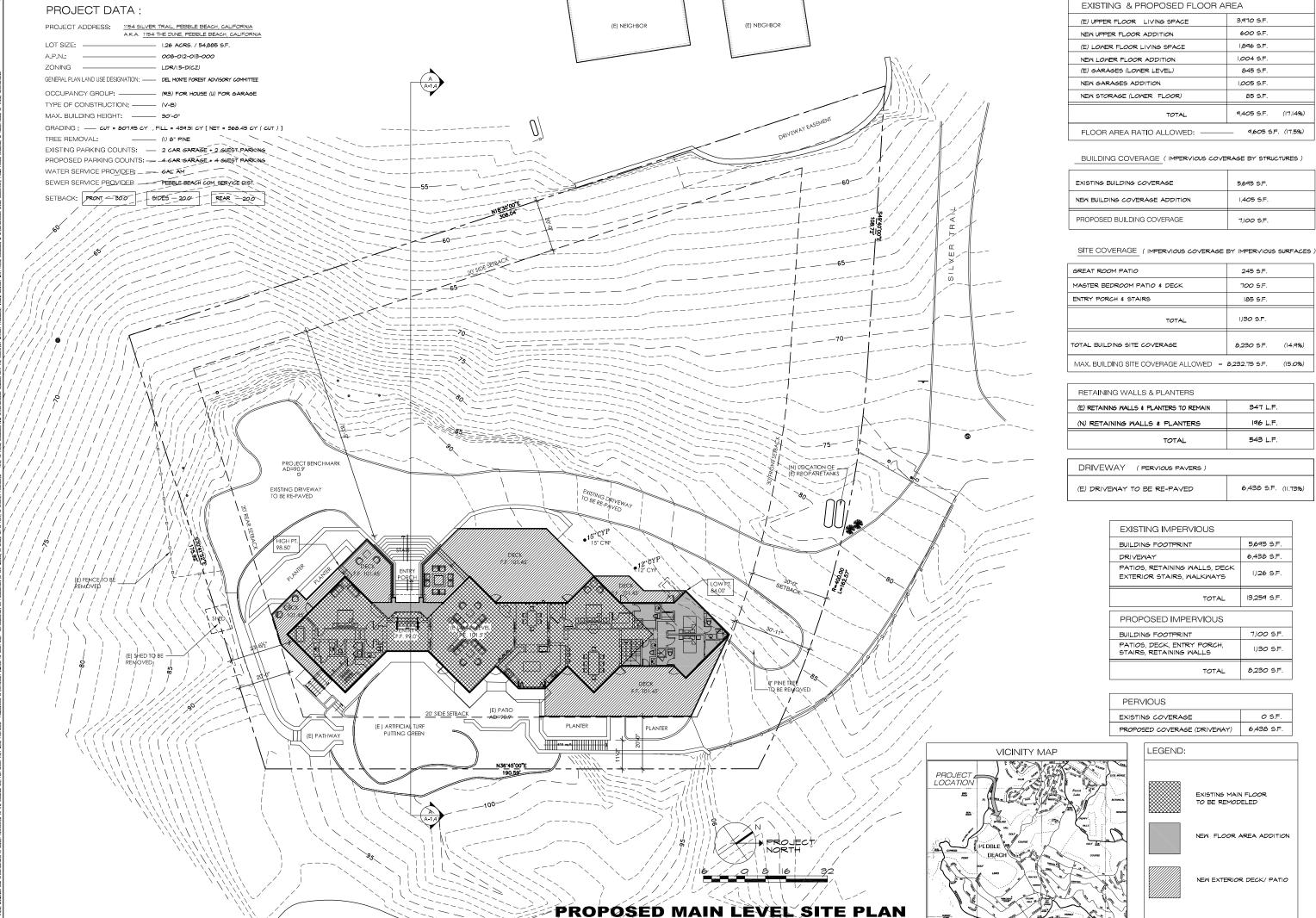
A-1

SHEET



1/16"=1'-0"

SHEET OF



SCALE: 1/16"= 1'-0"

SPYGLASS GOLF COURSE

12x18

on

Half-Size

REVISION

 $\frac{9}{2}$

 \mathbb{N} ARCHITECT

ERIC MILLER
211 HOFFMAN AVENUE
PHONE (831) 372-0410 . FAX (831) 37

Residence Kirnig II54 Silga Pebble B A.P.N. O

<u>п</u> Щ

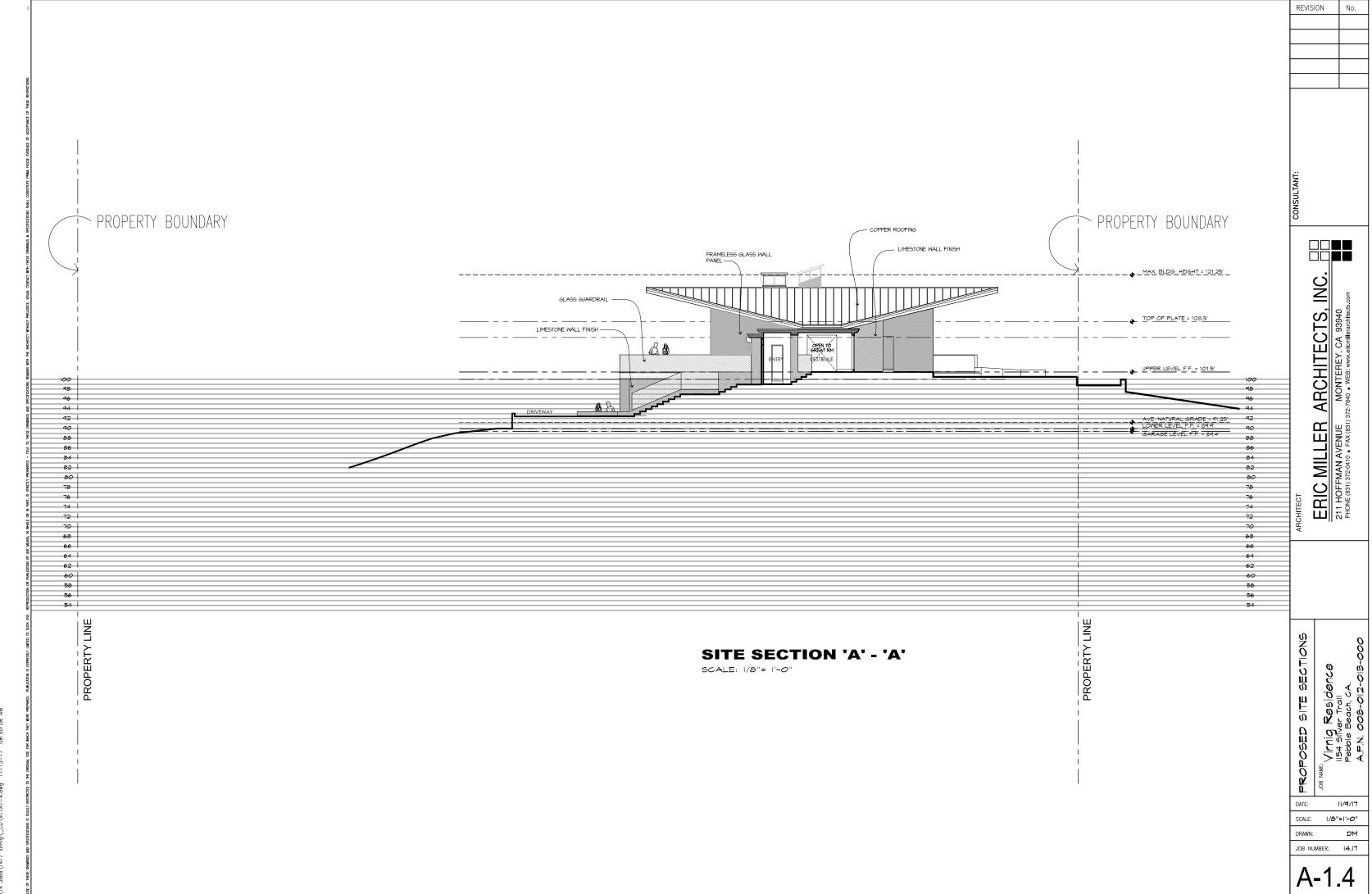
MAIN LEVEL

DATE:

SCALE:

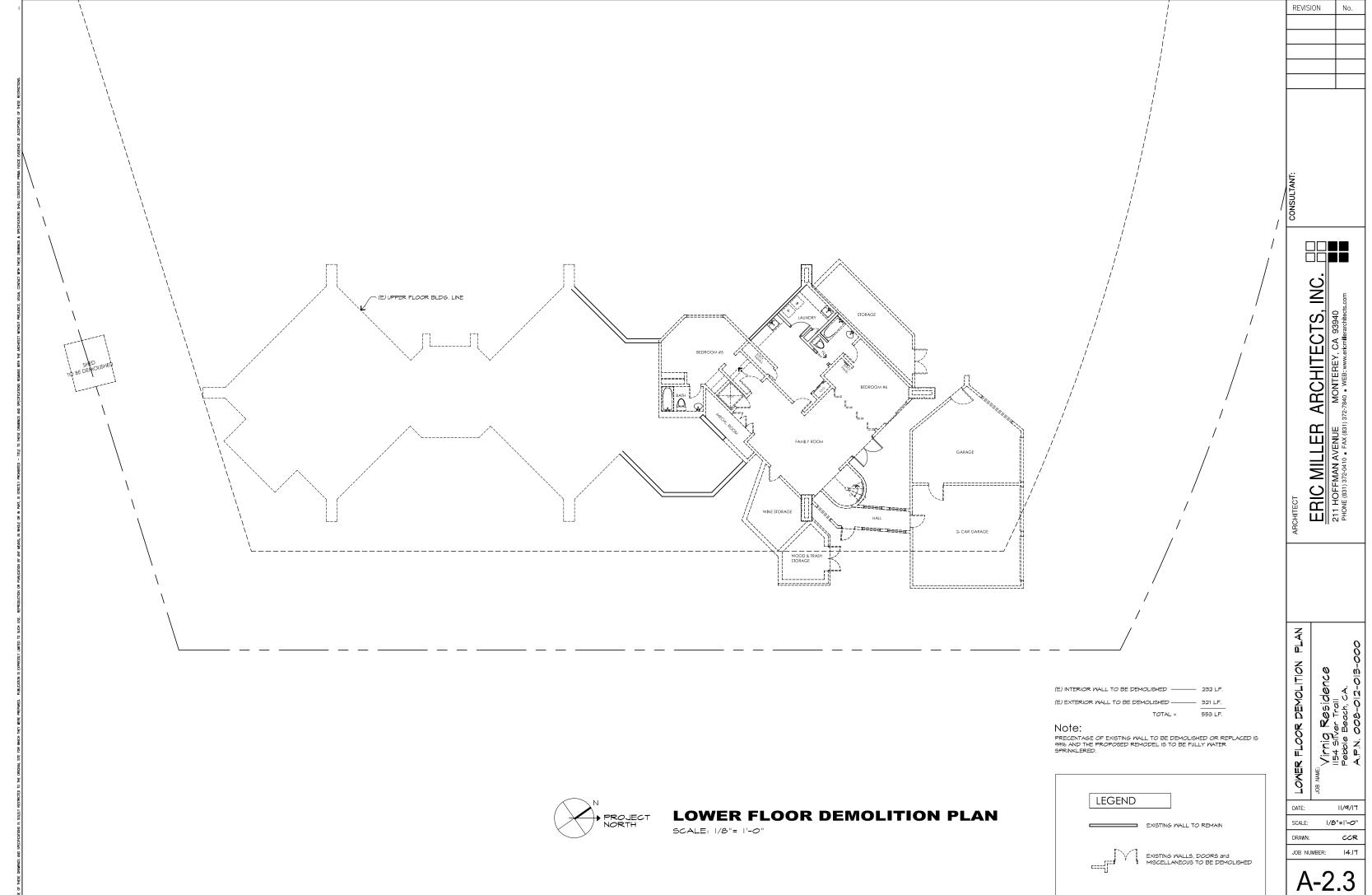
1/16"=1'-0" ML/MD

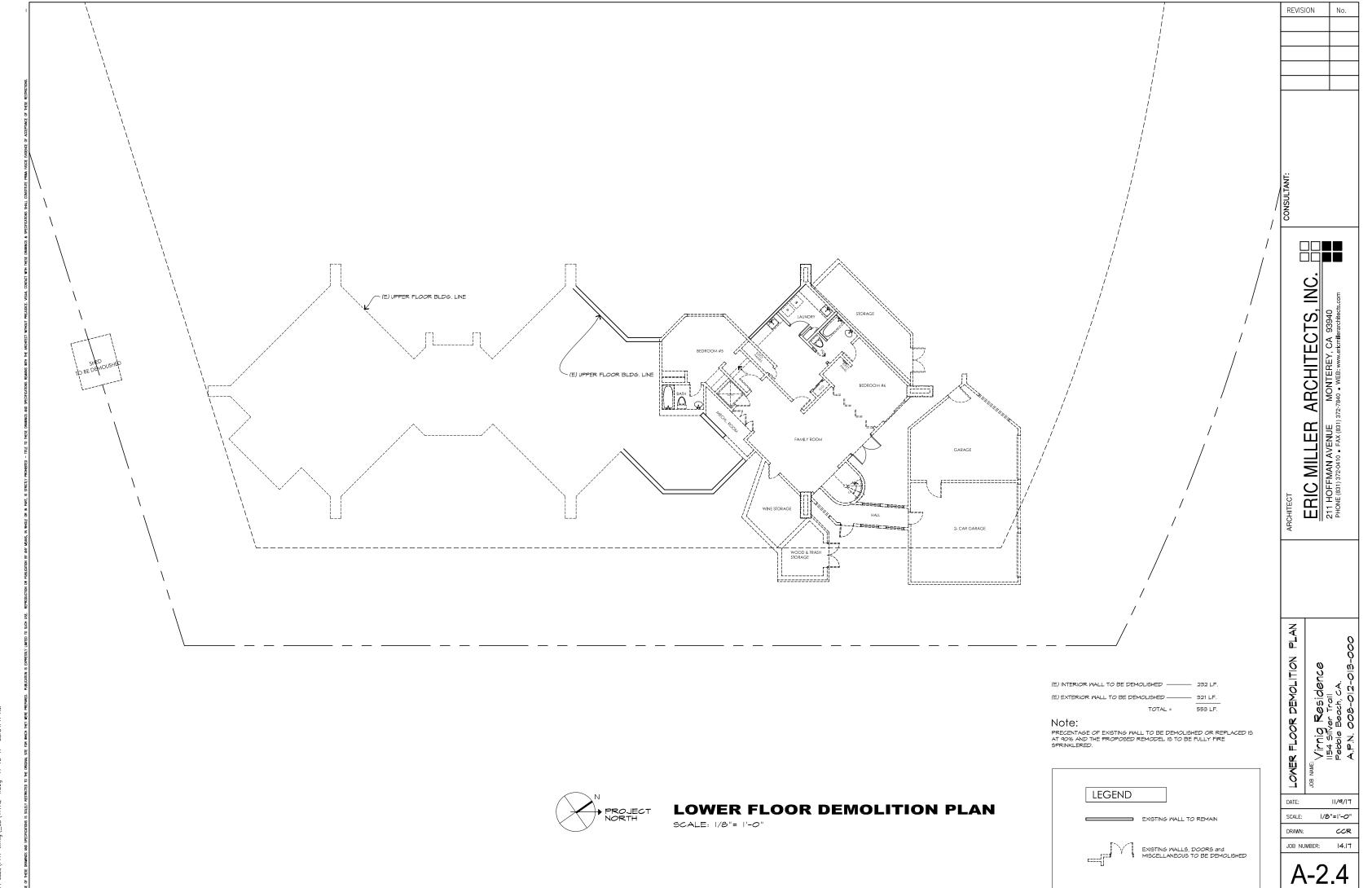
DRAWN: JOB NUMBER:



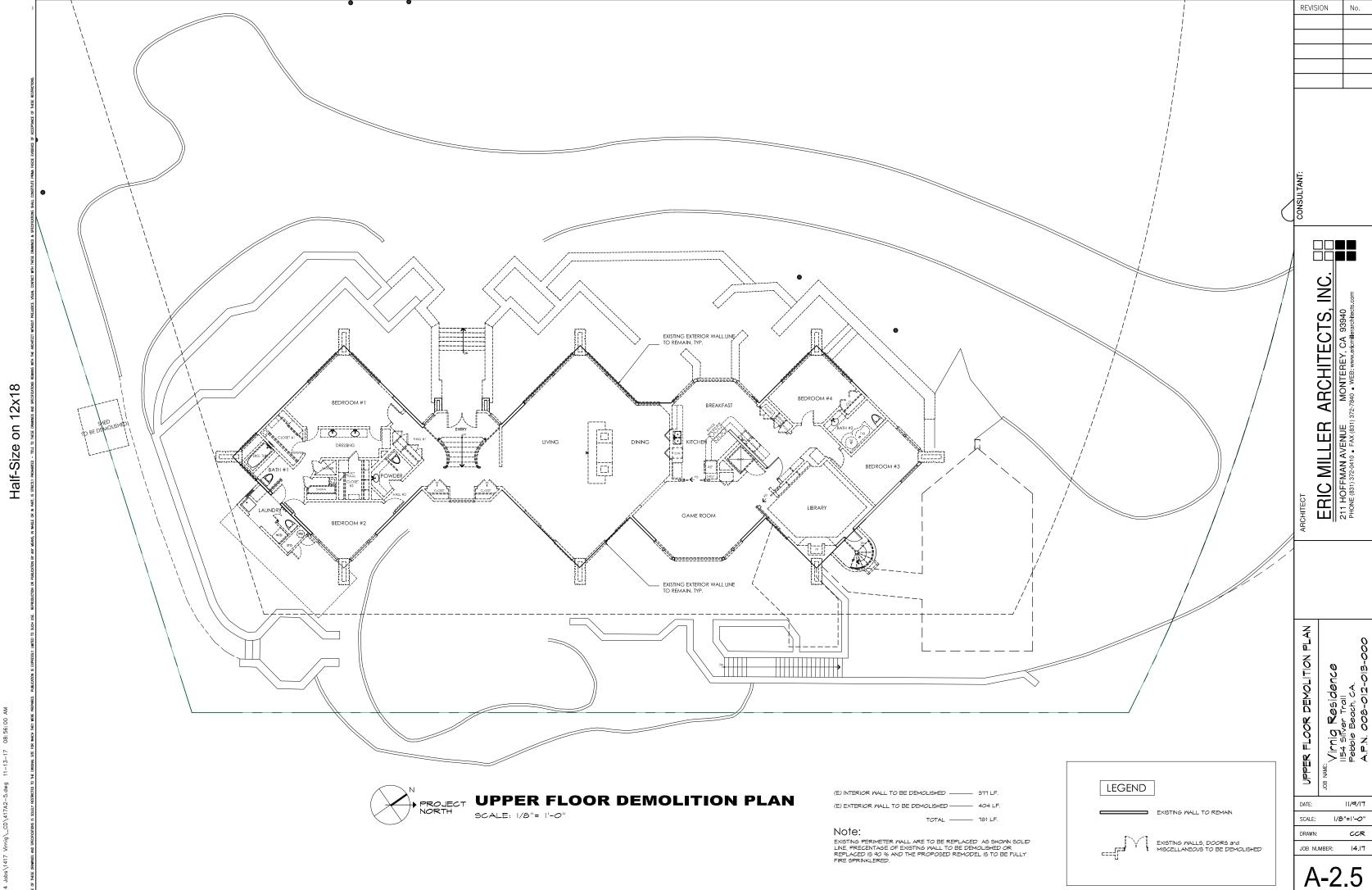
J: \14 Jobs\1417 Virnig_CD\417A1-4.dwg 11-13-17 08:50:08

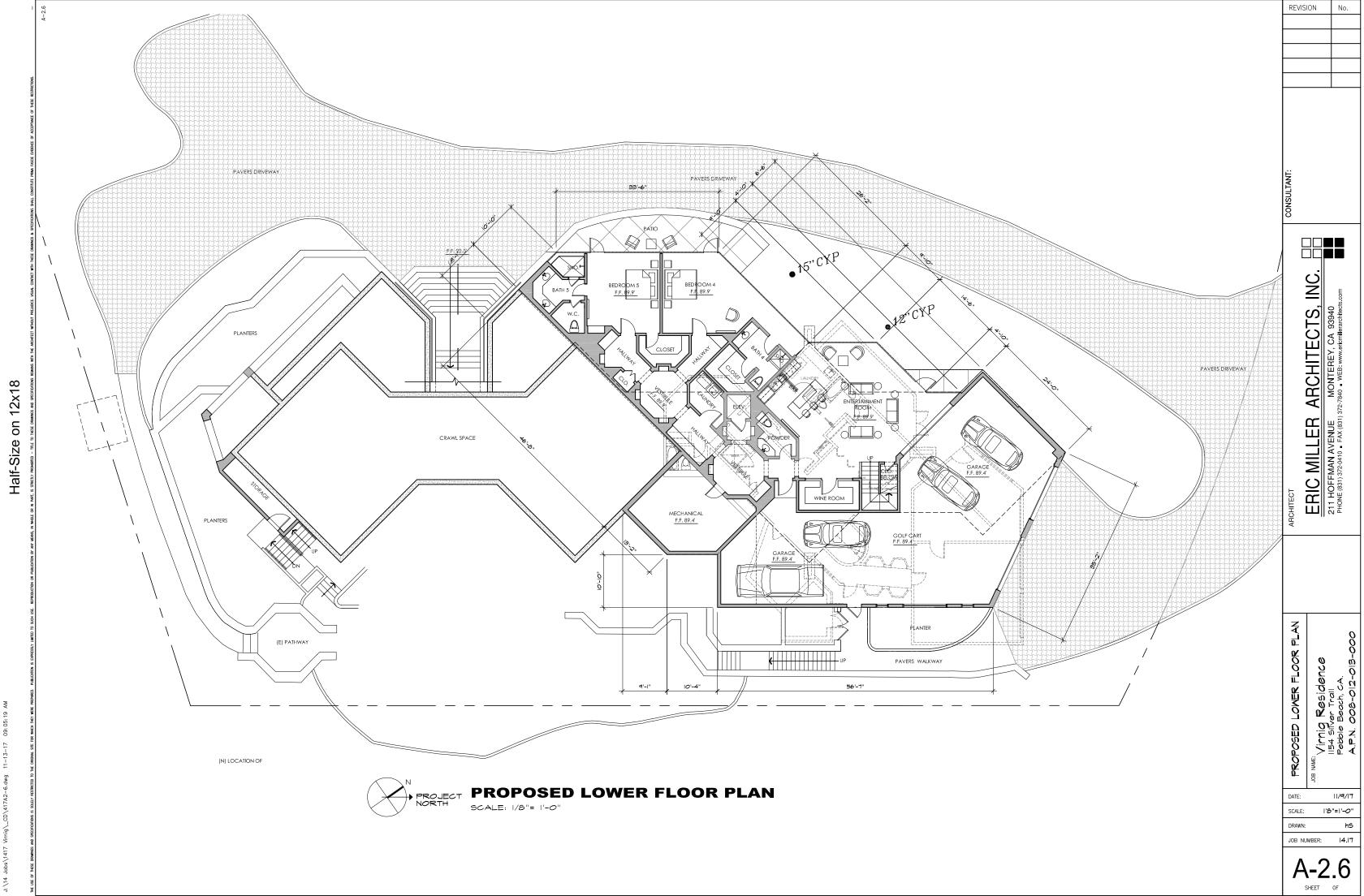
REVISION

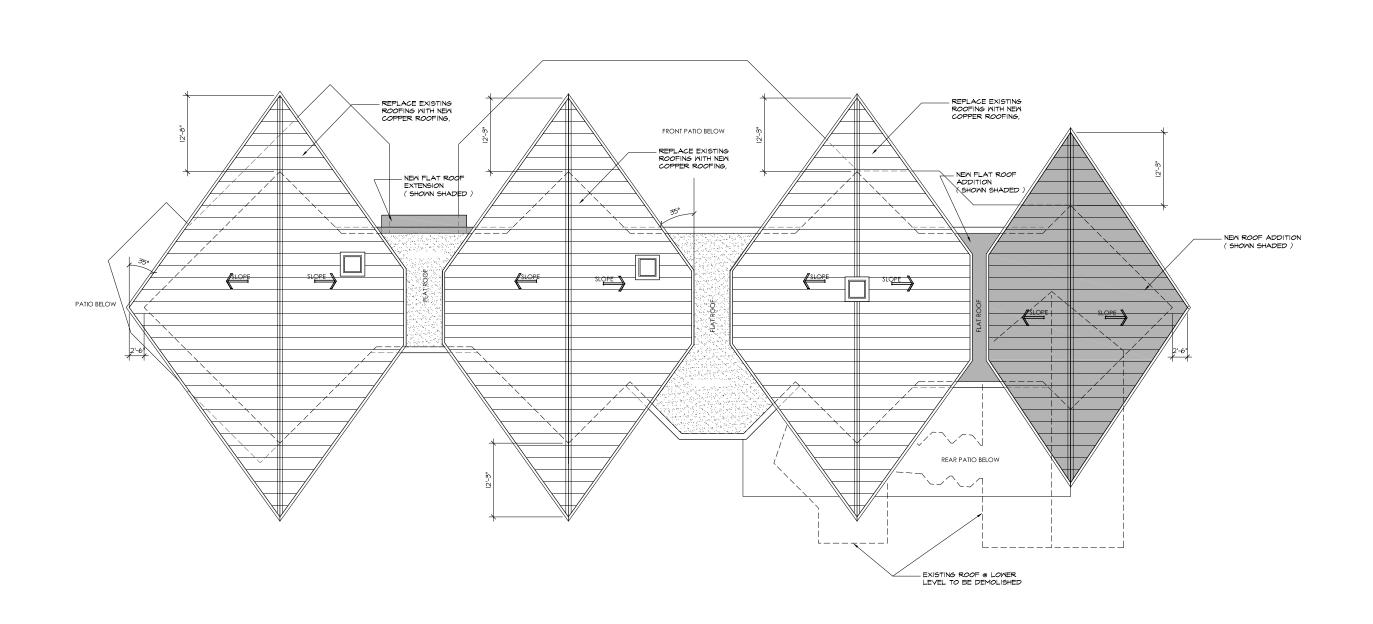




.\\14 .lobs\\1417 \Virnia\\ C\\\417A9-4 dwo \\11-13-17 \\08:54:41







PROPOSED ROOF PLAN

SCALE: 1/8"= 1'-0"

REVISION No.

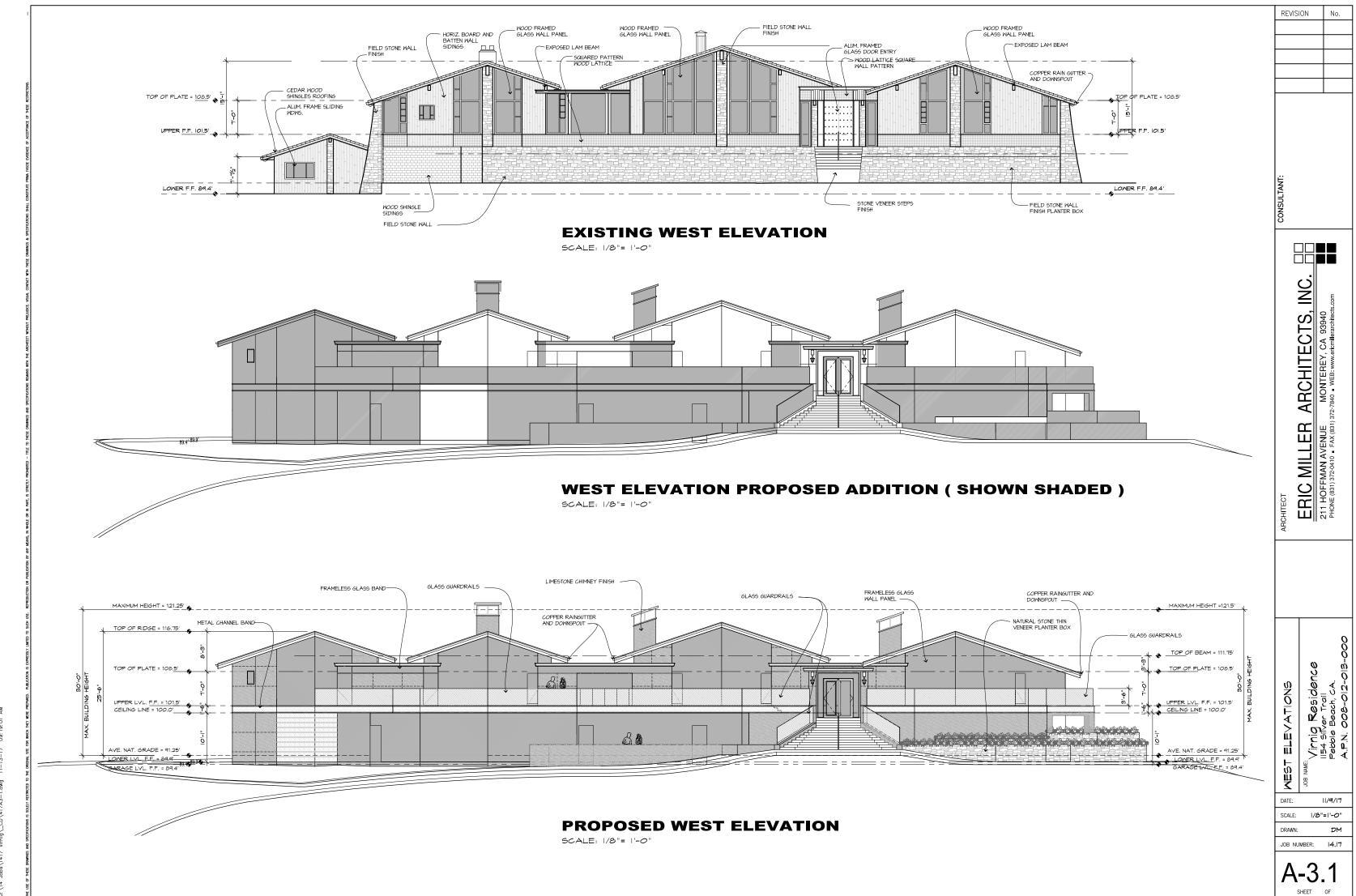
ERIC MILLER ARCHITECTS, INC. 211 HOFFMAN AVENUE MONTEREY, CA 93940 PHONE (831) 372-7840 - WEB: www.erfcmillerarchitects.com

Figure Residence 1154 silver Trail Pebble Beach, CA. A.P.N. 008-012-013-000

PROPOSED ROOF PLAN

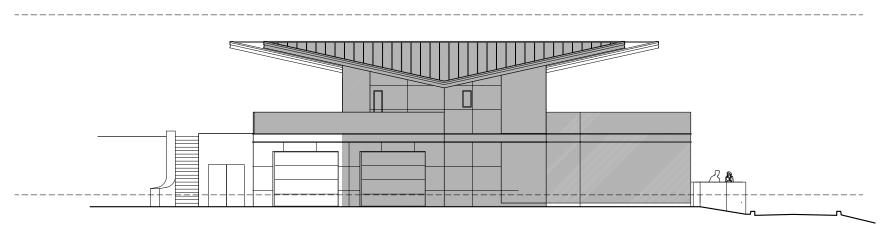
DATE: 11/9/17 SCALE: 1/8"=1'-0" DRAWN: JOB NUMBER: 14.17

A-2.8



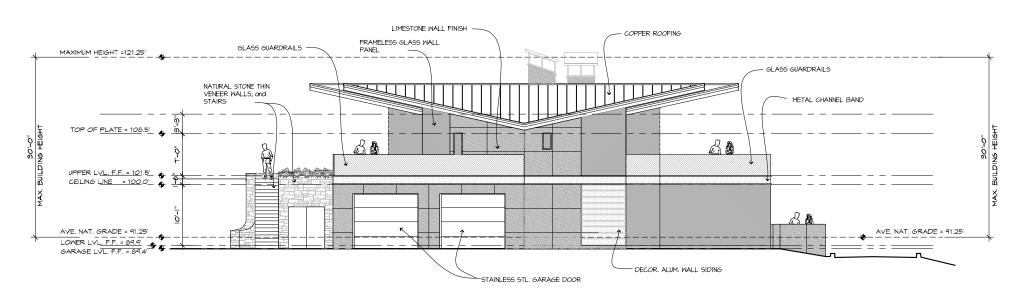
EXISTING NORTH ELEVATION

SCALE: 1/8"= 1'-0"



NORTH ELEVATION PROPOSED ADDITION (SHOWN SHADED)

SCALE: 1/8"= 1'-0"



PROPOSED NORTH ELEVATION

SCALE: 1/8"= 1'-0"

ARCHITECTS, INC. CONSULTANT:

MONTEREY, CA 93940

MONTEREY, CA 93940

MONTEREY, CA 93940

MONTEREY (A 93940)

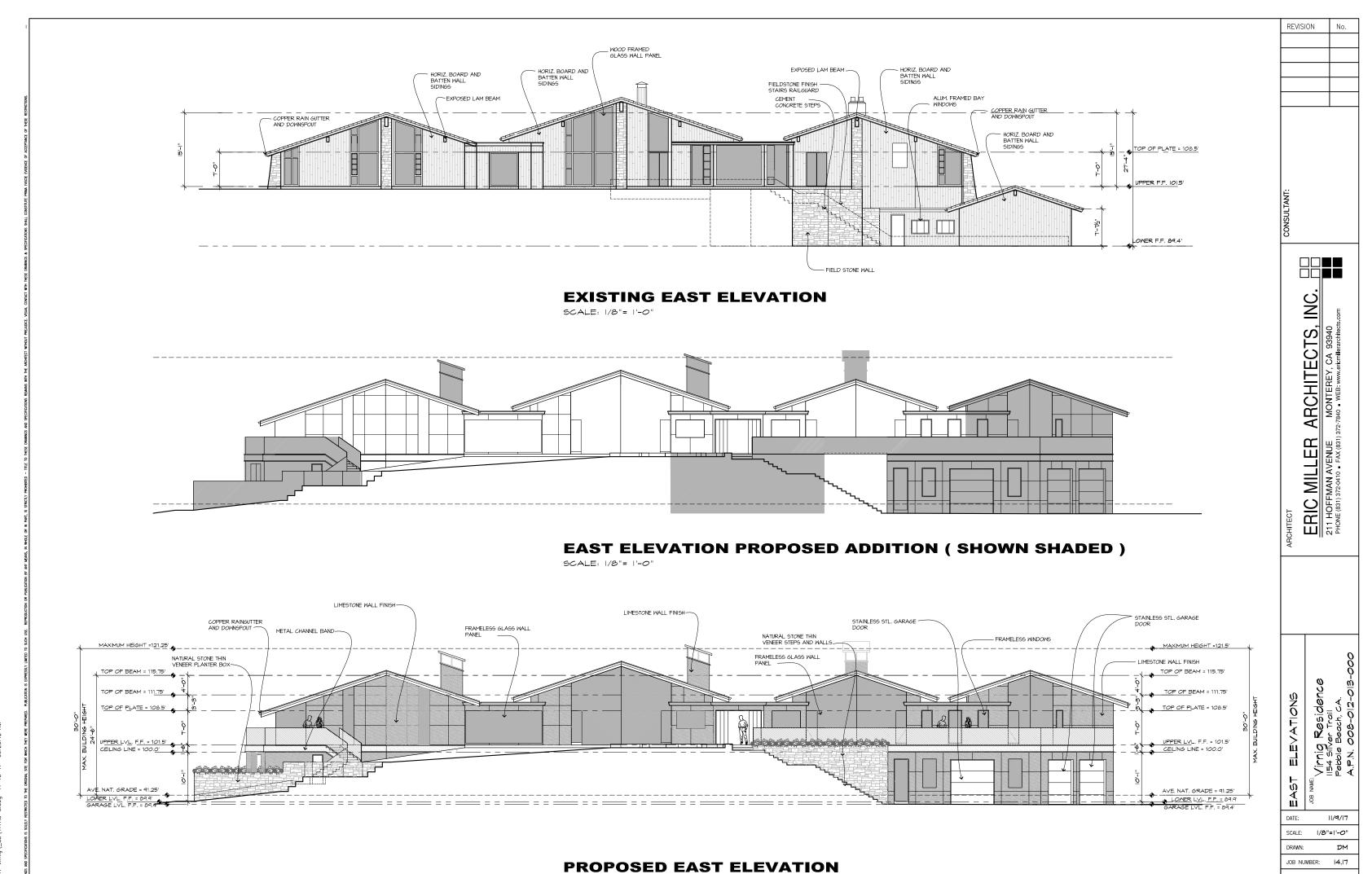
MONTEREY (A 9394

ERIC MILLER ARCHITE(
211 HOFFMAN AVENUE MONTEREY, CA
PHONE (831) 372-0410
FRONE (831) 372-0410

NORTH ELEYATIONS

JOB NAME:
Virnig Residence
1154 Silver Trail
Pebble Beach, CA.
A.P.N. 008-012-013-000

A-3.2



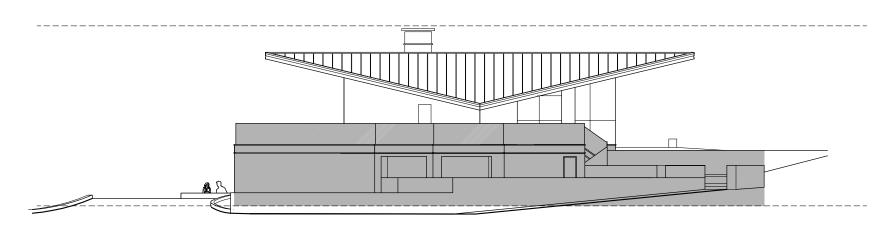
SCALE: 1/8"= 1'-0"

A-3.3

0.1.14 .lobs\1417 Virnio\ CD\41743—3 dwo 11—13—17

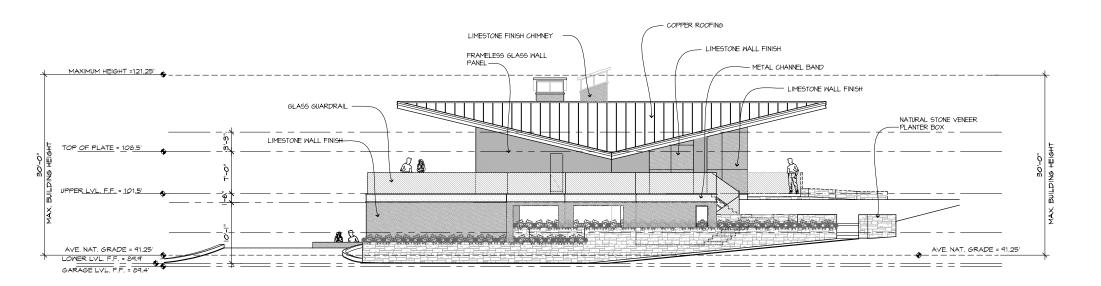
EXISTING SOUTH ELEVATION

SCALE: 1/8"= 1'-0"



SOUTH ELEVATION PROPOSED ADDITION (SHOWN SHADED)

SCALE: 1/8"= 1'-0"



PROPOSED SOUTH ELEVATION

SCALE: |/8"= |'-0"

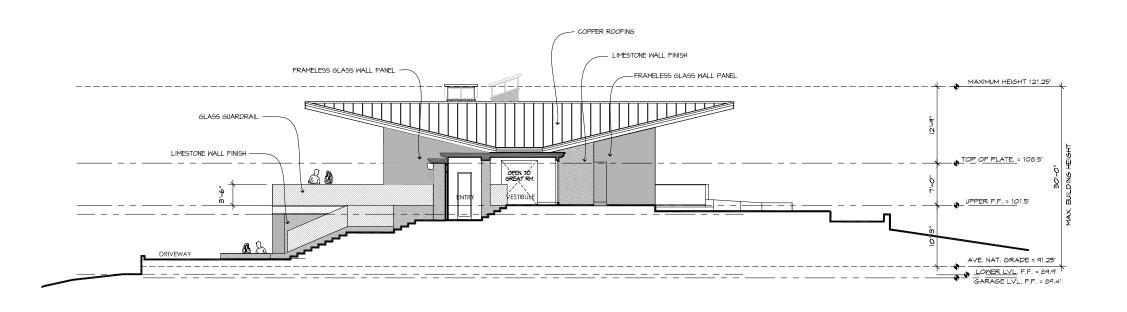
REVISION ARCHITECTS, INC ERIC MILLER A 211 HOFFMAN AVENUE PHONE (831) 372-0410 • FAX (831) 372

SOUTH ELEYATIONS

JOB NAME:
Virnig Residence
1154 Silver Trail
Pebble Beach, CA.
A.P.N. 008-012-013-000

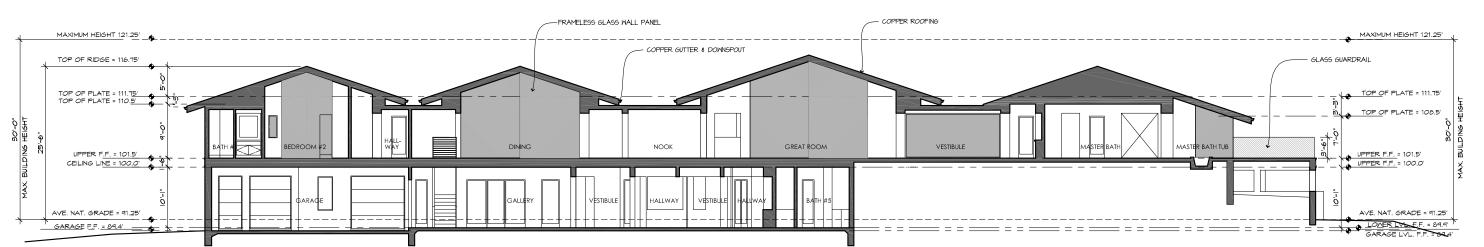
Δ_3 /

SHEET OF



BUILDING SECTION 'A' - 'A'

SCALE: 1/8"= 1'-0"



BUILDING SECTION 'B' - 'B'

SCALE: 1/8"= 1'-0"



JOB NUMBER: 14.17

REVISION

