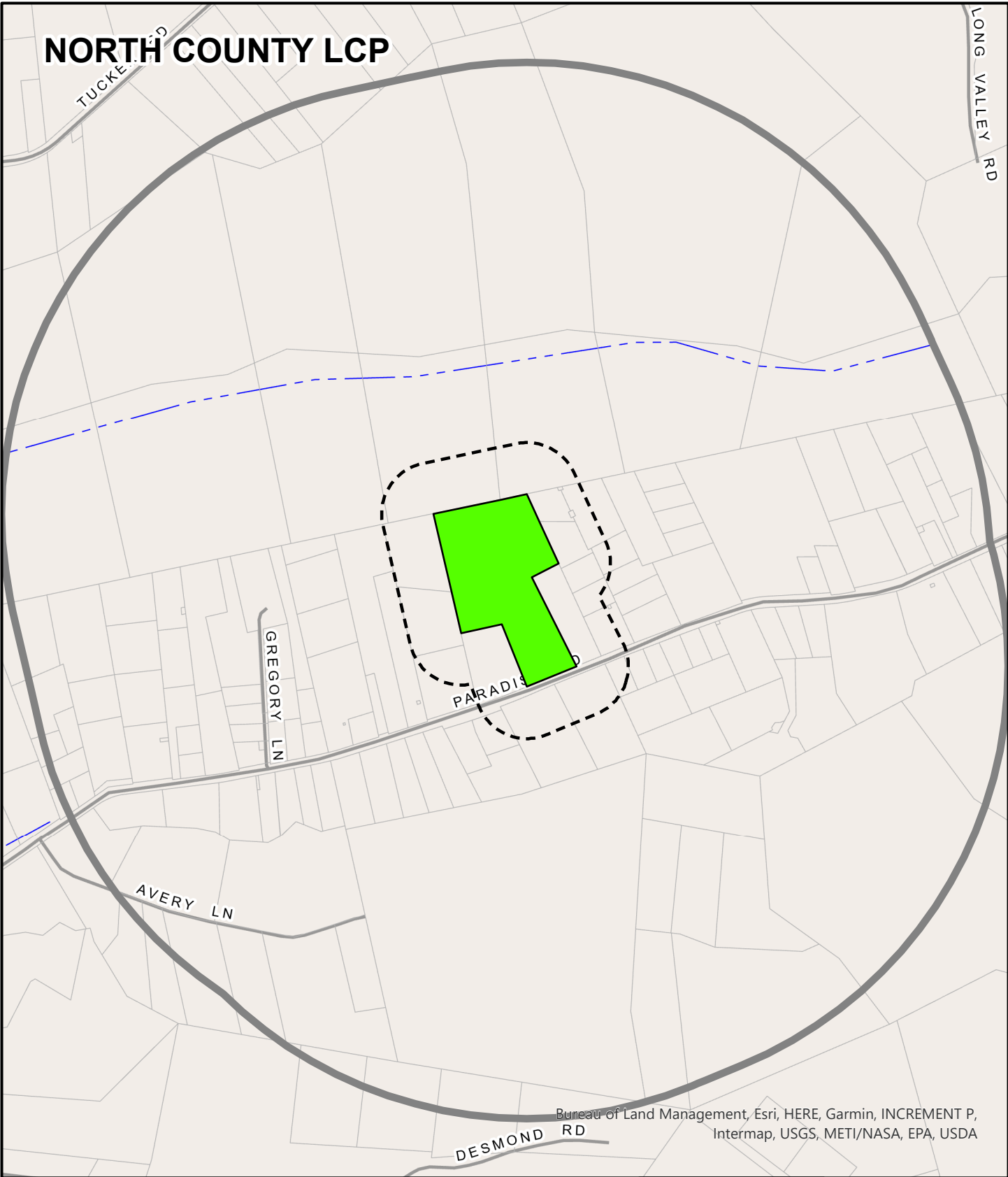


# Exhibit B

This page intentionally left blank.

# NORTH COUNTY LCP



Bureau of Land Management, Esri, HERE, Garmin, INCREMENT P, Intermap, USGS, METI/NASA, EPA, USDA


**APPLICANT:** SCUDDER PETER H & KAREN A TRS

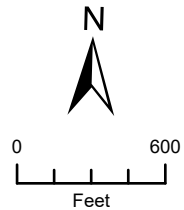
**APN:** 129091082000

**FILE #** PLN240367

 Project Site

 300 FT Buffer

 2500 FT Buffer



This page intentionally left blank